

Lam Environmental Services Limited

Service Contract No: EDO/01/2017 Environmental Team for Development of Anderson Road Quarry Site Road Improvement Works Monthly EM&A Report (August 2022)

SERVICE CONTRACT NO: EDO/01/2017

ENVIRONMENTAL TEAM FOR DEVELOPMENT OF ANDERSON ROAD QUARRY SITE -ROAD IMPROVEMENT WORKS

UNDER ENVIRONMENTAL PERMIT NO. EP-513/2016

MONTHLY ENVIRONMENTAL MONITORING & AUDIT REPORT

AUGUST 2022

CLIENTS:

Civil Engineering and Development Department

PREPARED BY:

Lam Environmental Services Limited

19/F Remex Centre, 42 Wong Chuk Hang Road, Hong Kong

Telephone: (852) 2882-3939 Facsimile: (852) 2882-3331 E-mail: <u>info@lamenviro.com</u> Website: <u>http://www.lamenviro.com</u>

CERTIFIED BY:

Victor Wong Environmental Team Leader

DATE:

15 September 2022



| Civil Engineering and Development Department | Your reference: | |
|---------------------------------------------------|-----------------|-----------------------------------------------------------------------------------------------------------------------------------------------------------------------------------------------------------------------------------------------------------------------------------------------------------------------------------------------------------------------------------------------------------------------------------------------------------------------------------------------------------------------------------------------------------------------------------------------------------------------------------------------------------------------------------------------------------------------------------------------------------------------------------------------------------------------------------------------------------------------------------------------------------------------------------------------------------------------------------------------------------------------------------------------------------------------------------------------------------------------------------------------------------------------------------------------------------------------------------------------------------------------------------------------------------------------------------------------------------------------------------------------------------------------------------------------------------------------------------------------------------------------------------------------------------------------------------------------------------------------------------------------------------------------------------------------------------------------------------------------------------------------------------------------------------------------------------------------------------------------------------|
| East Development Office | | |
| 8/F, South Tower, West Kowloon Government Offices | Our reference: | HKCEDD12/50/108237 |
| 11 Hoi Ting Road | | |
| Yau Ma Tei | Date: | 15 September 2022 |
| Kowloon | | The second |

Attention: Mr Lam Sai Wing, Sam

BY POST

Dear Sirs

Agreement No. EDO/04/2017 Independent Environmental Checker (IEC) for Development of Anderson Road Quarry Site – Road Improvement Works <u>Monthly Environmental Monitoring & Audit Report (August 2022)</u>

We refer to emails dated 13 and 14 September 2022 from Environmental Team, Lam Environmental Services Limited attaching a Monthly Environmental Monitoring and Audit Report (August 2022) for the captioned project.

We have no further comment and hereby verify the abovementioned report in accordance with Clause 3.4 of the Environmental Permit no. EP-513/2016.

Should you have any queries, please do not hesitate to contact the undersigned or our Mr Frankie Yuen on 2618 2831.

Yours faithfully ANEWR CONSULTING LIMITED

James Choi Independent Environmental Checker

CPSJ/LCCR/YCFF/lsmt

 cc CEDD – Mr Ryan Chi (email: rcychi@cedd.gov.hk) AECOM – Mr Brad C W Chan (email: c3-srec4@arqaecom.com) AECOM – Mr Ken Wong (email: c1-re1@arqaecom.com) Lam Environmental Services Limited – Mr Raymond Dai (email: raymonddai@lamenviro.com) Lam Environmental Services Limited – Mr Victor Wong (email: victorwong@lamenviro.com)







TABLE OF CONTENTS

| 1 | INTI | RODUCTION | 6 |
|----|---------------------------------|-----------------------------------------------------------------------------------------------------------------------------------------------------------------------------------------------|----------------|
| | 1.1 1.2 | Scope of the Report Structure of the Report | |
| 2 | PRO | JECT BACKGROUND | 8 |
| | 2.1 2.2 2.3 2.4 | Background Scope of the Project and Site Description Project Organization and Contact Personnel Construction Activities | 8 |
| 3 | STA | TUS OF REGULATORY COMPLIANCE | .11 |
| | 3.1 3.2 | Status of Environmental Licensing and Permitting under the Project Status of Submission under the EP-513/2016 | |
| 4 | MONITO | ORING REQUIREMENTS | .13 |
| | 4.1 4.2 4.3 | Noise Monitoring Air Monitoring Water Quality Monitoring | .15 |
| 5. | MONIT | ORING RESULTS | .22 |
| | 5.1 5.2 5.3 5.4 | Noise Monitoring Results Air Monitoring Results Water Quality Monitoring Results Waste Management | .22 |
| 6. | COMPL | IANCE AUDIT | .24 |
| | 6.1 6.2 6.3 6.4 6.5 | Noise Monitoring Air Quality Monitoring Water Quality Monitoring Review of the Reasons for and the Implications of Non-compliance . Summary of follow-up action on non-compliance | 24 24 24 |
| 7. | ENVIRC | DNMENTAL SITE AUDIT | .25 |
| 8. | COMPL | AINTS, NOTIFICATION OF SUMMONS AND PROSECUTION | .26 |
| 9. | CONCL | USION | .28 |



LIST OF TABLES

- Table 2.1 Schedule 2 Designated Projects under this Project
- Table 2.2 Contact Details of Key Personnel
- Table 3.1 Summary of the current status on licences and/or permits on environmental protection pertinent to the Project
- Table 3.2 Summary of submission status under EP-513/2016
- Table 4.1 Noise Monitoring Station
- Table 4.2 Noise Monitoring Equipment
- Action and Limit Level for Noise Monitoring Table 4.3
- Table 4.4 Air Monitoring Station
- Table 4.5 Air Quality Monitoring Equipment
- Table 4.6 Action and Limit Level for Air Quality Monitoring
- Table 4.7 Marine Water Quality Stations for Water Quality Monitoring
- Table 4.8 Water Quality Monitoring Equipment
- Action and Limit Level for Water Quality Monitoring Table 4.9
- Table 5.1 Summary of Quantities of Inert C&D Materials
- Table 5.2 Summary of Quantities of C&D Wastes
- Table 8.1 Cumulative Statistics on Complaints
- Table 8.2 **Cumulative Statistics on Successful Prosecutions**
- Table 9.1 Construction Activities and Recommended Mitigation Measures in Coming Reporting 2 Months

LIST OF FIGURES

Figure 2.1 **Project Layout**

- Figure 2.2 **Project Organization Chart**
- Figure 4.1 Locations of Noise Monitoring Station (for Road Improvement Work 1 & 2)
- Locations of Noise Monitoring Station (for Road Improvement Work 3) Figure 4.2
- Locations of Air Quality Monitoring Station (for Road Improvement Work 1 & 2) Figure 4.3
- Locations of Air Quality Monitoring Station (for Road Improvement Work 3) Figure 4.4
- Locations of Water Quality Monitoring Station (for Road Improvement Work 1 & 2) Figure 4.5
- Locations of Water Quality Monitoring Station (for Road Improvement Work 3) Figure 4.6

LIST OF APPENDICES

- Appendix 3.1 Environmental Mitigation Implementation Schedule
- Appendix 4.1 Action and Limit Level
- Appendix 4.2 Copies of Calibration Certificates
- Appendix 4.3 Wind data extracted from HKO Automatic Weather Station
- Appendix 5.1 Monitoring Schedule for Reporting Month
- Appendix 5.2
 Noise Monitoring Results and Graphical Presentations

 Appendix 5.3
 Air Quality Monitoring Results and Graphical Presentations
- Appendix 5.4
 Water Quality Monitoring Results and Graphical Presentations

 Appendix 5.5
 Monthly Summary Waste Flow Table
- Appendix 6.1 Event and Action Plans
- Appendix 6.2 Summary for Notification of Exceedance
- Appendix 8.1 Complaint Log
- Appendix 9.1 Construction Programme of Individual Contracts



EXECUTIVE SUMMARY

- i. This is the Environmental Monitoring and Audit (EM&A) Monthly Report August 2022 of Development of Anderson Road Quarry Site – Road Improvement Works under Environmental Permit no. EP-513/2016 (Hereafter as "the Project"). The construction works of the Project was commenced on 2 November 2018 and the tentative completion date is end of 2023. This is the 46th EM&A report presenting the environmental monitoring findings and information recorded during the period of 1 to 31 August 2022. The cut-off date of reporting is the end of each reporting month.
- ii. In the reporting month, the principal work activities conducted are as follow:

Works in Road Improvement Works 1 (RIW1)

- Construct RC works & backfilling at RWC2 Type 2 are in-progress.
- Construct socketed H pile at RWC2 Type 3 for piling construction is in-progress.
- Preparation works of drainage diversion at RWC2 Type 4 is in-progress.
- Watermain diversion at RWC2 Type 4 is in-progress.
- Backfilling works at Type 6 to 8 is in-progress.
- Mini-pile works at FE1-PC1b is in-progress
- Trial pits excavation at CT5 are in-progress.
- Drainage works at KS27 (West Side) also is in-progress; Install sheet pile & ELS works at KS27 (East Side) near Lee Hang House at Shun Lee Estate.

Works in Road Improvement Works 2 (RIW2)

- Construct RC works at RWC3b; Rock excavation & ELS works at RWC3b are in-progress.
- Construct mini-pile works at SE2 (hill side toward Sai Keung direction) is in-progress; Excavate for expose utilities and utilities protection / diversion are in-progress.

Works in Road Improvement Works 3 (RIW3)

- Excavate trial pits at Sau Mui Ping Road / Lin Tak Road for watermain alignment confirmation in-progress.
- ELS works and watermain connection works at Sau Mun Ping Road / Hiu Kwong Street Sitting-out Area for watermain connection is in-progress.
- Backfilling works at RWD1 Bay 1 10.
- ELS works for Noise Barrier SE1, VB1 pending on watermain connection point issue.
- RC Works for Noise Barrier SE1 is in-progress.
- Rock excavate at Slope D1 lower portion is in-progress.
- Rock excavate at Slope D2 is in-progress.
- Rock excavation using drill & split method, drainage works and road works at Slope D3 / Lin Tak Road are in-progress.
- Preparation works for excavate at Slope D4 is in-progress.
- ELS works at Bridge F1-4 is in-progress.



Air Quality Monitoring

- iii. 1-hour Total Suspended Particulates (TSP) monitoring was conducted at eight monitoring stations.
 The sampling frequency is 3 times in every 6 days in the reporting month.
- iv. No project related action or limit level exceedance was recorded in this reporting period.

Noise Monitoring

- v. Noise monitoring was conducted at five noise monitoring stations once per week in the reporting month.
- vi. Additional noise monitoring for NMC05 was conducted on 3, 11, 19 and 26 August 2022.
- vii. No project related action or limit level exceedance was recorded in this reporting period.

Water Quality Monitoring

- viii. Water quality monitoring was conducted at four monitoring stations three days per week in the reporting month.
- ix. No water samples can be collected at Station AC1 during this reporting period as the station was dried out during the monitoring scheduled in the reporting month.
- x. Water samplings on 10 and 24 August 2022 were suspended due to the typhoon warnings.
- xi. 3 limit and 2 action level exceedances for suspended solid were recorded in August 2022.

Site Inspections and Audit

- xii. The Environmental Team (ET) conducted weekly site inspections during August 2022. No non-compliance was found during the site inspection while reminders and observations on environmental measures were recommended and recorded. Details can be referred to Section 7.
- xiii. The Environmental Team (ET) conducted biweekly landscape site inspections August 2022. No non-compliance was found during the site inspection while reminders and observation on environmental measures were recommended and recorded. Details can be referred to Section 7.
- xiv. The Environmental Team (ET) conducted monthly ecological monitoring once in August 2022. No non-compliance was found during the site inspection while reminders and observation on environmental measures were recommended and recorded. Details can be referred to Section 7.

Complaints, Notifications of Summons and Successful Prosecutions

xv. 1 environmental complaint was received by the ET. The investigation summary for all the complaint cases were reported in the Complaint Log in in **Appendix 8.1**.

Reporting Changes

xvi. There are no changes to be reported.



Future Key Issues

xvii. In coming reporting 2 months, the scheduled construction activities and the recommended mitigation measures are listed in **Table 9.1**.



1 Introduction

1.1 Scope of the Report

- 1.1.1. Lam Environmental Services Limited (LES) has been appointed to work as the Environmental Team (ET) under Environmental Permit (EP) no. EP-513/2016 to implement the Environmental Monitoring and Audit (EM&A) programme as stipulated in the EM&A Manual of the approved Environmental Impact Assessment (EIA) Report for Development of Anderson Road Quarry site - Road Improvement Works (Register No.: AEIAR-195/2016).
- 1.1.2. In accordance with Clause 3.4 stated in EP-513/2016, four hard copy and one electronic copy of the monthly EM&A Report shall be submitted to the Director within 2 weeks after the end of each reporting month throughout the entire construction period.
- 1.1.3. In accordance with Section 11.3.1 of the Project EM&A Manual, the first Monthly EM&A Report should be prepared and submitted to EPD within a month after the major construction works commences with the subsequently Monthly EM&A Reports due in 10 works day of the end of each reporting month.

1.2 Structure of the Report

- **Section 1** *Introduction* details the scope and structure of the report.
- Section 2 *Project Background* summarizes background and scope of the project, site description, project organization and contact details of key personnel during the reporting period.
- Section 3 Status of Regulatory Compliance summarizes the status of valid Environmental Permits / Licenses during the reporting period.
- Section 4 *Monitoring Requirements* summarizes all monitoring parameters, monitoring methodology and equipment, monitoring locations, monitoring frequency, criteria and respective event and action plan and monitoring programmes.
- Section 5 *Monitoring Results* summarizes the monitoring results obtained in the reporting period.
- Section 6 Compliance Audit summarizes the auditing of monitoring results, all exceedances environmental parameters.
- Section 7 Environmental Site Audit summarizes the findings of weekly site inspections undertaken within the reporting period, with a review of any relevant follow-up actions within the reporting period.



- Section 8 Complaints, Notification of summons and Prosecution summarizes the cumulative statistics on complaints, notification of summons and prosecution
- Section 9 Conclusion



2 Project Background

2.1 Background

- 2.1.1. The Development of Anderson Road Quarry (ARQ) Site is to provide land and the associated infrastructures for the proposed land uses at the existing ARQ site at the north-eastern of East Kowloon.
- 2.1.2. In addition to the site formation and infrastructure works within the ARQ site, a new bus-to-bus interchange (BBI) at the toll plaza of Tseung Kwan O Tunnel and a series of associated off-site road improvement works and pedestrian connectivity facilities are also proposed to mitigate the potential cumulative traffic impact arising from the proposed ARQ development.
- 2.1.3. The Project under Environmental Permit (EP) (EP No. EP-513/2016) is intended for three associated off-site road improvement works which comprises: (i) improvement of junction of (J/O) Lin Tak Road / Sau Mau Ping Road (RIW3) (ii) widening and improvement of sections of Clear Water Bay Road and On Sau Road (RIW2); and (iii) widening and improvement of sections of New Clear Water Bay Road and Shun Lee Tsuen Road (RIW1). The location of the Project is shown Figure 2.1.

2.2 Scope of the Project and Site Description

2.2.1. The project contains various Schedule 2 Designated Projects (DPs) that, under the EIAO, require EPs to be granted by the DEP before they may be either constructed or operated. *Table 2.1* summarises the DPs under this Project.

| ltem | Designated Project | EIAO Reference |
|------|--------------------------------------------------------------------------------------------------------------------------------------------------------------------------------------|----------------------------|
| DP2 | A road which is an expressway, trunk road, primary distributor road or district distributor road including new roads, and major extensions or improvements to existing road | Schedule 2, Part I, A.1 |

 Table 2.1
 Schedule 2 Designated Projects under this Project

2.3 Project Organization and Contact Personnel

- 2.3.1 Civil Engineering and Development Department is the overall project controllers for the Project. For the construction phase of the Project, Project Engineer, Contractor(s), Environmental Team and Independent Environmental Checker are appointed to manage and control environmental issues.
- 2.3.2 The proposed project organization and lines of communication with respect to environmental protection works are shown in <u>Figure 2.2</u>. Key personnel and contact particulars are summarized in **Table 2.2**:



| Party | Role | Post | Name | Contact No. | Contact Fax |
|----------------------------------------|-----------------------------------------------|-----------------------------------------------|-----------------|-------------|----------------|
| AECOM | Engineer's Representative | Senior Resident Engineer | Mr. Brad Chan | 5506 0068 | 2473 3221 |
| Chun Wo – China Metallurgical Group | | Site Agent | Mr. Pauleo Yu | 9456 9819 | 3965 9854 |
| Corporation Joint Venture | Contractor | Environmental Officer | Ms. King Lam | 9570 6187 | 3303 3034 |
| ANewR Consulting Limited | Independent Environmental Checker (IEC) | Independent Environmental Checker (IEC) | Mr. James Choi | 2618 2836 | 3007 8648 |
| Lam Environmental Services Limited | Environmental Team (ET) | Environmental Team Leader (ETL) | Mr. Victor Wong | 3765 0649 | 2882 3331 |

Table 2.2 Contact Details of Key Personnel

2.4 Construction Activities

2.4.1 In coming reporting 2 months, the scheduled construction activities are listed as follows:

- Construct RC works & backfilling at RWC2 Type 2 are in-progress.
- Construct socketed H pile at RWC2 Type 3 for piling construction is in-progress.
- Preparation works of drainage diversion at RWC2 Type 4 is in-progress.
- Watermain diversion at RWC2 Type 4 is in-progress.
- Backfilling works at Type 6 to 8 is in-progress.
- Mini-pile works at FE1-PC1b is in-progress
- Trial pits excavation at CT5 are in-progress.
- Drainage works at KS27 (West Side) also is in-progress; Install sheet pile & ELS works at KS27 (East Side) near Lee Hang House at Shun Lee Estate.
- Construct RC works at RWC3b; Rock excavation & ELS works at RWC3b are in-progress.
- Construct mini-pile works at SE2 (hill side toward Sai Keung direction) is in-progress; Excavate for expose utilities and utilities protection / diversion are in-progress.
- Excavate trial pits at Sau Mui Ping Road / Lin Tak Road for watermain alignment confirmation in-progress.
- ELS works and watermain connection works at Sau Mun Ping Road / Hiu Kwong Street Sitting-out Area for watermain connection is in-progress.
- Backfilling works at RWD1 Bay 1 10.
- ELS works for Noise Barrier SE1, VB1 pending on watermain connection point issue.
- RC Works for Noise Barrier SE1 is in-progress.
- Rock excavate at Slope D1 lower portion is in-progress.
- Rock excavate at Slope D2 is in-progress.



- Rock excavation using drill & split method, drainage works and road works at Slope D3 / Lin Tak Road are in-progress.
- Preparation works for excavate at Slope D4 is in-progress.
- ELS works at Bridge F1-4 is in-progress.



3 Status of Regulatory Compliance

3.1 Status of Environmental Licensing and Permitting under the Project

3.1.1. A summary of the current status on licences and/or permits on environmental protection pertinent to the Project is shown in *Table 3.1*.

Table 3.1 Summary of the current status on licences and/or permits on environmentalprotection pertinent to the Project

| Permits and/or Licences | Permit. No. / Account No. | Valid From | Expiry Date | Status | |
|--------------------------------------------------------------------------------------------------------------------------------------------------------------------------------------------------------------------------------------------------------------|------------------------------------------|-------------|-----------------------|--------|--|
| Notification pursuant to Air Pollution Control (Construction Dust) Regulation | Form NA submitted to EPD on 29 May 2018. | | | | |
| Environmental Permit | EP-513/2016 | 21 Jul 2016 | N/A | Valid | |
| Billing Account for Disposal | | | | | |
| Billing Account for Disposal of Construction Waste | 7031075 | 20 Jul 2018 | End of the Project | Valid | |
| Chemical Waste Registration | | | 1 | | |
| Registration as a Waste Producer for Sau Mau Ping Road to Lin Tak Road | 5213-294-C4239-04 | 6 Aug 2018 | N/A | Valid | |
| Registration as a Waste Producer for Sau Mau Ping Area between Him Tat House and Sau Mau Ping Salt Water Service Reservoir | 5213-293-C4239-05 | 6 Aug 2018 | N/A | Valid | |
| Registration as a Waste Producer for New Clear Water Bay Road (Start from 46 Clear Water Bay Road, End at Shun Lee Tsuen Road and San Lee Street | 5213-291-C4239-02 | 13 Aug 2018 | N/A | Valid | |
| Registration as a Waste Producer for South Part of Hiu Ming Street Playground | 5213-294-C4239-03 | 6 Aug 2018 | N/A | Valid | |
| Registration as a Waste Producer for Clear Water Bay Road and New Clear Water Bay Road (From the intersection of Fei Ngo Shan Road to Tai Pan Court) and on Sau Road (From the intersection of New Clear Water Bay Road to 9 Anderson Road | 5213-831-C4239-08 | 6 Aug 2018 | N/A | Valid | |
| Registration as a Waste Producer for Sau Mau Ping Area Between Anderson Road and On Sau Road, next to Oi Tat House | 5213-292-C4239-06 | 6 Aug 2018 | N/A | Valid | |
| Water Discharge Licence | Water Discharge Licence | | | | |
| Water Pollution Ordinance Licence for Lin Tak Road to Sau Mau Ping Road including Tseung Kwan O Tunnel Toll Plaza | WT00032742-2018 | 18 Jan 2019 | 31 Jan 2024 | Valid | |



| Permits and/or Licences | Permit. No. / Account No. | Valid From | Expiry Date | Status |
|--------------------------------------------------------------------------------------------------------------------------------------------------------------------------------------------|------------------------------|-------------|-------------|--------|
| Water Pollution Ordinance Licence for intersection of Fei Ngo Shan Road to Tai Pan Court and on Sau Road (From the intersection of New Clear Water Bay Road to 9 Anderson Road | WT00033299-2019 | 22 Jul 2021 | 31 Mar 2024 | Valid |
| Water Pollution Ordinance Licence for Sau Mau Ping area between Him Tat House and Sau Mau Ping Salt Water service Reservoir | WT00033229-2019 | 24 Jun 2019 | 30 Jun 2024 | Valid |
| Construction Noise Permit | | | | |
| CNP for a section of New Clear Water Bay Road in Area RIW1 for Pumping | GW-RE0870-22 | 1 Sep 2022 | 31 Oct 2022 | Valid |

3.2 Status of Submission under the EP-513/2016

3.2.1. A summary of the current status on submission under EP-513/2016 is shown in *Table 3.2*.

Table 3.2 Summary of submission status under EP-513/2016

| EP Condition | Submission | Date of Submission |
|--------------------------------|-------------------------------------------------------------------------|--------------------|
| Condition 1.12 | Notification of Commencement Date of Works | 24 September 2018 |
| Condition 2.10 | Management Organization of Main Construction Companies | 27 September 2018 |
| Condition 2.11 | Submission of Design Drawing(s) of the Project | 28 September 2018 |
| Condition 2.12 | Submission of Landscape and Visual Mitigation Plan(s) | 28 September 2018 |
| Condition 2.14 (a) and 2.15 | Submission of Detailed Vegetation Survey Report (2nd submission) | 7 December 2018 |
| Condition 2.14 (b) and 2.15 | Submission of Transplantation Proposal | 7 December 2018 |
| Condition 3.3 | Submission of Baseline Environmental Monitoring Report (2nd submission) | 18 December 2018 |
| Condition 2.14 (c) | Transplantation Completion Report | 3 May 2019 |
| Condition 3.4 | Monthly EM&A Report (June 2022) | 15 July 2022 |
| Condition 2.14(d) | Post-Transplantation Monitoring Report | 6 April 2022 |



4 Monitoring Requirements

4.1 Noise Monitoring

NOISE MONITORING STATIONS

4.1.1. The noise monitoring stations for the Project are listed and shown in *Table 4.1* and *Figure 4.1* &

<u>4.2.</u>

Table 4.1 Noise Monitoring Station

| Monitoring Station ID | Monitoring Location | Measurement Type | Level (in terms of no. of floor) |
|--------------------------|---------------------------------------------------|---------------------|----------------------------------------|
| NMC01 | Kei Shun Special School | Façade | G/F |
| NMC02 | Shun Lee Disciplined Services Quarters Block 6 | Façade | 3/F podium |
| NMC03 | Sienna Garden Block 6 | Free-field | G/F |
| NMC04 | Po Tat Estate Tat Kai House | Free-field | 3/F podium |
| NMC05 | Hong Wah Court Block B Yee Hong House | Façade | G/F |

NOISE MONITORING PARAMETERS, FREQUENCY AND DURATION

- 4.1.2. Noise monitoring shall be carried out at all the designated monitoring stations. The monitoring frequency shall depend on the scale of the construction activities. The following is an initial guide on the regular monitoring frequency for each station on a weekly basis when noise generating activities are underway:
 - One set of measurements between 0700-1900 hours on normal weekdays (six consecutive Leq/5min readings);
 - One set of measurements between 1900-2300 hours;
 - One set of measurements between 2300-0700 hours of next day; and
 - One set of measurements between 0700-2300 hours on holidays (three consecutive Leq/5min readings).
- 4.1.3. For the latter 3 sets of measurements specified in Section 4.1.2 above, one set of measurements shall at least include 3 consecutive Leq (5min) results.
- 4.1.4. Supplementary information for data auditing, statistical results such as L10 and L90 shall also be obtained for reference.
- 4.1.5. If a school exists near the construction activity, noise monitoring shall be carried out at the monitoring stations for the schools during the examination periods. The ET leader shall liaise with the school's personnel and the examination authority to ascertain the exact dates and times of all examination periods during the course of the contract.



MONITORING EQUIPMENT

4.1.6. Noise monitoring was performed using sound level meter at the designated monitoring locations. The sound level meters shall comply with the International Electrotechnical Commission Publications 651:1979 (Type 1) and 804:1985 (Type 1) specifications. Acoustic calibrator shall be deployed to check the sound level meters at a known sound pressure level. Brand and model of the equipment is given in **Table 4.2**.

Table 4.2 Noise Monitoring Equipment

| Equipment | Brand and Model | Series Number |
|------------------------------|-----------------|---------------|
| Integrated Sound Level Meter | B&K 2250 | 3002695 |
| Acoustic Calibrator | Honglim HLES-02 | 2019612534 |

4.1.7. The calibration certificates of the noise monitoring equipment are attached in Appendix 4.2.

SAMPLING PROCEDURE AND MONITORING EQUIPMENT

- 4.1.8. Monitoring Procedure
 - (a) The monitoring station shall normally be at a point 1m from the exterior of the sensitive receiver's building façade and be at a position 1.2m above the ground.
 - (b) Façade measurements were made at the monitoring locations. For free-field measurement, a correction factor of +3 dB (A) would be applied.
 - (c) The battery condition was checked to ensure the correct functioning of the meter.
 - (d) Parameters such as frequency weighting, the time weighting and the measurement time were set as follows:
 - (e) Frequency weighting: A, Time weighting: Fast, Measurement time set: continuous 5 mins
 - (f) Prior and after to the noise measurement, the meter was checked using the acoustic calibrator for 94dB (A) at 1000 Hz. If the difference in the calibration level before and after measurement was more than ±1 dB (A), the measurement would be considered invalid and repeat of noise measurement would be required after re-calibration or repair of the equipment.
 - (g) Noise measurements shall not be made in fog, rain, wind with a steady speed exceeding 5m/s or wind with gusts exceeding 10m/s. The wind speed shall be checked with a portable wind speed meter capable of measuring the wind speed in m/s.

4.1.9. Maintenance and Calibration

- (a) The microphone head of the sound level meter was cleaned with soft cloth at regular intervals.
- (b) The sound level meter and calibrator were calibrated at yearly intervals.



EVENT AND ACTION PLAN

4.1.10. Noise Standards for Daytime Construction Activities are specified under EIAO-TM. The Action and Limit levels for construction noise are defined in **Table 4.3** and <u>Appendix 4.1</u>. Should non-compliance of the criteria occurs, action in accordance with the Event and Action Plan in <u>Appendix 6.1</u> shall be carried out.

Table 4.3 Action and Limit Level for Noise Monitoring

| | | Limit Level (dB(A)) | | |
|-----------------------|----------------------------|-------------------------------------|-------------------------------------------------------------------------------------------------------|----------------------------------------------|
| Monitoring Station | Action Level | 0700-1900 hrs on normal weekdays | 0700-2300 hrs on holidays (including Sundays); and 1900-2300 hrs on all days ² | 2300-0700 hrs of all days ² |
| NMC01 | | 65 / 70 ¹ | | |
| NMC02 | When one | 75 | | |
| NMC03 | documented complaint is | 75 | 60 / 65 / 70 ³ | 45 / 50 / 55 ³ |
| NMC04 | received | 75 | | |
| NMC05 | | 75 | | |

Remark 1: Limit level of NMC01 - Kei Shun Special School reduce to 65 dB (A) during examination periods if any. Remark 2: Construction noise during restricted hours is under the control of Noise Control Ordinance Limit Level to be selected based on Area Sensitivity Rating.

Remark 3: Limit Level for restricted hour monitoring shall act as reference level only. Investigation would be conducted on CNP compliance if exceedance recorded during restricted hour noise monitoring period.

4.2 Air Monitoring

AIR QUALITY MONITORING STATIONS

4.2.1. The air monitoring stations for the Project are listed and shown in Table 4.4 and Figure 4.3 &

<u>4.4.</u>

Table 4.4 Air Monitoring Station

| Monitoring Station ID | Monitoring Location | Level (in terms of no. of floor) |
|-----------------------|--------------------------------------------------|-------------------------------------|
| NCWBR_AMS-1 | Shun Lee Fire Station | 2/F Roof |
| NCWBR_AMS-2 | Shun Lee Estate Lee Hang House | G/F |
| NCWBR_AMS-3 | Shun Lee Disciplined Services Quarters (Block 6) | 4/F podium |
| NCWBR_AMS-4 | Sienna Garden | G/F |
| NCWBR_AMS-5 | Shun Chi Court Shun Fung House | Roof |



| Monitoring Station ID | Monitoring Location | Level (in terms of no. of floor) |
|-----------------------|------------------------------------------------------------------------|-------------------------------------|
| LTR_AMS-1 | St Edward's Catholic Primary School | G/F |
| LTR_AMS-2 | Environmental Protection Department's Restored Landfill Site Office | G/F |
| LTR_AMS-3 | Po Tat Estate Tat Kai House | 3/F podium |

AIR MONITORING PARAMETERS, FREQUENCY AND DURATION

- 4.2.2. One-hour TSP levels should be measured to indicate the impacts of construction dust on air quality.
- 4.2.3. The sampling frequency of at least three times in every six-days should be undertaken when the highest dust impact occurs.

SAMPLING PROCEDURE AND MONITORING EQUIPMENT

- 4.2.4. Monitoring Procedures
 - (a) Check the calibration period of portable direct reading dust meter prior to monitoring (The direct reading dust meter was calibrated at 2-years interval and checked with High Volume Sampler (HVS) yearly.)
 - (b) Record the site condition near / around the monitoring stations.
 - (c) Install the portable direct reading dust meter to the monitoring location.
 - (d) Slide the power switch to turn the power on.
 - (e) Check of portable direct reading dust meter to ensure the equipment operation in normal condition.
 - (f) Select the period of measurement to 60mins.
 - (g) Check and set the correct time.
 - (h) Select the appropriate unit display for the equipment.
 - Slide the power switch to turn the power off when the monitoring period ended (3 times 1 hour TSP monitoring per day).
 - (j) Uninstall the portable direct reading dust meter
 - (k) Collected the sampled data for analysis.
 - Remark: Procedures (c) to (h) may be different subject to the brands and models of portable direct reading dust meter
- 4.2.5. Maintenance and Calibration
 - (a) The direct reading dust meter was calibrated at 2-years interval and checked with High Volume Sampler (HVS) yearly to determine the accuracy and validity of the results measured.
 - (b) Checking of direct reading dust meter will be carried out in order to determine the conversion factor between the direct reading dust meter and the standard equipment, HVS. The comparison check is to be considered valid based on correlation coefficient checked by HOKLAS laboratory.



4.2.6. The 1-hour TSP air quality monitoring was performed by using portable direct reading dust meters at each designated monitoring station. The brand and model of the equipment are given in **Table 4.5**.

| Equipment | Brand and model | Series Number |
|---------------------------------------|---------------------|------------------|
| Portable direct reading dust meter | Met One BT- 645 | R22586 X19299 |
| | Met One AEROCET 831 | R14332 W15448 |

4.2.7. The calibration certificate of the air quality monitoring equipment are attached in Appendix 4.2.

WIND DATA

4.2.8. The representative wind data were obtained online from the Hong Kong Observatory which covered the 1-hr TSP monitoring periods. The wind data for August 2022 have not yet been published by the HKO.

EVENT AND ACTION PLAN

4.2.9. The Action and Limit levels for construction air quality are defined in **Table 4.6** and <u>Appendix</u> <u>4.1</u>. The Event and Action Plan as shown in <u>Appendix 6.1</u> shall be implemented if non-compliance of the air quality criteria is identified.

Table 4.6 Action and Limit Level for Air Quality Monitoring

| Monitoring Locations | 1-hour TSP Level in μg/m3 | | |
|----------------------|---------------------------|-------------|--|
| | Action Level | Limit Level | |
| NCWBR_AMS-1 | 284.4 | 500.0 | |
| NCWBR_AMS-2 | 282.4 | 500.0 | |
| NCWBR_AMS-3 | 287.9 | 500.0 | |
| NCWBR_AMS-4 | 281.6 | 500.0 | |
| NCWBR_AMS-5 | 270.0 | 500.0 | |
| LTR_AMS-1 | 272.1 | 500.0 | |
| LTR_AMS-2 | 281.1 | 500.0 | |
| LTR_AMS-3 | 285.1 | 500.0 | |



4.3 Water Quality Monitoring

WATER QUALITY MONITORING STATIONS

4.3.1. Water quality monitoring was undertaken at 7 monitoring stations in the reporting month. The proposed water quality monitoring stations of the Project are shown in *Table 4.7* and *Figure 4.5* & <u>4.6</u>.

| Inland Water | Stations | Description | Easting | Northing |
|----------------------------|----------|-------------------------------|---------|----------|
| | E | Upstream Control Station | 841329 | 821753 |
| | F | Downstream Impact Station | 841469 | 821635 |
| Channelized streams across | AC1 | Upstream Reference Station | - | - |
| the Project site | AC2 | Upstream Reference Station | - | - |
| | AC3 | Upstream Reference Station | - | - |
| Ma Yau Tong | Н | Upstream Control Station | 843008 | 819880 |
| Stream | I | Downstream Impact Station | 842652 | 819573 |

Table 4.7 Marine Water Quality Stations for Water Quality Monitoring

WATER QUALITY PARAMETERS, FREQUENCY AND DURATION

- 4.3.2. The levels of dissolved oxygen (DO), turbidity and pH shall be measured in situ while suspended solids (SS) is determined by laboratory analysis at all the designated monitoring stations.
- 4.3.3. In association with the water quality parameters, other relevant data shall also be recorded, such as monitoring location / position, time, water temperature, salinity, DO saturation, weather conditions, and any special phenomena underway near the monitoring station.
- 4.3.4. The sampling frequency of at least three days per week should be undertaken when the highest dust impact occurs. Upon completion of the construction works, the monitoring exercise at the designated monitoring locations should be continued for four weeks in the same manner as the impact monitoring.
- 4.3.5. The interval between two sets of monitoring should not be less than 36 hours except where there are exceedances of Action and/or Limit Levels, in which case the monitoring frequency will be increased.
- 4.3.6. Replicate in-situ measurements should be carried out in each sampling event.

SAMPLING PROCEDURES AND MONITORING EQUIPMENT

Dissolved Oxygen and Temperature Measuring Equipment



- 4.3.7. The instrument should be a portable, weatherproof dissolved oxygen measuring instrument complete with cable, sensor, comprehensive operation manuals, and use a DC power source. It should be capable of measuring:
 - a dissolved oxygen level in the range of 0-20 mg/l and 0-200% saturation
 - a temperature of 0-45 degree Celsius
- 4.3.8. It should have a membrane electrode with automatic temperature compensation complete with a cable. Sufficient stocks of spare electrodes and cables should be available for replacement where necessary. (e.g. YSI model 59 meter, YSI 5739 probe, YSI 5795A submersible stirrer with reel and cable or an approved similar instrument).
- 4.3.9. Should salinity compensation not be build-in in the DO equipment, in-situ salinity shall be measured to calibrate the DO equipment prior to each DO measurement.

Turbidity Measurement Instrument

4.3.10. The instrument should be a portable, weatherproof turbidity-measuring instrument complete with comprehensive operation manual. The equipment should use a DC power source. It should have a photoelectric sensor capable of measuring turbidity between 0-1000 NTU and be complete with a cable (e.g. Hach model 2100P or an approved similar instrument).

Sampler

4.3.11. Due to low water level as mentioned in Section 6.4.3 of the EIA report, bucket sampler (Approximate 1L) will be use instead of water sampler in order to obtain surface water sample without disturb the stream sediment and collect representative results.

<u>Salinity</u>

4.3.12. A portable salinometer capable of measuring salinity in the range of 0-70 ppt shall be provided for measuring salinity of the water at each of monitoring location.

MONITORING METHODOLOGY

- 4.3.13. Monitoring Procedure
 - (a) The condition near the monitoring stations shall be observed and recorded on the data log sheet.
 - (b) Check of sensors and electrodes with certified standard solutions before each use.
 - (c) Wet bulb calibration for a DO meter should be carried out before measurement.
 - (d) Sample would be taken using bucket sampler at surface level.
 - (e) Transfer the sampled water carefully into cleaned water bottles (2x 1000ml) provided by the laboratory at the spot after the collection of the water sample for the subsequent laboratory Suspended Solid testing.
 - (f) Transfer the sampled water from the bucket sampler to the rinsed water container for in-situ measurement (In case of the in-situ measurement cannot be carried at spot due to safety and adverse weather condition, sampled water from the bucket sampler will



be transfer to cleaned water bottles provided by laboratory. Then, In-situ measurement will be conducted at a safe location which sampled water inside cleaned water bottle will be transfer to the rinsed water container for in-situ measurement) In-situ measurement shall be measured in duplicate.

- (g) Parameters including Water Temperature (°C), pH (units), Salinity (ppt), DO (mg/L), DO saturation (%) will be measured by the Multifunctional Meter and Turbidity (NTU) will be measured by turbid meter. (Water Temperature and Salinity will be measured as reference parameters)
- (h) Record the result on the data log sheet and record any special finding during / after in-situ measurement.
- (i) The water sample bottles will be stored in a cool box (at cooled to 4□ without being frozen), which shall be delivered to HOKLAS laboratory (ALS Technichem (HK) Pty Ltd) for further testing to determine the level of SS.
- 4.3.14. Maintenance and Calibration
 - (a) The responses of sensors and electrodes of the water quality monitoring equipment were cleaned and checked at regular intervals.
 - (b) DO meter (Multifunctional Meter) and turbid meter was certified by a laboratory accredited under HOKLAS or any other international accreditation scheme, and subsequently re-calibrated at three monthly intervals.
- 4.3.15. Brand and model of the equipment are given in Table 4.8.

 Table 4.8
 Water Quality Monitoring Equipment

| Equipment | Brand and model | Series Number |
|-----------------------|-----------------------|-------------------------|
| Multifunctional Meter | YSI Professional Plus | 20M100002, 16J104708 |
| Turbid meter | Xin Rui WGZ-3B | 1807069, 2202001 |

4.3.16. The calibration certificates of the water quality monitoring equipment are attached in <u>Appendix</u> <u>4.2.</u>

LABORATORY MEASUREMENT / ANALYSIS

4.3.17. Analysis of suspended solids has been carried out in a HOKLAS accredited laboratory, which is ALS Technichem (HK) Pty Ltd.

EVENT AND ACTION PLAN

4.3.18. The Action and Limit levels for construction water quality are defined in **Table 4.9** and <u>Appendix 4.1</u>. Should the monitoring results of the water quality parameters at any designated monitoring station exceed the water quality criteria, action in accordance with the Event and Action Plan in <u>Appendix 6.1</u> shall be carried out.



| Monitoring Station | Surface pH | | ırface pH Surface DO S (mg/L) | | Surface Turbidity (NTU) | | Surface SS (mg/L) | |
|-----------------------|------------|------------|----------------------------------|-------|----------------------------|-------|----------------------|-------|
| | Action | Limit | Action | Limit | Action | Limit | Action | Limit |
| | Level | Level | Level | Level | Level | Level | Level | Level |
| E | - | - | - | - | - | - | - | - |
| | Beyond | Beyond | | | | | | |
| F | the range | the range | 5.8 | 5.5 | 24.4 | 32.7 | 17.0 | 23.8 |
| | of 6.6-8.4 | of 6.5-8.5 | | | | | | |
| AC1 | - | - | - | - | - | - | - | - |
| AC2 | - | - | - | - | - | - | - | - |
| AC3 | - | - | - | - | - | - | - | - |
| н | - | - | - | - | - | - | - | - |
| | Beyond | Beyond | | | | | | |
| 1 | the range | the range | 5.5 | 5.4 | 206.9 | 214.2 | 172.8 | 201.4 |
| | of 6.6-8.4 | of 6.5-8.5 | | | | | | |

Table 4.9 Action and Limit Level for Water Quality Monitoring

* Remarks:

The value of 1.0mg/L was taken as the value for measurement with suspended solid level of <1.0mg/L for Action and Limit level calculation.

It is recommended that upstream monitoring station (monitoring station E, AC1, AC2, AC3 and H) would be taken as control reference for exceedance investigation only. Action and limit level would not be establish using the baseline data.

If the SS and Turbidity recorded from the Control Stations (E, H, AC1, AC2, AC3) are higher than the Impact Stations (I and F) on the same day of measurement, 120% and 130% of the Control Stations' results would be referenced as the Action and Limit Levels.



5. Monitoring Results

- 5.0.1 The environmental monitoring will be implemented based on the division of works areas of each designed projects. Overall layout showing work areas and monitoring stations is shown in <u>Figure 2.1</u> and Figure 4.1 4.6 respectively.
- 5.0.2 The environment monitoring schedules for reporting month and coming month are presented in **Appendix 5.1.**

5.1 Noise Monitoring Results

- 5.1.1 Additional noise monitoring for NMC05 was conducted on 3, 11, 19 and 26 August 2022.
- 5.1.2 No action or limit level exceedance was recorded in this reporting period.
- 5.1.3 Noise monitoring results measured in this reporting period are reviewed and summarized. Details of noise monitoring results and graphical presentation can be referred in <u>Appendix 5.2</u>.

5.2 Air Monitoring Results

- 5.2.1 All 1-hour TSP monitoring was conducted as scheduled in the reporting month.
- 5.2.2 No action or limit level exceedance was recorded in this reporting month.
- 5.2.3 Air quality monitoring results measured in this reporting period are reviewed and summarized. Details of air monitoring results and graphical presentation can be referred in <u>Appendix 5.3.</u>

5.3 Water Quality Monitoring Results

- 5.3.1 No water samples can be collected at Station AC1 during this reporting period as the station was dried out during the monitoring scheduled in the reporting month.
- 5.3.2 3 limit and 2 action level exceedance for suspended solid were recorded in August 2022. These exceedances are considered to be non-project related. The investigation and summary of the exceedances are presented in **Appendix 6.2**.
- 5.3.3 Water quality monitoring results measured in this reporting period are reviewed and summarized. Details of water quality monitoring results and graphical presentation can be referred in <u>Appendix 5.4.</u>



5.4 Waste Management

5.4.1 The quantities of waste for disposal in the Reporting Period are summarized in Table 5.1 and Table 5.2. The Monthly Summary Waste Flow Table is shown in <u>Appendix 5.5.</u> Whenever possible, materials were reused on-site as far as practicable.

| Waste Type | Hard Rock and Large Broken Concrete (Inert) (in'000m3) | Reused in this Contract (Inert) (in '000m3) | Reused in other Projects (Inert) (in '000m3) | Disposal as Public Fill (Inert) (in '000m3) |
|----------------------------------------------------------------|--------------------------------------------------------------------|---------------------------------------------------|-------------------------------------------------------|------------------------------------------------------|
| Quantity (this month) | 0 | 0.187 | 0.954 | 0.772 |
| Quantity (Project commencement to the end of last month) | 0 | 5.484 | 22.934 | 76.157 |
| Cumulative Quantity-to-Date | 0 | 5.671 | 23.888 | 76.929 |
| Disposal Location | Nil | Nil | Nil | TKO137 |

Table 5.1 Summary of Quantities of Inert C&D Materials

Table 5.2 Summary of Quantities of C&D Wastes

| Waste Type | Metals (in '000kg) | Paper / Cardboard Packing (in '000kg) | Plastics (in '000kg) | Chemical Wastes (in '000kg) | General Refuses (in '000m3) |
|----------------------------------------------------------------|-----------------------|------------------------------------------------|-------------------------------|-----------------------------------|-----------------------------------|
| Quantity (this month) | 0.002 | 0.092 | 1.601 | 0 | 0.012 |
| Quantity (Project commencement to the end of last month) | 0.06 | 2.375 | 22.155 | 0.197 | 1.574 |
| Cumulative Quantity-to-Date | 0.062 | 2.467 | 23.756 | 0.197 | 1.586 |
| Disposal Location | Nil | Nil | waste recycle was arranged | Nil | SENT |



6. Compliance Audit

- 6.0.1. The Event Action Plan for construction noise, air quality and water quality are presented in *Appendix 6.1*.
- 6.0.2. The summary of exceedance is presented in Appendix 6.2.

6.1 Noise Monitoring.

6.1.1 No project related action or limit level exceedance was recorded in this reporting period.

6.2 Air Quality Monitoring

6.2.1 No project related action or limit level exceedance was recorded in this reporting period.

6.3 Water Quality Monitoring

- 6.3.1 No water can be collected at Stations AC1 during this reporting period as the station was dried out during the monitoring scheduled in the reporting month.
- 6.3.2 No project related action or limit level exceedance was recorded in this reporting period.

6.4 Review of the Reasons for and the Implications of Non-compliance

6.4.1 No environmental non-compliance was recorded in the reporting month.

6.5 Summary of follow-up action on non-compliance

6.5.1 There was no particular follow-up action taken and recorded in the reporting period.



7. Environmental Site Audit

- 7.0.1. Within this reporting month, weekly environmental site audits were conducted on 5, 12, 19 and 26 August 2022. IEC attended the joint site inspection on 19 August 2022.
- 7.0.2. No non-compliance was found during the site inspection while reminders and observations on environmental measures were recommended and recorded. Results and findings of these inspections in this reporting month are listed below in **Table 7.1**.

| Date | Reminder(s)/ Observation(s) | Action taken by Contractor | Outcome |
|----------------|-------------------------------------------------------------------------------------------------------------------------------------------------------------|----------------------------------------|-----------------------------------------|
| 5 August 2022 | Muddy water is being discharged. The Contractor should ensure the waste water is treated by the AquaSed before discharging. | Drainage system reviewed and rectified | Item was rectified on 26 August 2022 |
| 12 August 2022 | The Contractor should adjust the chemical treatment of the wastewater to improve discharge quality. | The drainage system was maintained. | Item was rectified in September 2022 |
| 19 August 2022 | The Contractor should review the operation of the wastewater treatment facilities, to ensure the wastewater is treated properly before discharging | The doors were closed | Item was rectified in September 2022 |
| 19 August 2022 | The NRMM label should be provided on the generator | The label was provided. | Item was rectified in September 2022 |
| 26 August 2022 | Oil leakage is observed from the generator's drip tray. Drain plug should be installed. (near Lee Hang House) | The leak was sealed | Item was rectified in September 2022 |
| 26 August 2022 | The Contractor should connect the wastewater treatment facilities to the designated discharge point. Accumulated wastewater should be treated regularly. | The drainage system was reviewed. | Item was rectified in September 2022 |

Table 7.1 Summary of Environmental Inspections

- 7.0.3. Within this reporting month, biweekly landscape site audits were conducted on 12 and 19 August 2022.
- 7.0.4. No non-compliance was found during the landscape site inspection. Results and findings of these inspections in this reporting month are listed below in **Table 7.2.**

Table 7.2 Summary of Landscape site inspections

| Date | Reminder(s)/ Observation(s) | Action taken by Contractor | Outcome |
|----------------|--------------------------------|-------------------------------|---------|
| 12 August 2022 | - | - | - |
| 19 August 2022 | - | - | - |

7.0.5. No non-compliance was found during the ecological monitoring.



8. Complaints, Notification of Summons and Prosecution

- 8.0.1. 1 environmental complaint was reported in the reporting month.
- 8.0.2. The cumulative complaint log and updated summary of complaints are presented in Appendix 8.1.
- 8.0.3. Cumulative statistic on complaints and successful prosecutions are summarized in **Table 8.1** and **Table 8.2** respectively.

Table 8.1 Cumulative Statistics on Complaints

| Reporting Period | No. of Complaints |
|------------------|-------------------|
| August 2022 | 1 |
| Total | 41 |

Table 8.2 Cumulative Statistics on Successful Prosecutions

| Environmental Parameters | Cumulative No. Brought Forward | No. of Successful Prosecutions this month (Offence Date) | Cumulative No. Project-to-Date |
|-----------------------------|-----------------------------------|----------------------------------------------------------------|-----------------------------------|
| Air | - | 0 | 0 |
| Noise | - | 0 | 0 |
| Water | - | 0 | 0 |
| Waste | - | 0 | 0 |
| Total | - | 0 | 0 |



8.0.4. QPME was observed on site at the slope of Lin Tak Road at RIW3. The contractor was recommended to review the implementation of QPMEs from time to time and considering using quieter PMEs whenever possible. Details of QPMEs are as shown in **Table 8.4**.

| Type of construction equipment | Brand | Model no. | QPME ID | SWL [dB(A)] |
|--------------------------------------|---------|-------------------|-----------------|----------------|
| Excavator | 335FLCR | CAT0335FCSGJ20540 | QPME, EPD-08379 | 104 |
| Excavator | SK200-8 | YN12-65530 | QPME, EPD-06168 | 99 |



9. Conclusion

- 9.0.1. The EM&A programme was carried out in accordance with the EM&A Manual requirements, minor alterations to the programme proposed were made in response to changing circumstances.
- 9.0.2. The performance of the environmental management system of the previous three months (quarter) was generally satisfied. Mitigation measures according to the environmental mitigation implementation schedule and the EIA were generally implemented by the Contractor. Hence, the EM&A programme was considered effective and shall be maintained. The status of the water quality station shall be kept in view, as station E usually was unavailable.
- 9.0.3. The scheduled construction activities and the recommended mitigation measures for the coming 2 months are listed in Table 9.1. The construction programmes of the Project are provided in Appendix 9.1.

| ey Construction Works Recommended Mitigation Measures | Recommended Mitigation Measures | |
|----------------------------------------------------------------------------------------------------------------------------------------------------------------------------------------------------------------------------------------------------------------------------------------------------------------------------------------------------------------------------------------------------------------------------------------------------------------------------------------------------------------------------------------------------------------------------------------------------------------------------------------------------------------------------------------------------------------------------------------------------------------------------------------------------------------------------------------------------------------------------------------------------------------------------------------------------------------------------------------------------------------------------------------------------------------------------------------------------------------------------------------------------------------------------------------------------------------------------------|------------------------------------------------------------------------------------------------------------------------------------------------------------------------------------------------------------------------------------------------------------------------------------------------------|--|
| Construct RC works & backfilling at RWC2 Type 2 are in-progress. Construct socketed H pile at RWC2 Type 3 for piling construction is in-progress. Preparation works of drainage diversion at RWC2 Type 4 is in-progress. Watermain diversion at RWC2 Type 4 is in-progress. Backfilling works at Type 6 to 8 is in-progress. Drainage works at FE1-PC1b is in-progress. Drainage works at KS27 (West Side) also is in-progress; Install sheet pile & ELS works at KS27 (Kest Side) near Lee Hang House at Shun Lee Estate. Construct RC works at RWC3b; Rock excavation & ELS works at RWC2b are in-progress. Construct RC works at RWC2b; Rock excavation & ELS works at RWC2b; Rock excavation & Estate. Surface run-off from constru- should be discharged into storm adequately designed sand/si facilities such as sand traps, sil sedimentation basins. Silt removal facilities, char manholes should be maintaine deposited silt and grit should b regularly, at the onset of and rainstorm to prevent local floodi | suppression ir Pollution Regulation ontrol dust cts at the al daytime sures such construction ed. oise impact inction noise e erected to construction action sites in drains via ilt removal It traps and end and the pe removed after each | |
| | | |

Table 9.1Construction Activities and Recommended Mitigation Measures in ComingReporting 2 Months

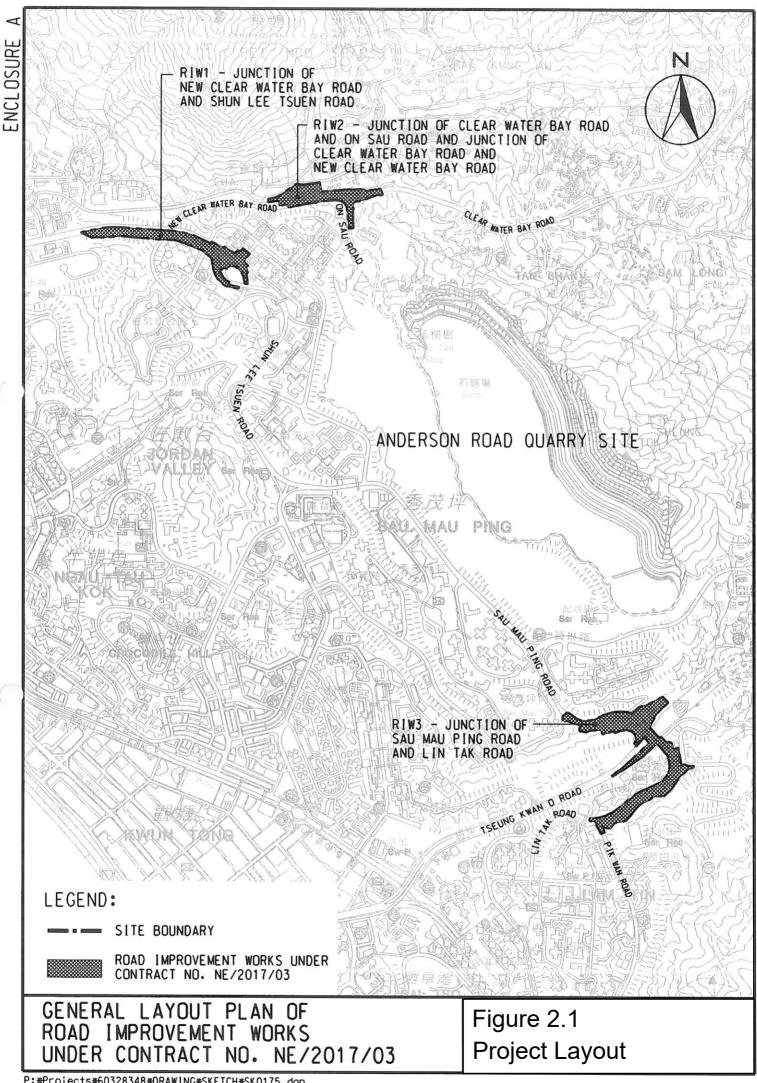


| Key Construction Works | Recommended Mitigation Measures | |
|----------------------------------------------------------------------------------------------------------------------------------------------------------------------------------------------------------------------------------------------------------------------------------------------------------------------------------------------|----------------------------------------|--|
| in-progress. Rock excavate at Slope D2 is in-progress. Rock excavation using drill & split method, drainage works and road works at Slope D3 / Lin Tak Road are in-progress. Preparation works for excavate at Slope D4 is in-progress. ELS works at Bridge F1-4 is in-progress. | | |



Figure 2.1

Project Layout



P:*Proiects*60328348*DRAWING*SKETCH*SK0175.don



Figure 2.2

Project Organization Chart



Project Organization Chart

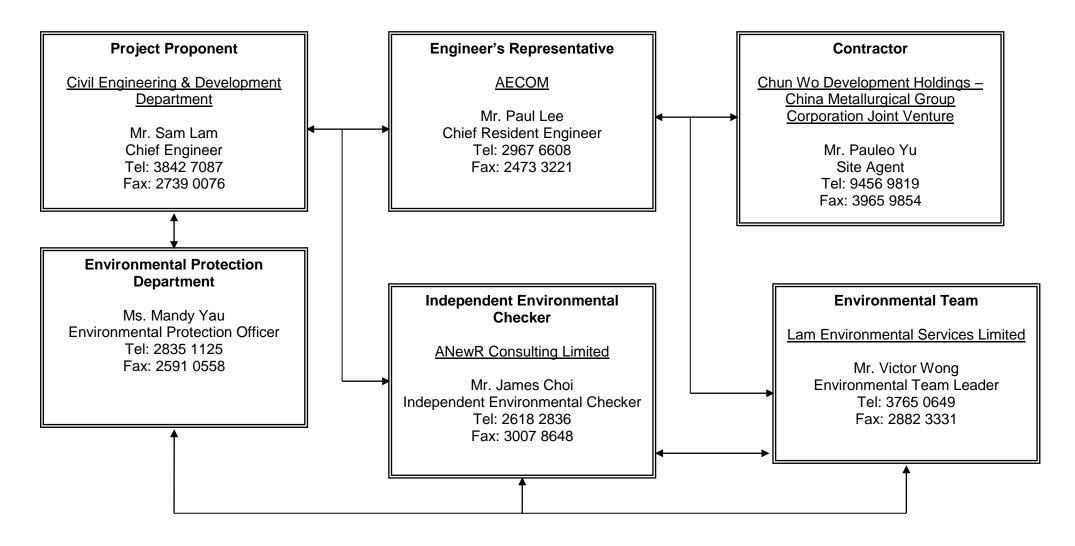
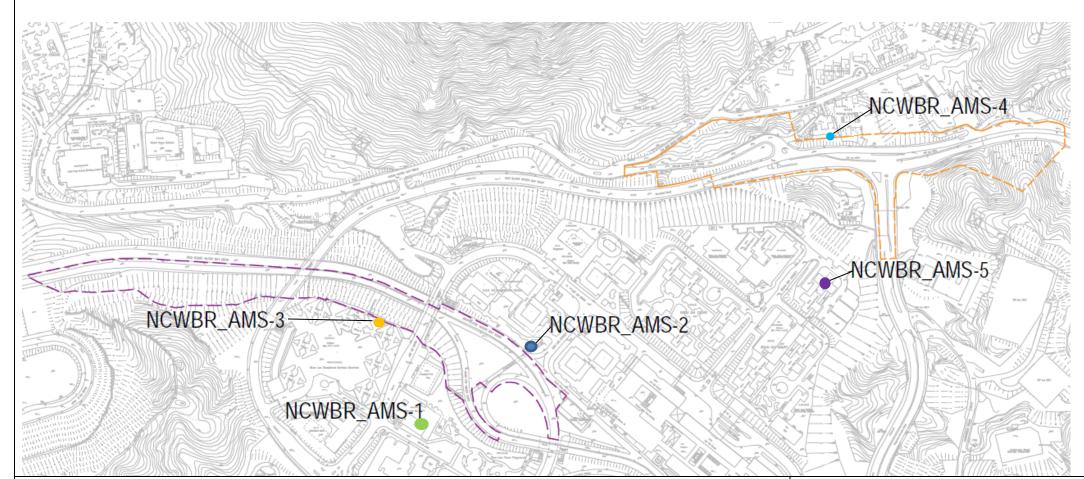




Figure 4.1 to Figure 4.6

Locations of Monitoring Stations

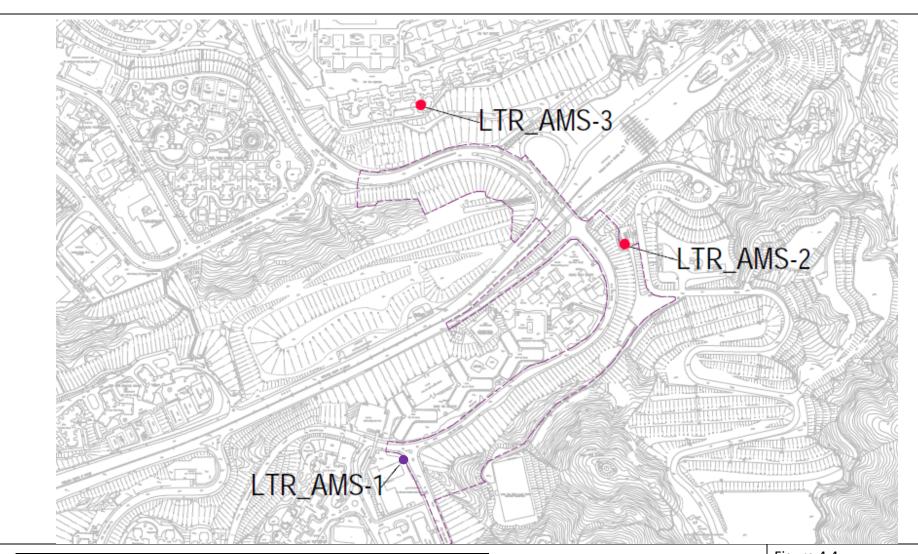


| Monitoring Station ID | EIA ID | Location | | | | | | |
|-----------------------|----------------------------------------|--------------------------------------------------|--|--|--|--|--|--|
| NCWBR RIW | | | | | | | | |
| NCWBR_AMS-1 | /BR_AMS-1 ASLF-1 Shun Lee Fire Station | | | | | | | |
| NCWBR_AMS-2 | ASLE-21 | Shun Lee Estate Lee Hang House | | | | | | |
| NCWBR_AMS-3 | ASLD-10 | Shun Lee Disciplined Services Quarters (Block 6) | | | | | | |
| NCWBR_AMS-4 | AFNS-3 | Sienna Garden | | | | | | |
| NCWBR_AMS-5 | ASCC-05 | Shun Chi Court Shun Fung House | | | | | | |
| | | | | | | | | |

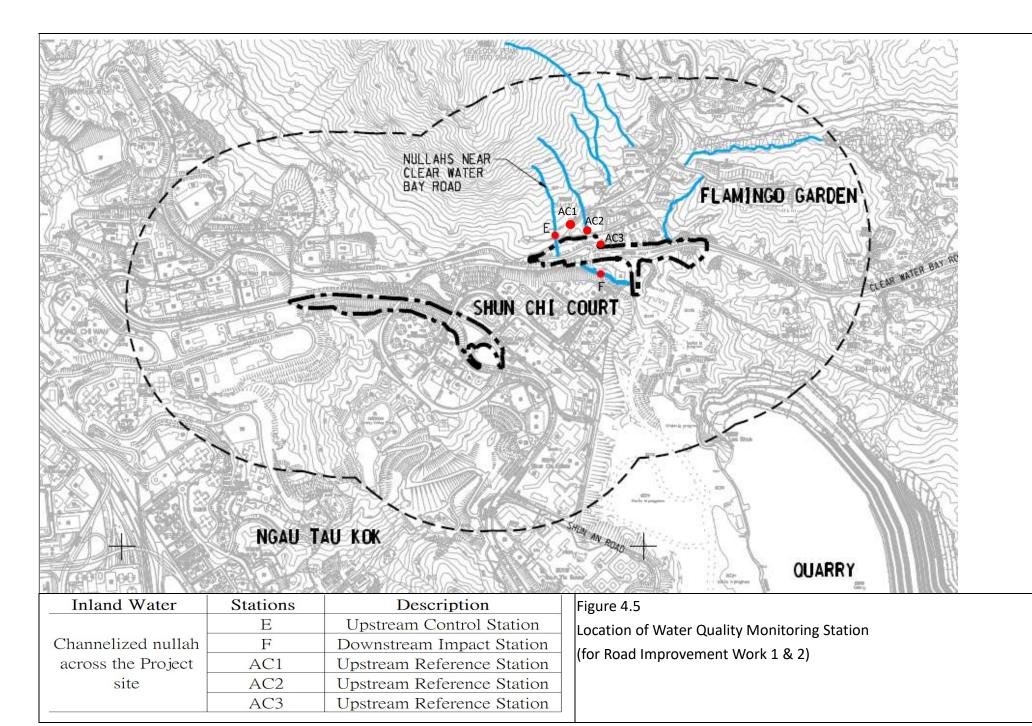
Figure 4.3

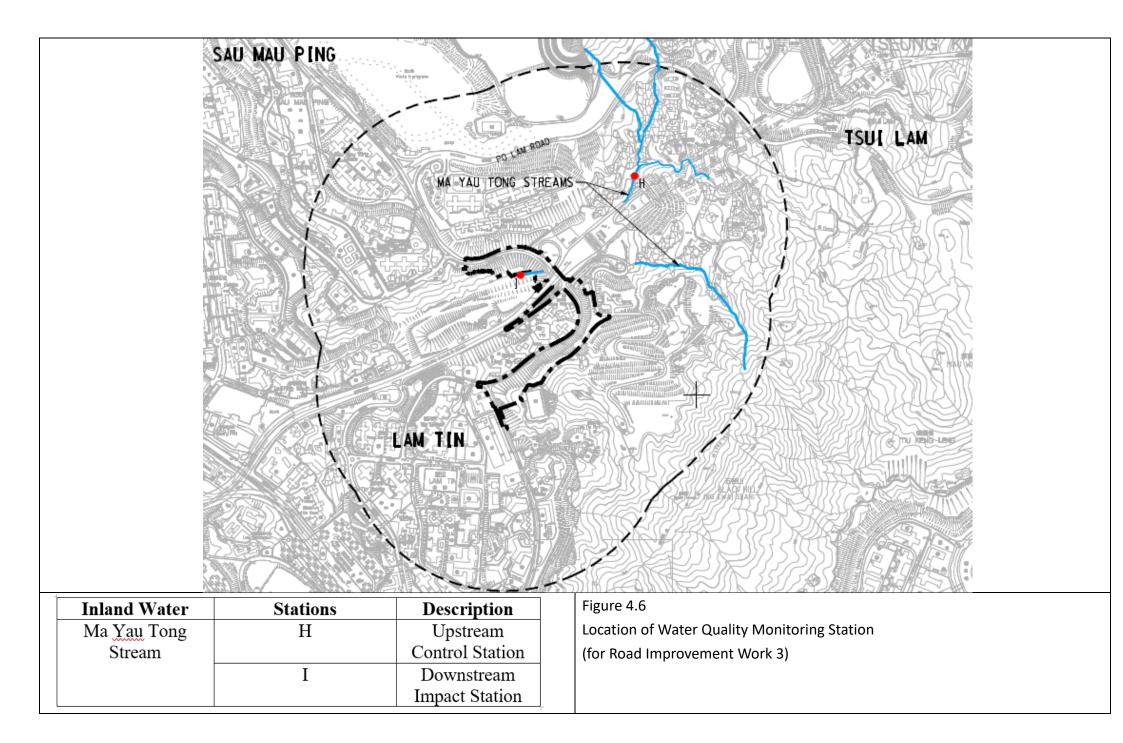
Location of Air Quality Monitoring Station

(for Road Improvement Work 1 & 2)

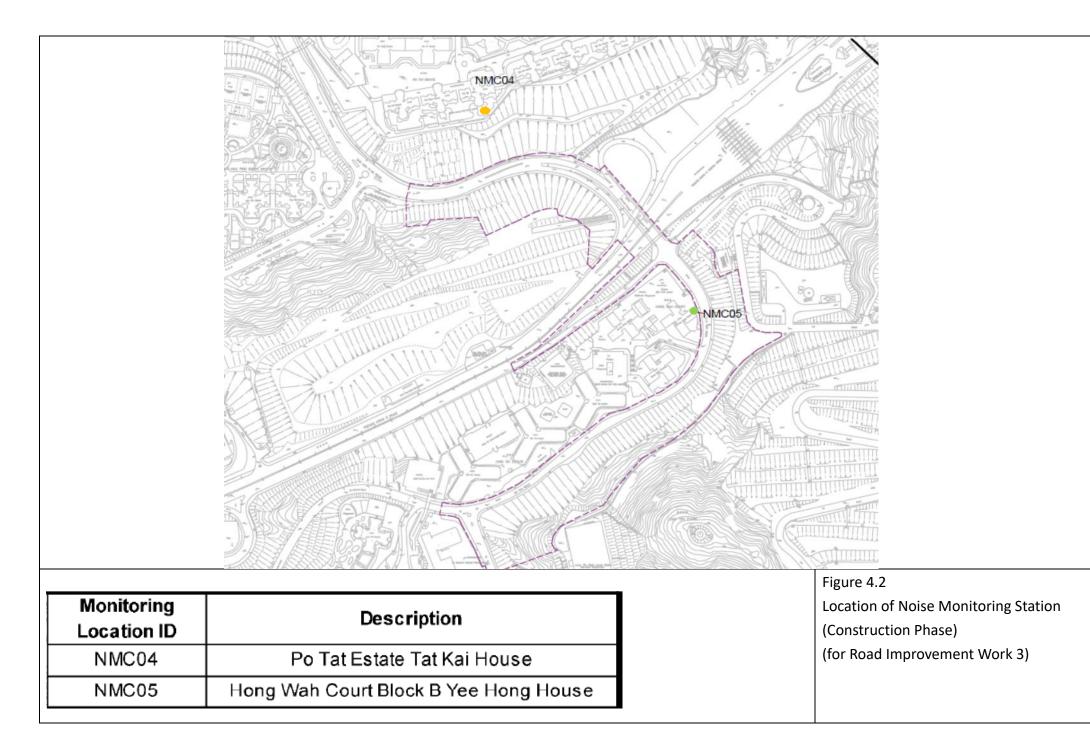


| Monitoring Station ID | EIA ID | Location |
|--------------------------|---------|------------------------------------------------------------------------|
| LTR RIW | | |
| LTR_AMS-1 | ASECP-2 | St Edward's Catholic Primary School |
| LTR_AMS-2 | AEPD-01 | Environmental Protection Department's Restored Landfill Site Office |
| LTR_AMS-3 | APTE-14 | Po Tat Estate Tat Kai House |





| NMC01 | Kei Shun Special School Shun Lee Disciplined Services Quarters Block 6 | |
|---------------------------|---------------------------------------------------------------------------|-----------------------------------------------------------------------------------------------------------------|
| Voise Monitoring | g Station (Construction Phase) | |
| Monitoring Location ID | Description | Figure 4.1 Location of Noise Monitoring Station (Construction Phase) (for Road Improvement Work 1 & 2) |
| | | |





Appendix 3.1

Environmental Mitigation Implementation Schedule

APPENDIX C - IMPLEMENTATION SCHEDULE OF MITIGATION MEASURES

Introduction

This chapter presents the implementation schedule of mitigation measures for the Project. **Table C.1** summarizes the details of the recommended mitigation measures for all works areas. For each recommended mitigation measure, both the location and timing for the mitigation measures have clearly been identified as well as the parties responsible for implementing the mitigation measures and for maintenance (where applicable).

Table C.1 Implementation Schedule of Mitigation Measures

| | | Location of the | Implementation | Impl | ementa | tion Sta | age ⁽¹⁾ | Relevant |
|-------------|--------------------------------------------------------------------------------------------------------------------------------------------------------------------------------------------------------------------------------------------------------------------------------------------------------------------------------------------------------------------------------------------------------|--------------------|-----------------|------|--------|----------|--------------------|---------------------------------------------------------------|
| EIA Ref. | Recommeded Mitigation Measures | Measures Agent | | Des | С | 0 | Dec | Legislation and Guidelines |
| Air Quality | Impact (Construction Phase) | | | | | | | |
| 4.7.1 | Hourly watering with intensity of 0.0455 L/m ² (tentatively) on the active construction area so as to achieve a dust removal efficiency of 87.5%. | Active works areas | CEDD/Contractor | | ~ | | | EIAO-TM, AQOs |
| 4.7.2 | To minimize the dust impact to the surrounding ASRs, dust suppression measures stipulated in the Air Pollution Control (Construction Dust) Regulation should be incorporated to control dust emission from the site. Major control measures relevant to this Project are listed below, and they are recommended to be included in relevant contract documents. | All works areas | CEDD/Contractor | | ~ | | | Air Pollution Control (Construction Dust) Regulation |
| | Any excavated or stockpile of dusty material should be covered entirely by impervious sheeting or sprayed with water to maintain the entire surface wet and then removed or backfilled or reinstated where practicable within 24 hours of the excavation or unloading; | | | | | | | |
| | Any dusty material remaining after a stockpile is removed should be wetted with water and cleared from the surface of roads; | | | | | | | |
| | A stockpile of dusty material should not extend beyond the pedestrian barriers, fencing or traffic cones; | | | | | | | |
| | - The load of dusty materials on a vehicles leaving a construction site should be covered entirely by impervious sheeting to ensure that the dusty materials do not leak form the vehicle; | | | | | | | |

| | | Location of the | Implementation | Impl | ementa | tion Sta | age ⁽¹⁾ | Relevant |
|----------|------------------------------------------------------------------------------------------------------------------------------------------------------------------------------------------------------------------------------------------------------------------------------------------------------------------------------------------------------------------------------------------|-----------------|----------------|------|--------|----------|--------------------|-------------------------------|
| EIA Ref. | Recommeded Mitigation Measures | Measures | Agent | Des | С | 0 | Dec | Legislation and Guidelines |
| | Where practicable, vehicles washing facilities including a high pressure water jet should be provided at every discernible or designated vehicle exit point. The area where vehicle washing takes place and the road section between the washing facilities and the exit point should be paved with concrete, bituminous materials or hardcores; | | | | | | | |
| | - When there are open excavation and reinstatement works, hoarding of not less than 2.4m high should be provided as far as practicable along the site boundary with provision for public crossing. Good site practice shall also be adopted by the Contractor to ensure the conditions of the hoardings are properly maintained throughout the construction period; | | | | | | | |
| | The portion of any road leading only to construction site that is within 30m of a vehicle entrance or exit should be kept clear of dusty materials; | | | | | | | |
| | Surfaces where any pneumatic or power-driven drilling, cutting, polishing or other mechanical breaking operation takes place should be sprayed with water or a dust suppression chemical continuously; | | | | | | | |
| | Any area that involves demolition activities should be sprayed with water or a dust suppression chemical immediately prior to, during and immediately after the activities so as to maintain the entire surface wet; | | | | | | | |
| | - Where a scaffolding is erected around the perimeter of a building under construction, effective dust screens, sheeting or netting should be provided to enclose the scaffolding from the ground floor level of the building, or a canopy should be provided from the first floor level up to the highest level of the scaffolding; | | | | | | | |
| | Any skip hoist for material transport should be totally enclosed by impervious sheeting; | | | | | | | |
| | Every stock of more than 20 bags of cement or dry pulverised fuel ash (PFA) should be covered entirely by impervious sheeting or placed in an area sheltered on the top and the three sides; | | | | | | | |

| | Recommeded Mitigation Massures | Location of the | Implementation | Imple | ementa | Relevant | | |
|-------------|-----------------------------------------------------------------------------------------------------------------------------------------------------------------------------------------------------------------------------------------------------------------------------------------------------------------------------------------------------------|-----------------|-----------------|-------|--------|----------|-----|-------------------------------|
| N/A | Recommeded Mitigation Measures | Measures | Agent | Des | С | 0 | Dec | Legislation and Guidelines |
| | - Cement or dry PFA delivered in bulk should be stored in a closed silo fitted with an audible high level alarm which is interlocked with the material filling line and no overfilling is allowed; and | | | | | | | |
| | - Exposed earth should be properly treated by compaction, turfing, hydroseeding, vegetation planting or sealing with latex, vinyl, bitumen, shortcrete or other suitable surface stabiliser within six months after the last construction activity on the construction site or part of the construction site where the exposed earth lies. | | | | | | | |
| Air Quality | Impact (Operational Phase) | | | 1 1 | | | | |
| N/A | N/A | N/A | N/A | | | | | N/A |
| Noise Impa | act (Construction Phase) | · | | | | • | | · |
| | <u>Adoption of Quiet PMEs</u> To reduce the noise impacts at the affected NSRs during normal daytime working hours, mitigation measures such as adopting quiet PME and construction noise barriers are recommended. | All works areas | CEDD/Contractor | | ~ | | | EIAO-TM |
| | <u>Construction Noise Barriers</u> To alleviate the construction noise impact on the affected NSRs, construction noise barriers or enclosures would be erected to provide screening from the construction plant. | | | | | | | |
| Noise Impa | act (Operational Phase) | | | | | | | · |
| 5.8.5 | Direct mitigation measures in the form of Vertical Noise Barriers, Cantilevered Noise Barriers, Semi-Enclosures and Full Enclosures are proposed on the Project Roads such that the noise level would be reduced to fulfil the EIAO requirements for RIW sites at: | Project roads | CEDD/Contractor | | | ✓ | | EIAO-TM |
| | Sau Mau Ping Road and Lin Tak Road, J/O Clear Water Bay Road and On Sau Road and New Clear Water Bay Road and Shun Lee Tsuen Road | | | | | | | |

| | | Location of the | Implementation | Imp | ementa | tion Sta | age ⁽¹⁾ | Relevant |
|-----------|----------------------------------------------------------------------------------------------------------------------------------------------------------------------------------------------------------------------------------------------------------------------------------------------------------------------------------------------------------------------------------------------------------------------------------------------------------------------------------------------------------------------------------------------|-----------------|-----------------|-----|--------|----------|--------------------|-------------------------------|
| EIA Ref. | Recommeded Mitigation Measures | Measures | Agent | Des | С | 0 | Dec | Legislation and Guidelines |
| | • | | | | | | | |
| Water Qua | lity Impact (Construction Phase) | | | | | | | |
| 6.9.1 - | Construction Site Run-off and General Construction Activities | All works areas | CEDD/Contractor | | ~ | | | ProPECC PN 1/94 |
| 6.9.13 | Boring and Drilling Water | | | | | | | Construction Site Drainage |
| | • Water used in ground boring and drilling for site investigation or rock / soil anchoring should as far as practicable be re-circulated after sedimentation. When there is a need for final disposal, the wastewater should be discharged into storm drains via silt removal facilities. | | | | | | | TM-DSS Water Pollution |
| | Wheel Washing Water | | | | | | | Control Ordinance |
| | • All vehicles and plant should be cleaned before they leave a construction site to minimize the deposition of earth, mud, debris on roads. A wheel washing bay should be provided at every site exit if practicable and wash-water should have sand and silt settled out or removed before discharging into storm drains. The section of construction road between the wheel washing bay and the public road should be paved with backfill to reduce vehicle tracking of soil and to prevent site run-off from entering public road drains. | | | | | | | |
| | Rubbish and Litter | | | | | | | |
| | • Good site practices should be adopted to remove rubbish and litter from construction sites so as to prevent the rubbish and litter from spreading from the site area. It is recommended to clean the construction sites on a regular basis. | | | | | | | |
| | Construction Site Run-off | | | | | | | |
| | • The site practices outlined in ProPECC PN 1/94 "Construction Site Drainage" should be followed as far as practicable to minimise surface run-off and the chance of erosion. The following measures are recommended to protect water quality and sensitive uses of the coastal area, and when properly implemented should be sufficient to adequately control site discharges so as to avoid water quality impact. | | | | | | | |
| | Surface run-off from construction sites should be discharged into storm drains via adequately designed sand/silt removal facilities | | | | | | | |

| | | Location of the | Implementation | Impl | ementa | tion Sta | age ⁽¹⁾ | Relevant |
|----------|---------------------------------------------------------------------------------------------------------------------------------------------------------------------------------------------------------------------------------------------------------------------------------------------------------------------------------------------------------------------------------------------------------------------------------------------------------------------------------------------------------------------------------------------------------------------------------------------------------------------------------------------------------------------------------------------------------------------------------------------------------------------------|-----------------|----------------|------|--------|----------|--------------------|-------------------------------|
| EIA Ref. | Recommeded Mitigation Measures | Measures | Agent | Des | С | 0 | Dec | Legislation and Guidelines |
| | such as sand traps, silt traps and sedimentation basins. Channels or earth bunds or sand bag barriers should be provided on site to properly direct stormwater to such silt removal facilities. Perimeter channels at site boundaries should be provided on site boundaries where necessary to intercept storm run-off from outside the site so that it will not wash across the site. Catchpits and perimeter channels should be constructed in advance of site formation works and earthworks. | | | | | | | |
| | • Silt removal facilities, channels and manholes should be maintained and the deposited silt and grit should be removed regularly, at the onset of and after each rainstorm to prevent local flooding. Any practical options for the diversion and re-alignment of drainage should comply with both engineering and environmental requirements in order to provide adequate hydraulic capacity of all drains. Minimum distance of 100m should be maintained between the discharge points of construction site run-off and the existing saltwater intakes. No effluent will be discharged into typhoon shelter. | | | | | | | |
| | Construction works should be programmed to minimize soil excavation works in rainy seasons (April to September). If excavation in soil cannot be avoided in these months or at any time of year when rainstorms are likely, for the purpose of preventing soil erosion, temporary exposed slope surfaces should be covered e.g. by tarpaulin, and temporary access roads should be protected by crushed stone or gravel, as excavation proceeds. Intercepting channels should be provided (e.g. along the crest / edge of excavation) to prevent storm runoff from washing across exposed soil surfaces. Arrangements should always be in place in such a way that adequate surface protection measures can be safely carried out well before the arrival of a rainstorm. | | | | | | | |
| | • Earthworks final surfaces should be well compacted and the subsequent permanent work or surface protection should be carried out immediately after the final surfaces are formed to prevent erosion caused by rainstorms. Appropriate drainage like intercepting channels should be provided where necessary. | | | | | | | |
| | Measures should be taken to minimize the ingress of rainwater into trenches. If excavation of trenches in wet seasons is necessary, they should be dug and backfilled in short sections. Rainwater | | | | | | | |

| | | Location of the | Implementation | Impl | ementa | tion Sta | age ⁽¹⁾ | Relevant |
|--------------------|------------------------------------------------------------------------------------------------------------------------------------------------------------------------------------------------------------------------------------------------------------------------------------------------------------------------------------------------------------------------------------------------------------------------------------------------------------------------------------------------------------------------------------------------------------------------------------------------------------------------------------------------------------------------------------------------------------------------------------------------------------------------------------------------------------------------------------------------------------------------------------------------------------------------------------|-----------------|-----------------|------|--------|----------|--------------------|-------------------------------------------------------------------|
| EIA Ref. | Recommeded Mitigation Measures | Measures | Agent | Des | С | 0 | Dec | Legislation and Guidelines |
| | pumped out from trenches or foundation excavations should be discharged into storm drains via silt removal facilities. Construction materials (e.g. aggregates, sand and fill material) on sites should be covered with tarpaulin or similar fabric during rainstorms. Manholes (including newly constructed ones) should always be adequately covered and temporarily sealed so as to prevent silt, construction materials or debris from getting into the drainage system, and to prevent storm run-off from getting into foul sewers. Discharge of surface run-off into foul sewers must always be prevented in order not to unduly overload the foul sewerage system. Good site practices should be adopted to remove rubbish and litter | | | | | | | |
| | from construction sites so as to prevent the rubbish and litter from spreading from the site area. It is recommended to clean the construction sites on a regular basis. Site Effluent | | | | | | | |
| | There is a need to apply to EPD for a discharge licence for discharge of effluent from the construction site under the WPCO. The discharge quality must meet the requirements specified in the discharge licence. All the runoff and wastewater generated from the works areas should be treated so that it satisfies all the standards listed in the TM-DSS. The beneficial uses of the treated effluent for other on-site activities such as dust suppression, wheel washing and general cleaning etc., can minimise water consumption and reduce the effluent discharge volume. If monitoring of the treated effluent quality from the works areas is required during the construction phase of the Project, the monitoring should be carried out in accordance with the relevant WPCO licence which is under the ambit of regional office (RO) of EPD. | | | | | | | |
| 6.9.14 - 6.9.16 | <u>Accidental Spillage and Potential Contamination of Surface Water and</u> <u>Groundwater</u> Contractor must register as a chemical waste producer if chemical wastes would be produced from the construction activities. The Waste Disposal Ordinance (Cap 354) and its subsidiary regulations | All works areas | CEDD/Contractor | | ✓ | | | Waste Disposal Ordinance Waste Disposal (Chemical Waste) |

| | | Location of the | Implementation | Impl | ementa | tion Sta | age ⁽¹⁾ | Relevant |
|----------|------------------------------------------------------------------------------------------------------------------------------------------------------------------------------------------------------------------------------------------------------------------------------------------------------------------------------------------------------------------------------------------------------------------------------------------------------------------------------------------------------|-----------------|-----------------|------|--------|----------|--------------------|------------------------------------------------------------------------------------------------|
| EIA Ref. | Recommeded Mitigation Measures | Measures | Agent | Des | С | ο | Dec | Legislation and Guidelines |
| | in particular the Waste Disposal (Chemical Waste) (General) Regulation, should be observed and complied with for control of chemical wastes. | | | | | | | (General) Regulation |
| | Any service shop and maintenance facilities should be located on hard standings within a bunded area, and sumps and oil interceptors should be provided. Maintenance of vehicles and equipment involving activities with potential for leakage and spillage should only be undertaken within the areas appropriately equipped to control these discharges. | | | | | | | The Code of Practice on the Packaging, Labelling and Storage of Chemical Wastes |
| | • Disposal of chemical wastes should be carried out in compliance with the Waste Disposal Ordinance. The Code of Practice on the Packaging, Labelling and Storage of Chemical Wastes published under the Waste Disposal Ordinance details the requirements to deal with chemical wastes. General requirements are given as follows: | | | | | | | |
| | Suitable containers should be used to hold the chemical wastes to avoid leakage or spillage during storage, handling and transport; | | | | | | | |
| | Chemical waste containers should be suitably labelled, to notify and warn the personnel who are handling the wastes, to avoid accidents; and | | | | | | | |
| | Storage area should be selected at a safe location on site and adequate space should be allocated to the storage area. | | | | | | | |
| 6.9.17 - | Sewage Effluent from Construction Workforce | All works areas | CEDD/Contractor | | ✓ | | | Water Pollution |
| 6.9.18 | • The construction workforce on site will generate sewage. It is recommended to provide sufficient chemical toilets in the works areas. A licensed waste collector should be deployed to clean the chemical toilets on a regular basis. | | | | | | | Control Ordinance |
| | Notices should be posted at conspicuous locations to remind the workers not to discharge any sewage or wastewater into the surrounding environment. Regular environmental audit of the construction site will provide an effective control of any malpractices and can encourage continual improvement of environmental performance on site. It is anticipated that sewage generation during the construction phase of the project would not cause water | | | | | | | |

| | | Location of the | Implementation | Impl | ementa | tion Sta | age ⁽¹⁾ | Relevant | |
|--------------------|-----------------------------------------------------------------------------------------------------------------------------------------------------------------------------------------------------------------------------------------------------------------------------------------------------------------------------------------------------------------------------------------------------------------------------------------------------------------|-----------------|-----------------|------|--------|----------|--------------------|--------------------------------------|--|
| EIA Ref. | Recommeded Mitigation Measures | Measures | Agent | Des | С | 0 | Dec | Legislation and Guidelines | |
| | pollution problem after undertaking all required measures. | | | | | | | | |
| 6.9.19 | <u>Construction Works in Close Proximity of Inland Waters</u> The practices outlined in ETWB TC (Works) No. 5/2005 "Protection of natural streams/rivers from adverse impacts arising from construction works" should also be adopted where applicable to minimize the water quality impacts upon any natural streams or surface water systems. Relevant mitigation measures from the ETWB TC (Works) No. 5/2005 are listed below: | All works areas | CEDD/Contractor | | * | | | Water Pollution Control Ordinance | |
| | Construction works close to the inland waters should be carried out in dry season as far as practicable where the flow in the surface channel or stream is low. | | | | | | | | |
| | The use of less or smaller construction plants may be specified in areas close to the water courses to reduce the disturbance to the surface water. | | | | | | | | |
| | Temporary storage of materials (e.g. equipment, chemicals and fuel) and temporary stockpile of construction materials should be located well away from any water courses during carrying out of the construction works. | | | | | | | | |
| | Stockpiling of construction materials and dusty materials should be covered and located away from any water courses. | | | | | | | | |
| | Construction debris and spoil should be covered up and/or disposed of as soon as possible to avoid being washed into the nearby water receivers. | | | | | | | | |
| | Proper shoring may need to be erected in order to prevent soil or mud from slipping into the watercourses. | | | | | | | | |
| Water Qual | ity Impact (Operational Phase) | - | - | - | - | - | - | | |
| 6.9.20 - 6.9.23 | Best Management Practices (BMPs) to reduce storm water and non-point source pollution have been proposed for the RIW as follows: | All works areas | CEDD/HyD | ~ | | ~ | | Water Pollution Control Ordinance | |
| | Design Measures | | | | | | | | |
| | • Exposed surface shall be avoided within the RIW sites to minimize soil erosion. The development site shall be either hard paved or | | | | | | | | |

| | | Location of the | Implementation | Impl | ementa | tation Stage ⁽¹⁾ | | Relevant |
|------------------|-----------------------------------------------------------------------------------------------------------------------------------------------------------------------------------------------------------------------------------------------------------------------------------------------------------------------------------------------------------------------------------------------------------------------------------------------------------------------------------------------------------|-----------------|-----------------|------|--------|-----------------------------|-----|--------------------------------------------------------------------------------|
| EIA Ref. | Recommeded Mitigation Measures | Measures | Agent | Des | С | 0 | Dec | Legislation and Guidelines |
| | covered by landscaping area where appropriate. The streams and channelized nullahs near the RIW sites will be retained to maintain the original flow path. The drainage system will be designed to avoid flooding. Green areas / tree / shrub planting etc. will be introduced along roadside amenity strips and central dividers as far as possible, which can help to reduce soil erosion. Evergreen trees species, which in general generate relatively | | | | | | | |
| | smaller amount of fallen leaves, should be selected where possible. Devices/ Facilities to Control Pollution | | | | | | | |
| | Screening facilities such as standard gully grating and trash grille, with spacing which is capable of screening off large substances such as fallen leaves and rubbish should be provided at the inlet of drainage system. | | | | | | | |
| | • Road gullies with standard design and silt traps and oil interceptors should be incorporated during the detailed design to remove particles present in stormwater runoff, where appropriate. | | | | | | | |
| | Administrative Measures | | | | | | | |
| | Good management measures such as regular cleaning and sweeping of road surface/ open areas are suggested. The road surface/ open area cleaning should also be carried out prior to occurrence rainstorm. | | | | | | | |
| | • Manholes, as well as stormwater gullies, ditches provided at the Project sites should be regularly inspected and cleaned (e.g. monthly). Additional inspection and cleansing should be carried out before forecast heavy rainfall. | | | | | | | |
| Waste Man | agement Implication (Construction Phase) | | • | | | | | |
| 7.6.1 – 7.6.3 | <u>Good Site Practices</u> Appropriate waste handling, transportation and disposal methods for all waste arising generated during the construction works for the Project should be implemented to ensure that construction wastes do not enter the nearby streams or drainage channel. It is anticipated that adverse impacts would not arise on the | All works areas | CEDD/Contractor | | ~ | | | Waste Disposal Ordinance DEVB TCW No. 6/2010, ETWB TCW No. 19/2005 |

| | | Location of the Implementa | Implementation | Impl | ementa | age ⁽¹⁾ | | |
|------------------|-----------------------------------------------------------------------------------------------------------------------------------------------------------------------------------------------------------------------------------------------------------------------------------------------------------------------------------------------------------------------------------------|----------------------------|-----------------|------|--------|--------------------|-----|-------------------------------|
| EIA Ref. | Recommeded Mitigation Measures | Measures | Agent | Des | С | 0 | Dec | Legislation and Guidelines |
| | construction site, provided that good site practices are strictly followed. Recommendations for good site practices during the construction activities include: | | | | | | | |
| | Nomination of approved personnel, such as a site manager, to be responsible for good site practices, and making arrangements for collection of all wastes generated at the site and effective disposal to an appropriate facility. | | | | | | | |
| | Training of site personnel in proper waste management and chemical waste handling procedures. | | | | | | | |
| | Provision of sufficient waste reception/ disposal points, of a suitable vermin-proof design that minimises windblown litter. | | | | | | | |
| | Arrangement for regular collection of waste for transport off- site and final disposal. | | | | | | | |
| | Appropriate measures to minimise windblown litter and dust during transportation of waste by either covering trucks or by transporting wastes in enclosed containers. | | | | | | | |
| | Regular cleaning and maintenance programme for drainage systems, sumps and oil interceptors. | | | | | | | |
| | A recording system for the amount of wastes generated, recycled and disposed (including the disposal sites) should be proposed. | | | | | | | |
| | - A Waste Management Plan should be prepared and should be submitted to the Engineer for approval. One may make reference to <i>ETWB TCW No. 19/2005</i> for details. | | | | | | | |
| | • In order to monitor the disposal of C&D materials at landfills and public filling areas, as appropriate, and to control fly tipping, a trip- ticket system should be included as one of the contractual requirements to be implemented by an Environmental Team undertaking the Environmental Monitoring and Audit work. One may take reference to DEVB TCW No.6/2010 for details. | | | | | | | |
| 7.6.4 – 7.6.5 | Waste Reduction Measures Good management and control of construction site activities/ | All works areas | CEDD/Contractor | ~ | ~ | | | Waste Disposal Ordinance |

| | | Location of the | Implementation | Impl | ementa | tion Sta | age ⁽¹⁾ | Relevant |
|------------------|---------------------------------------------------------------------------------------------------------------------------------------------------------------------------------------------------------------------------------------------------|-----------------|-----------------|------|--------|----------|--------------------|-------------------------------|
| EIA Ref. | Recommeded Mitigation Measures | Measures | Agent | Des | С | 0 | Dec | Legislation and Guidelines |
| | processes can minimise the generation of waste. Waste reduction is best achieved at the planning and design stage, as well as by ensuring the implementation of good site practices. Recommendations to achieve waste reduction include: | | | | | | | ETWB TCW No. 19/2005 |
| | - Segregate and store different types of construction related waste in different containers, skips or stockpiles to enhance reuse or recycling of materials and their proper disposal. | | | | | | | |
| | Provide separate labelled bins to segregate recyclable waste such as aluminium cans from other general refuse generated by the work force, and to encourage collection by individual collectors. | | | | | | | |
| | Any unused chemicals or those with remaining functional capacity shall be recycled. | | | | | | | |
| | Maximising the use of reusable steel formwork to reduce the amount of C&D materials. | | | | | | | |
| | Prior to disposal of C&D waste, it is recommended that wood, steel and other metals shall be separated for re-use and / or recycling to minimise the quantity of waste to be disposed of to landfill. | | | | | | | |
| | - Adopt proper storage and site practices to minimise the potential for damage to, or contamination of, construction materials. | | | | | | | |
| | - Plan the delivery and stock of construction materials carefully to minimise the amount of waste generated. | | | | | | | |
| | Minimize over ordering of concrete, mortars and cement grout by doing careful check before ordering. | | | | | | | |
| | In addition to the above measures, other specific mitigation measures are recommended below to minimise environmental impacts during handling, transportation and disposal of wastes. | | | | | | | |
| 7.6.6 – 7.6.8 | Construction and Demolition Materials | All works areas | CEDD/Contractor | | ~ | | | Waste Disposal Ordinance |
| | The C&D materials generated from site clearance, demolition of existing roads, slope excavation works, and construction of new | | | | | | | Waste Disposal |

| | | Location of the | Implementation | Impl | ementa | tion Sta | age ⁽¹⁾ | Relevant |
|----------|---------------------------------------------------------------------------------------------------------------------------------------------------------------------------------------------------------------------------------------------------------------------------------------------------------------------------------------------------------------------------------------------------------------------------------------------------------------------------------------------------------------------------------------------------------------------|-----------------|----------------|------|--------|----------|--------------------|------------------------------------------------------------------------------------------------------------------|
| EIA Ref. | Recommeded Mitigation Measures | Measures | Agent | Des | С | 0 | Dec | Legislation and Guidelines |
| | roads, retaining wall and piling works should be sorted on-site into inert C&D materials (that is, public fill) and C&D waste. To minimise the impact resulting from collection and transportation of C&D | | | | | | | (Chemical Waste) (General) Regulation |
| | materials as far as practicable. C&D waste, such as wood, plastic, steel and other metals should be reused or recycled and, as a last resort, disposed to landfill. A suitable area should be designated within the site for temporary stockpiling of C&D materials and to facilitate the sorting process. Within the stockpile areas, the following measures should be taken to control potential environmental impacts or nuisance: | | | | | | | Public Health and Municipal Services Ordinance (Cap. 132) - Public Cleansing and Prevention of |
| | Waste such as soil should be handled and stored well to ensure secure containment; | | | | | | | Nuisances Regulation |
| | - Covering material during heavy rainfall; | | | | | | | Land |
| | Stockpiling area should be provided with covers and water spraying system to prevent materials from wind-blown or being washed away; | | | | | | | (Miscellaneous Provisions) Ordinance |
| | - Locating stockpiles to minimise potential visual impacts; and | | | | | | | Code of Practice on the Packaging, |
| | - Minimising land intake of stockpile areas as far as possible. | | | | | | | Labelling and |
| | General Refuse | | | | | | | Storage of Chemical Wastes |
| | General refuse should be stored in enclosed bins or compaction units separate from C&D materials. A reputable waste collector should be employed by the contractor to remove general refuse from the site, separately from C&D materials. An enclosed and covered area is preferred to reduce the occurrence of 'wind blown' light material. | | | | | | | Packaging, Labelling and Storage of Chemical Wastes |
| | Chemical Wastes | | | | | | | |
| | If chemical wastes were to be produced at the construction site, the Contractor would be required to register with the EPD as a Chemical Waste Producer, and to follow the guidelines stated in the Code of Practice on the Packaging, Labelling and Storage of Chemical Wastes. Good quality containers compatible with the chemical wastes should be used, and incompatible chemicals should be stored separately. Appropriate labels should be securely attached on each chemical waste container indicating the | | | | | | | |

| | | Location of the | Implementation | Impl | ementa | tion Sta | age ⁽¹⁾ | Relevant |
|-------------------|------------------------------------------------------------------------------------------------------------------------------------------------------------------------------------------------------------------------------------------------------------------------------------------------------------------------------------------------------------------------------------------------------------------------------------------------------------------------------------------------------------------------------------------------------------------------------------------------------------------------------------------------------------------------------------------------------------------------------------------------------------------------------------------|-----------------|-----------------|------|--------|----------|--------------------|-------------------------------|
| EIA Ref. | Recommeded Mitigation Measures | Measures | Agent | Des | С | 0 | Dec | Legislation and Guidelines |
| | corresponding chemical characteristics of the waste such as explosive, flammable, oxidizing, irritant, toxic, harmful, corrosive, etc. The Contractor shall use a licensed collector to transport the chemical wastes. The licensed collector shall deliver the waste to the Chemical Waste Treatment Centre at Tsing Yi, or other licensed facility, in accordance with the Waste Disposal (Chemical Waste) (General) Regulation. | | | | | | | |
| Waste Mar | nagement Implication (Operational Phase) | | | | | | | |
| N/A | N/A | N/A | N/A | | | | | |
| Land Cont | amination (Construction Phase) | | | | | | | |
| N/A | N/A | N/A | N/A | | | | | |
| Land Cont | amination (Operational Phase) | · | | | | • | | · |
| N/A | N/A | N/A | N/A | | | | | |
| Ecological | Impact (Terrestrial) (Construction Phase) | · | | | | • | | · |
| 9.13.2- 9.13.5 | Measures to Avoid/ Minimize Impacts to Flora Species of Conservation Importance | All works areas | CEDD/Contractor | | ~ | | | EIAO-TM |
| | • Within the Project Site boundary, two flora species of conservation importance (Incense Tree and Luofushan Joint-fir) would be subject to direct impacts. A detailed vegetation survey should be conducted by a qualified ecologist / botanist within the Project Site boundary. | | | | | | | |
| | A Transplantation Proposal should be prepared by a qualified ecologist / botanist with detailed findings of the vegetation survey (i.e. number and locations of the affected individuals, assessment of the suitability and / or practicality of the transplantation) and locations of receptor site(s), transplantation methodology, implementation programme of transplantation, post-transplantation monitoring and maintenance programme. The proposal should be submitted to and approved by AFCD prior to commencement of any works (including ground investigation. The approved transplantation works should be supervised by a qualified botanist / horticulturist / Certified Arborist with relevant experience in | | | | | | | |
| | transplanting flora species of conservation importance. After transplantation, a 3-year monitoring and maintenance programme | | | | | | | |

| | | Location of the | Implementation | Impl | ementa | tion St | age ⁽¹⁾ | Relevant |
|-------------------|----------------------------------------------------------------------------------------------------------------------------------------------------------------------------------------------------------------------------------------------------------------------------------------------------------------------------------------------------------------------------------------------------------------------------------------------------------------------------------------------------------------------------------------------------------------------------------------------------------------------------------------------------------------------------------------------------|-----------------|-----------------|------|--------|---------|--------------------|-------------------------------|
| EIA Ref. | Recommeded Mitigation Measures | Measures | Agent | Des | С | 0 | Dec | Legislation and Guidelines |
| | of the transplanted species should be conducted to ensure the establishment of the transplanted trees. Hoarding or fencing should be erected around the works areas during the construction phase to restrict access, to adjacent habitats supporting flora species of conservation importance, by site workers and to reduce human disturbance. | | | | | | | |
| 9.13.6- 9.13.8 | Measures to Avoid/ Minimize Habitat Loss to Woodland and Plantation Habitat loss could be avoided in the first instance by retaining existing vegetation wherever possible, particularly mature and semi-mature trees present within the works areas. Any trees retained should be adequately protected during construction phase to promote their health and longevity. Areas which would be temporarily affected by construction activities (i.e. slope works) should be reinstated after completing the construction works. Hoarding or fencing should be erected around the works areas during construction phase to restrict access to natural habitats | All works areas | CEDD/Contractor | × | ~ | | | EIAO-TM |
| 9.13.9- | adjacent to works areas by site workers. Measures to Minimise Disturbance from Construction Activities | All works areas | CEDD/Contractor | | | | | EIAO-TM |
| 9.13.12 | Construction dust should be suppressed to avoid and minimize the dust covering leaves of plants that would affect their photosynthesis, and thus their health and growth: | All WORS aleas | CEDE/Contractor | | V | | | |
| | - Regular spraying of haul roads. | | | | | | | |
| | - Proper storage of construction materials. | | | | | | | |
| | Covering trucks or transporting wastes in enclosed containers to minimize windblown litter and dust during transportation of waste. | | | | | | | |
| | • Noise impact during construction phase should be avoided and minimized to reduce the disturbance to the habitats adjacent to the works areas: | | | | | | | |
| | Machines and plant (e.g. trucks) that may be in intermittent use should be shut down between work periods or should be throttled down to a minimum. | | | | | | | |
| | - Machines and plants known to emit strong directional noise | | | | | | | |

| | | Location of the | Implementation | Impl | ementa | tion Sta | age ⁽¹⁾ | Relevant |
|------------|-------------------------------------------------------------------------------------------------------------------------------------------------------------------------------------------------------------------------------------------------------------------------------------------------------------------------------------------------------------------|-----------------|-----------------|------|--------|----------|--------------------|-------------------------------|
| EIA Ref. | Recommeded Mitigation Measures | Measures | Agent | Des | С | 0 | Dec | Legislation and Guidelines |
| | should, wherever possible, be orientated so that the noise is directed away from the nearby habitats. | | | | | | | |
| | Material stockpiles and other structures should be effectively utilized, wherever practicable, in screening noise from on-site construction activities. | | | | | | | |
| | - Using Quiet Mechanical Plant (QMP) to limit noise emissions at source. | | | | | | | |
| | - QMP and other machines and plants (e.g. air compressors, concrete pumps) should be covered by noise enclosure to further reduce noise impact. | | | | | | | |
| | • Through night-time lighting control during construction phase, glare disturbance to wildlife would be controlled. | | | | | | | |
| 9.13.13 | Measures to Minimise Pollution to Watercourses | All works areas | CEDD/Contractor | | ~ | | | EIAO-TM |
| | • Good site practices should be adopted to avoid any pollution from entering the watercourses. Practices to minimize surface runoff and to reduce suspended solid levels should be undertaken. | | | | | | | |
| | Drainage arrangements should include sediment traps to collect and control construction run-off. | | | | | | | |
| | - All works and storage area should be restricted to the site boundary. | | | | | | | |
| | - General refuse and construction wastes should be collected and disposed of in a timely and appropriate manner. | | | | | | | |
| | Regular check of the construction boundary to avoid unmitigated impacts imposed on nearby watercourse. | | | | | | | |
| Ecological | Impact (Terrestrial) (Operational Phase) | 1 | | | | 1 | 1 | 1 |
| 9.13.14 | Measures to Minimize Impacts from Noise Barriers | All works areas | CEDD/Contractor | | | ~ | | EIAO-TM |
| | During the operational phase, the road networks and associated noise barriers may result in bird collision and mortality. Mitigation measures such as use of tinted materials and superimposing dark patterns or strips on the barrier, as per EPD / Highways Department requirements would be employed to minimise incidents | | | | | | | |

| | | Location of the | Implementation | Imp | lementa | ation Sta | age ⁽¹⁾ | Relevant |
|----------------------------|--------------------------------------------------------------------------------------------------------------------------------------------------------------------------------------------------------------------------------------------------------|-----------------|--------------------------------------------|----------|---------|-----------|--------------------|----------------------------------------------------------------------|
| EIA Ref. | Recommeded Mitigation Measures | Measures | Agent | Des | С | 0 | Dec | Legislation and Guidelines |
| | of mortality from collision. | | | | | | | |
| Landscape | e and Visual (Construction Phase) | | | | | | | |
| 10.10.4 (Table 10.9) | All existing trees to be retained shall be carefully protected during construction. | All works areas | CEDD/Contractor | ~ | ~ | | | DEVB TC (W) No.10/2013 |
| 10.10.4 (Table 10.9) | Tree Transplantation Detailed transplanting proposal will be submitted to relevant government departments for approval in accordance with ETWB TCW No. 29/2004, DEVB TC (W) No.7/2015 and " Guidelines on Tree Transplanting ", | All works areas | CEDD/Contractor | * | ~ | | | ETWB TCW No. 29/2004 DEVB TC (W) No.7/2015 Guidelines on |
| | GLTMS of DEVB. | | | | | | | Tree Transplanting, GLTMS of DEVB |
| 10.10.4 (Table 10.9) | Erection of decorative screen hoarding for reducing visual impacts | All works areas | CEDD/Contractor | | ~ | | | EIAO-TM |
| 10.10.4 (Table 10.9) | Measures to avoid / minimize impacts to flora species of conservation importance. | All works areas | CEDD/Contractor | ~ | ~ | | | EIAO-TM |
| Landscape | e and Visual (Operational Phase) | | | | | | | I |
| 10.10.4 (Table | Compensatory tree planting for loss of existing trees (Compensation for loss of road side amenity) | All works areas | Design and Construction Stage - CEDD | v | ~ | ~ | | DEVB TC (W) No.7/2015 |
| 10.10) | | | Operational Stage – HyD/LCSD | | | | | GEO publication No. 1/2011 |
| 10.10.4 (Table | Compensatory woodland planting | All works areas | Design and Construction Stage - CEDD | ~ | ~ | ~ | | DEVB TC (W) No.7/2015 |
| 10.10) | | | Operational Stage – HyD/ArchSD | | | | | GEO publication No. 1/2011 |

| | | Location of the | Implementation | Imp | lementa | ation Sta | age ⁽¹⁾ | Relevant |
|-----------------------------|---------------------------------------------------------------------------------------------------------------------------------------|-----------------|--------------------------------------------------------------------------------|-----|---------|-----------|--------------------|-----------------------------------------------------------|
| EIA Ref. | Recommeded Mitigation Measures | Measures | Agent | Des | С | 0 | Dec | Legislation and Guidelines |
| 10.10.4 (Table 10.10) | Compensatory shrub mix planting | All works areas | Design and Construction Stage - CEDD Operational Stage – HyD | ~ | ~ | ~ | | DEVB TC (W) No.7/2015 GEO publication No. 1/2011 |
| 10.10.4 (Table 10.10) | Hydro-seeding planting with shrub seed mix | All works areas | Design and Construction Stage - CEDD Operational Stage – HyD | ~ | V | ~ | | DEVB TC (W) No.7/2015 GEO publication No. 1/2011 |
| 10.10.4 (Table 10.10) | Tall buffer advance screen tree / shrub / climber planting | All works areas | Design and Construction Stage - CEDD Operational Stage – HyD | V | ~ | ~ | | DEVB TC (W) No.7/2015 GEO publication No. 1/2011 |
| 10.10.4 (Table 10.10) | Planting of road verges, central divider and around structures | All works areas | Design and Construction Stage - CEDD Operational Stage – HyD, LCSD | ~ | ~ | ~ | | ETWB(W) No. 2/2004 Subject to ACABAS approval |
| 10.10.4 (Table 10.10) | Reinstate modified watercourse | All works areas | Design and Construction Stage - CEDD Operational Stage - DSD | ~ | ~ | ~ | | EIAO-TM |
| 10.10.4 (Table 10.10) | Provision of visually pleasing aesthetic treatment on noise barriers (with climbers provided if space available) and enclosures | All works areas | Design and Construction Stage - CEDD Operational Stage - HyD | ~ | ~ | ~ | | ETWB(W) No. 2/2004 Subject to ACABAS approval |
| 10.10.4 (Table 10.10) | Hard Landscape Treatment Carriageway, Structures and Roadside Furniture (for example, pleasing aesthetic finishing of retaining wall) | All works areas | Design and Construction Stage - CEDD | ~ | ~ | ~ | | ETWB(W) No. 10/2005 Subject to |

| | | Location of the | Implementation | Imp | lementa | ation St | age ⁽¹⁾ | Relevant |
|-----------------------------|---------------------------------------------------------------------------------------------------------------------------------------------------------------------------------------------------------------------------------------------------------------------------------------------------------------------------------------------------------------------------------------------------------------------------------------------------------------------------------------------------------------------------------------------------------------------------------------------------------------------------------------------------------------------------------------------------------------------------------------------------------------------------------------------------------------------------------------------------------------------------------------------------------------------------------------------------------------------------------------------------------------------------------------------------------------------------------------------------------------------------------------|------------------------------------------|---------------------------------------------------------------------------|-----|---------|----------|--------------------|-------------------------------------------------------------|
| EIA Ref. | Recommeded Mitigation Measures | Measures | Agent | Des | С | 0 | Dec | Legislation and Guidelines |
| | | | Operational Stage – HyD/LCSD/ArchSD | | | | | ACABAS approval |
| 10.10.4 (Table 10.10) | Planting of toe planters for slope enhancement | All works areas | Design and Construction Stage - CEDD Operational Stage – LCSD | ~ | ~ | ~ | | EIAO-TM GEO publication No. 1/2011 |
| 10.10.4 (Table 10.10) | Planting of berm planters/ planting strips for slope enhancement | All works areas | Design and Construction Stage - CEDD Operational Stage – HyD | V | ~ | ~ | | EIAO-TM GEO publication No. 1/2011 |
| Landfill Ga | s Hazard (Construction Phase) | · | · | | | • | • | · |
| 11.9.2 - 11.9.4 | Contractors shall note the possible presence of landfill gas in the ground (even if it is unlikely) and shall take this into account in the design, construction of the proposed works. A Safety Officer or an appropriately qualified person, trained in the use of gas detection equipment, landfill gas related hazards and the appropriate actions to take in the event of adverse circumstances, shall be present on site throughout the works, in particular, when works are undertaken below ground. The contractor shall take cognizance of the presence of surface water and leachate management system and landfill gas management systems near the proposed works area. The contractor shall take all reasonable care to avoid any damage, loss, injury, interruption or impairment of the integrity of the landfill facilities within the works limits, storage area and across road area. The contractor shall also liaise and seek EPD and their landfill contractor – Hong Kong Landfill Restoration Group Limited (HKLRG) agreement on site arrangement before carrying out the | landfill consultation zones | CEDD/Contractor | | ¥ | ¥ | | EPD's Landfill Gas Hazard Assessment Guidance Note |
| 11.9.5 - 11.9.11 | proposed work. <u>Safety Measures</u> The contractor shall be aware of, and inform all workers | Works areas within landfill consultation | CEDD/Contractor | | ~ | | | EPD's Landfill Gas Hazard |
| | accordingly, that methane and carbon dioxide is always likely to be | zones | | | | | | Assessment |

| | | Location of the | Implementation | Impl | ementa | tion Sta | age ⁽¹⁾ | Relevant |
|---------------------|---------------------------------------------------------------------------------------------------------------------------------------------------------------------------------------------------------------------------------------------------------------------------------------------------------------------------------------------------------------------------------------------------------------------------------------------------------------------------------------------------------------------------------------------------------------------------------------------------------------------------------------------------------------------------------------------------------------------------------------------------------------------------------------------------------------------------------------------------------------------------------------------------------------------------------------------------------------------------------------------------------------------------------------------------------------------------------------------------------------------------------------------------------------------------------------------------------------------------------------------------------------------------------------------------------------------------------------------------------------------------------------|------------------------------------------------------|-----------------|------|--------|----------|--------------------|----------------------------------------------------------------------------------------------------------------------|
| EIA Ref. | Recommeded Mitigation Measures | Measures | Agent | Des | С | ο | Dec | Legislation and Guidelines |
| | present in the soil voids. All personnel working on site and all visitors to the site be informed of the nearby landfill site and the possibility of landfill gas in the vicinity of the proposed works area. Safety warning notices shall be posted. No worker shall be allowed to work alone at any time inside the trenches or joint bays or near to any excavation. At least one other worker shall be available to assist in a rescue in an emergency case. Smoking and naked flames shall be strictly prohibited within the site or confined space if any. 'No Smoking' and 'No Naked Flame' notices shall be posted prominently at the site entrance and other conspicuous locations. All electrical equipment, such as motors and extension cords, shall be intrinsically safe. Adequate safely equipment shall be available at all times. This includes but is not limited to fire extinguishing equipment, breathing apparatus and personal protective equipment. In the event of working inside a confined space is required, sufficient approved resuscitation equipment, breathing apparatus and safety torches shall be available. Persons involved in or supervising such work shall be trained and practiced for the use of such equipment. A permit-to-work system for entry into confined | | | Des | | 0 | Dec | Guidance Note Labour Department's Code of Practice for Safety and Health at Work in Confined Space |
| 11.9.12- 11.9.16 | space shall be established by an approved qualified person and consistently enforced. All relevant Ordinances, Legislations, Guidelines and Codes of Practice pertaining to work in confined space must be strictly adhered to. Monitoring The works area shall be monitored periodically during construction for the presence of methane, carbon dioxide and oxygen using gas detection equipment. The gas detection equipment shall be an intrinsically safe portable instrument, appropriately calibrated and capable of measuring the following gases in the ranges indicated below: | Works areas within landfill consultation zones | CEDD/Contractor | | × | | | EPD's Landfill Gas Hazard Assessment Guidance Note |

| | | Location of the | Implementation | Impl | ementa | age ⁽¹⁾ | Relevant | |
|----------|-------------------------------------------------------------------------------------------------------------------------------------------------------------------------------------------------------------------------------------------------------|-----------------|----------------|------|--------|--------------------|----------|-------------------------------|
| EIA Ref. | Recommeded Mitigation Measures | Measures | Agent | Des | С | ο | Dec | Legislation and Guidelines |
| | Carbon dioxide 0 – 100%; and | | | | | | | |
| | – Oxygen 0 – 21%. | | | | | | | |
| | During construction, monitoring of excavations shall be undertaken as follows: | | | | | | | |
| | • For excavation deeper than 1 m, measurements shall be made: | | | | | | | |
| | At the ground surface before excavation commences; | | | | | | | |
| | Immediately before any worker enters an excavation; | | | | | | | |
| | At the beginning of each working day for the entire period the excavation remains open; and | | | | | | | |
| | Periodically through the working day whilst workers are in the excavation. | | | | | | | |
| | • For excavation between 300 mm and 1 m deep, measurements shall be made: | | | | | | | |
| | Directly after the excavation has been completed; and | | | | | | | |
| | Periodically whilst the excavation remains open. | | | | | | | |
| | • For excavation less than 300 mm, monitoring may be omitted at the discretion of the Safety Officer or other appropriate qualified person. | | | | | | | |
| | • The monitoring frequency and area to be monitored shall be set down prior to commencement of ground works either by the Safety Officer or by an appropriately qualified person. | | | | | | | |
| | • Monitoring should be undertaken by the Safety Officer or by an appropriately qualified person. The monitoring results shall be recorded and kept on site and shall be readily available at all times for inspection by the relevant authority. | | | | | | | |
| | Depending upon the results of measurements, actions will vary. Actions shall be set down by the Safety Officer or other appropriately qualified person prior to commencement of occupancy of the proposed works area. | | | | | | | |

Note:

(1) Des = Design; C = Construction; O = Operation; Dec = Decommissioning



Appendix 4.1

Action and Limit Level



Action and Limit Level

Action and Limit Level for Noise Monitoring

| | | Limit | t Level (dB(A)) | |
|-----------------------|----------------------------|-------------------------------------|-------------------------------------------------------------------------------------------------------|----------------------------------------------|
| Monitoring Station | Action Level | 0700-1900 hrs on normal weekdays | 0700-2300 hrs on holidays (including Sundays); and 1900-2300 hrs on all days ² | 2300-0700 hrs of all days ² |
| NMC01 | | 65 / 70 ¹ | | |
| NMC02 | When one | 75 | | |
| NMC03 | documented complaint is | 75 | 60 / 65 / 70 ³ | 45 / 50 / 55 ³ |
| NMC04 | received | 75 | | |
| NMC05 | | 75 | | |

Remark 1: Limit level of NMC01 - Kei Shun Special School reduce to 65 dB (A) during examination periods if any.

Remark 2: Construction noise during restricted hours is under the control of Noise Control Ordinance Limit Level to be selected based on Area Sensitivity Rating.

Remark 3: Limit Level for restricted hour monitoring shall act as reference level only. Investigation would be conducted on CNP compliance if exceedance recorded during restricted hour noise monitoring period.

Baseline Level for Noise Monitoring (For reference and calculation of Construction Noise Levels (CNLs))

| | | Baseline Level (dB(A)) | | | | |
|-----------------------|----------------------------|-------------------------------------|----------------------------------------------------------------------------------------|------------------------------|--|--|
| Monitoring Station | Action Level | 0700-1900 hrs on normal weekdays | 0700-2300 hrs on holidays (including Sundays); and 1900- 2300 hrs on all days | 2300-0700 hrs of all days | | |
| NMC01 | | 69.3 | 69.0 | 66.6 | | |
| NMC02 | When one | 72.0 | 66.3 | 68.6 | | |
| NMC03 | documented complaint is | 78.2 | 77.9 | 73.8 | | |
| NMC04 | received | 66.6 | 64.0 | 62.1 | | |
| NMC05 | | 61.8 | 59.8 | 57.9 | | |

All the Construction Noise Levels (CNLs) reported in this report were adjusted with the corresponding baseline level (i.e. Measured Leq – Baseline Leq = CNL), in order to facilitate the interpretation of the noise exceedance.



Action and Limit Level for Air Quality Monitoring

| Monitoring Locations | 1-hour TSP Level inµg/m3 | | |
|----------------------|--------------------------|-------------|--|
| | Action Level | Limit Level | |
| NCWBR_AMS-1 | 284.4 | 500.0 | |
| NCWBR_AMS-2 | 282.4 | 500.0 | |
| NCWBR_AMS-3 | 287.9 | 500.0 | |
| NCWBR_AMS-4 | 281.6 | 500.0 | |
| NCWBR_AMS-5 | 270.0 | 500.0 | |
| LTR_AMS-1 | 272.1 | 500.0 | |
| LTR_AMS-2 | 281.1 | 500.0 | |
| LTR_AMS-3 | 285.1 | 500.0 | |

Action and Limit Level for Water Monitoring

| Monitoring Station | Surfa | се рН | | ce DO g/L) | Surf Turbidit | | | ce SS g/L) |
|-----------------------|------------|------------|--------|---------------|------------------|-------|--------|---------------|
| | Action | Limit | Action | Limit | Action | Limit | Action | Limit |
| | Level | Level | Level | Level | Level | Level | Level | Level |
| E | - | - | - | - | - | - | - | - |
| | Beyond | Beyond | | | | | | |
| F | the range | the range | 5.8 | 5.5 | 24.4 | 32.7 | 17.0 | 23.8 |
| | of 6.6-8.4 | of 6.5-8.5 | | | | | | |
| Н | - | - | - | - | - | - | - | - |
| | Beyond | Beyond | | | | | | |
| I | the range | the range | 5.5 | 5.4 | 206.9 | 214.2 | 172.8 | 201.4 |
| | of 6.6-8.4 | of 6.5-8.5 | | | | | | |

*Remarks:

- The value of 1.0mg/L was taken as the value for measurement with suspended solid level of <1.0mg/L for Action and Limit level calculation.

- It is recommended that upstream monitoring station (monitoring station E and H) would be taken as control reference for exceedance investigation only. Action and limit level would not be establish using the baseline data.

- In the event that the SS and Turbidity recorded from the Control Stations (E and H) are higher than the Impact Stations (I and F) on the same day of measurement, 120% and 130% of the Control Stations' results should be referenced as the Action and Limit Levels.



Appendix 4.2

Copies of Calibration Certificates



综合試驗有限公司 SOILS & MATERIALS ENGINEERING CO., LTD. 香港新界葵涌永基路22-24號好爸爸創科大廈

香港新界 癸 浦 永基 路 2 2 - 2 4 號 好 色 色 創 杵 八 度 Good Ba Ba Hitech Building, Nos. 22-24 Wing Kei Road, Kwai Chung, New Territories, Hong Kong Tel: (852) 2873 6860 Fax: (852) 2555 7533 E-mail: smec@cigismec.com Website: www.cigismec.com



CERTIFICATE OF CALIBRATION

| Certificate No.: | 22CA0121 02-01 | | Page | 1 of 2 |
|---------------------------------|-------------------|-------------------|--------------|---------------|
| Item tested | | | | |
| Description: | Sound Level Meter | (Type 1) | Microphone | Preamp |
| Manufacturer: | B & K | | B&K | B & K |
| Type/Model No.: | 2250 | | 4950 | ZC0032 |
| Serial/Equipment No.: | 3002695 | | 2940839 | 21213 |
| Adaptors used: | - | | - | - |
| Item submitted by | | | | |
| Customer Name: | Lam Enviromental | Services Limited. | | |
| Address of Customer: | - | | | |
| Request No.: | - | | | |
| Date of receipt: | 21-Jan-2022 | | | |
| Date of test: | 26-Jan-2022 | | | |
| Reference equipment u | used in the calib | ration | | |
| Description: | Model: | Serial No. | Expiry Date: | Traceable to: |
| Multi function sound calibrator | B&K 4226 | 2288444 | 23-Aug-2022 | CIGISMEC |
| Signal generator | DS 360 | 33873 | 27-May-2022 | CEPREI |
| Ambient conditions | | | | |
| Temperature: | 22 ± 1 °C | | | |
| Relative humidity: | 55 ± 10 % | | | |
| Air pressure: | 1005 ± 5 hPa | | | |

- 1, The Sound Level Meter has been calibrated in accordance with the requirements as specified in BS 7580: Part 1: 1997 and the lab calibration procedure SMTP004-CA-152.
- The electrical tests were performed using an electrical signal substituted for the microphone which was removed and replaced by an equivalent capacitance within a tolerance of ±20%.
- The acoustic calibration was performed using an B&K 4226 sound calibrator and corrections was applied for the difference between the free-field and pressure responsess of the Sound Level Meter.

Test results


This is to certify that the Sound Level Meter conforms to BS 7580: Part 1: 1997 for the conditions under which the test was performed.

Details of the performed measurements are presented on page 2 of this certificate.

Actual Measurement data are documented on worksheets.

1 Feng Junqi

Company Chop:



Comments: The results reported in this certificate refer to the condition of the instrument on the date of calibration and carry no implication regarding the long-term stability of the instrument. The results apply to the item as received.

28-Jan-2022

Date:

© Soils & Materials Engineering Co., Ltd.

Approved Signatory:

Form No.CARP152-1/Issue 1/Rev.C/01/02/2007



綜合試驗有限公司 SOILS & MATERIALS ENGINEERING CO., LTD.

香港新界葵涌永基路22-24號好爸爸創科大廈 Good Ba Ba Hitech Building, Nos. 22-24 Wing Kei Road, Kwai Chung, New Territories, Hong Kong Tel: (852) 2873 6860 Fax: (852) 2555 7533 E-mail: smec@cigismec.com Website: www.cigismec.com



CERTIFICATE OF CALIBRATION

(Continuation Page)

Certificate No.:

22CA0121 02-01

Page

of

2

2

1, Electrical Tests

The electrical tests were performed using an equivalent capacitance substituted for the microphone. The results are given in below with test status and the estimated uncertainties. The "Pass" means the result of the test is inside the tolerances stated in the test specifications. The "-" means the result of test is outside these tolerances.

| - . | 0. http:// | Status: | Expanded Uncertanity (dB) | Coverage Factor |
|-----------------------------------------|--------------------------------------------------|---------|------------------------------|--------------------|
| Test: | Subtest: | Status: | Uncertainty (ub) | Factor |
| Self-generated noise | А | Pass | 0.3 | |
| 33 | С | Pass | 0.8 | |
| | Lin | Pass | 1.6 | |
| Linearity range for Leq | At reference range , Step 5 dB at 4 kHz | Pass | 0.3 | |
| , , , , , , , , , , , , , , , , , , , , | Reference SPL on all other ranges | Pass | 0.3 | |
| | 2 dB below upper limit of each range | Pass | 0.3 | |
| | 2 dB above lower limit of each range | Pass | 0.3 | |
| Linearity range for SPL | At reference range , Step 5 dB at 4 kHz | Pass | 0.3 | |
| Frequency weightings | Α | Pass | 0.3 | |
| . , , , , , , , , , , , , , , , , , , , | С | Pass | 0.3 | |
| | Lin | Pass | 0.3 | |
| Time weightings | Single Burst Fast | Pass | 0.3 | |
| | Single Burst Slow | Pass | 0.3 | |
| Peak response | Single 100µs rectangular pulse | Pass | 0.3 | |
| R.M.S. accuracy | Crest factor of 3 | Pass | 0.3 | |
| Time weighting I | Single burst 5 ms at 2000 Hz | Pass | 0.3 | |
| | Repeated at frequency of 100 Hz | Pass | 0.3 | |
| Time averaging | 1 ms burst duty factor 1/10 ³ at 4kHz | Pass | 0.3 | |
| 5 5 | 1 ms burst duty factor 1/10 ⁴ at 4kHz | Pass | 0.3 | |
| Pulse range | Single burst 10 ms at 4 kHz | Pass | 0.4 | |
| Sound exposure level | Single burst 10 ms at 4 kHz | Pass | 0.4 | |
| Overload indication | SPL | Pass | 0.3 | |
| | Leq | Pass | 0.4 | |

2, Acoustic tests

The complete sound level meter was calibrated on the reference range using a B&K 4226 acoustic calibrator with 1000Hz and SPL 94 dB. The sensitivity of the sound level meter was adjusted. The test result at 125 Hz and 8000 Hz are given in below with test status and the estimated uncertainties.

| Test: | Subtest | Status | Expanded Uncertanity (dB) | Coverage Factor |
|-------------------|------------------------|--------|------------------------------|--------------------|
| Acoustic response | Weighting A at 125 Hz | Pass | 0.3 | |
| • | Weighting A at 8000 Hz | Pass | 0.5 | |

3, Response to associated sound calibrator

N/A

The expanded uncertainties have been calculated in accordance with the ISO Publication "Guide to the expression of uncertainty in measurement", and gives an interval estimated to have a level of confidence of 95%. A coverage factor of 2 is assumed unless explicitly stated.

| Λ | - End - | 11 |
|-------------------|-------------|-----------------------------|
| Calibrated by: | Checked by: | Javi |
| Date: 26-Jan-2022 | Date: | Chan Yuk Yiu 28-Jan-2022 |

The standard(s) and equipment used in the calibration are traceable to national or international recognised standards and are calibrated on a schedule to maintain the required accuracy level.

© Soils & Materials Engineering Co., Ltd.

Form No.CARP152-2/Issue 1/Rev.C/01/02/2007





CERTIFICATE OF CALIBRATION

| Certificate No.: | 21CA1021 05-02 | | Page: | 1 | of | 2 |
|------------------------------------|------------------------|----------------------|--------------|---|--------|--------|
| Item tested | | | | | | |
| Description: | Acoustical Calibra | tor (Class 1) | | | | |
| Manufacturer: | Honglim Co., Ltd. | | | | | |
| Type/Model No.: | HLES-02 | | | | | |
| Serial/Equipment No.: | 2019612534 | | | | | |
| Adaptors used: | 22 | | | | | |
| Item submitted by | | | | | | |
| Curstomer: | Lam Environment | al Services Limited. | | | | |
| Address of Customer: | 25 | | | | | |
| Request No.: | | | | | | |
| Date of receipt: | 21-Oct-2021 | | | | | |
| Date of test: | 25-Oct-2021 | • | | | | |
| Reference equipment | used in the calib | ration | | | | |
| Description: | Model: | Serial No. | Expiry Date: | Т | raceab | le to: |
| Lab standard microphone | B&K 4180 | 2341427 | 04-May-2022 | S | CL | |
| Preamplifier | B&K 2673 | 2239857 | 31-May-2022 | С | EPREI | |
| Measuring amplifier | B&K 2610 | 2346941 | 01-Jun-2022 | - | EPREI | |
| Signal generator | DS 360 | 33873 | 27-May-2022 | С | EPREI | |
| Digital multi-meter | 34401A | US36087050 | 27-May-2022 | С | EPREI | |
| Audio analyzer | 8903B | GB41300350 | 28-May-2022 | С | EPREI | |
| Universal counter | 53132A | MY40003662 | 02-Jun-2022 | С | EPREI | |
| Ambient conditions | | | | | | |
| | | | | | | |
| Temperature: | 22 ± 1 °C | | | | | |
| Temperature: Relative humidity: | 22 ± 1 °C 55 ± 10 % | | | | | |

Test specifications

- 1. The Sound Calibrator has been calibrated in accordance with the requirements as specified in IEC 60942 1997 Annex B and the lab calibration procedure SMTP004-CA-156.
- 2. The calibrator was tested with its axis vertical facing downwards at the specific frequency using insert voltage technique.
- The results are rounded to the nearest 0.01 dB and 0.1 Hz and have not been corrected for variations from a reference pressure of 1013.25 hectoPascals as the maker's information indicates that the instrument is insensitive to pressure changes.

Test results

This is to certify that the sound calibrator conforms to the requirements of annex B of IEC 60942: 1997 for the conditions under which the test was performed. This does not imply that the sound calibrator meets IEC 60942 under any other conditions.

Details of the performed measurements are presented on page 2 of this certificate.



Approved Signatory:

Feng Jungi

26-Oct-2021

Company Chop:

Comments: The results reported in this certificate refer to the conditon of the instrument on the date of calibration and carry no implication regarding the long-term stability of the instrument. The results apply to the item as received.

Date:

© Soils & Materials Engineering Co., Ltd.

Form No CARP156-1/Issue 1/Rev D/01/03/2007





宿 袍 刷 齐 癸 備 水 茎 떠 2 2 - 2 4 號 好 色 色 創 杵 八 度 Good Ba Ba Hitech Building, Nos. 22-24 Wing Kei Road, Kwai Chung, New Territories, Hong Kong Tel: (852) 2873 6860 Fax: (852) 2555 7533 E-mail: smec@cigismec.com Website: www.cigismec.com



CERTIFICATE OF CALIBRATION

(Continuation Page)

Certificate No.:

21CA1021 05-02

Page:

2 of 2

1, Measured Sound Pressure Level

The output Sound Pressure Level in the calibrator head was measured at the setting and frequency shown using a calibrated laboratory standard microphone and insert voltage technique. The results are given in below with the estimated uncertainties.

| | | | (Output level in dB re 20 µPa) |
|-----------|-----------------------|----------------------|--------------------------------|
| Frequency | Output Sound Pressure | Measured Output | Estimated Expanded |
| Shown | Level Setting | Sound Pressure Level | Uncertainty |
| Hz | dB | dB | dB |
| 1000 | 94.00 | 94.02 | 0.10 |
| | | | |

2, Sound Pressure Level Stability - Short Term Fluctuations

The Short Term Fluctuations was determined by measuring the maximum and minimum of the fast weighted DC output of the B&K 2610 measuring amplifier over a 20 second time interval as required in the standard. The Short Term Fluctuation was found to be:

| At 1000 Hz | STF = 0.011 dB |
|--------------------------------|----------------|
| Estimated expanded uncertainty | 0.005 dB |

3, Actual Output Frequency

The determination of actual output frequency was made using a B&K 4180 microphone together with a B&K 2673 preamplifier connected to a B&K 2610 measuring amplifier. The AC output of the B&K 2610 was taken to an universal counter which was used to determine the frequency averaged over 20 second of operation as required by the standard. The actual output frequency at 1 KHz was:

| At 1000 Hz | Actual Frequency = 998.27 Hz | |
|--------------------------------|------------------------------|-------------------------|
| Estimated expanded uncertainty | 0.1 Hz | Coverage factor k = 2.2 |

4, Total Noise and Distortion

For the Total Noise and Distortion measurement, the unfiltered AC output of the B&K 2610 measuring amplifier was connected to an Agilent Type 8903 B distortion analyser. The TND result at 1 KHz was:

| At 1000 Hz | TND = 0.4 % |
|--------------------------------|-------------|
| Estimated expanded uncertainty | 0.7 % |

The expanded uncertainties have been calculated in accordance with the ISO Publication "Guide to the expression of uncertainty in measurement", and gives an interval estimated to have a level of confidence of 95%. A coverage factor of 2 is assumed unless explicitly stated.



The standard(s) and equipment used in the calibration are traceable to national or international recognised standards and are calibrated on a schedule to maintain the required accuracy level.

© Soils & Materials Engineering Co., Ltd.

Form No.CARP156-2/Issue 1/Rev.C/01/05/2005



Lam Environmental Services Limited

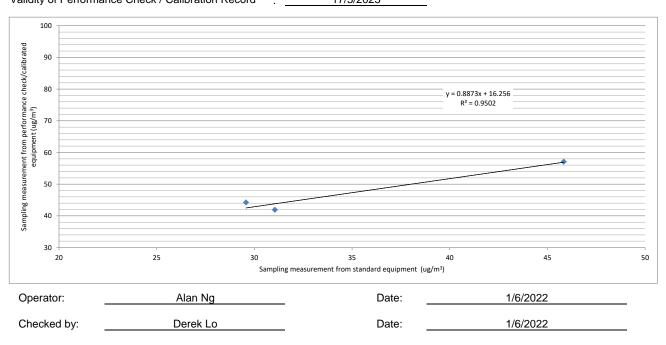
Portable Dust Meter Performance Check Record

| Portable Dust Meter | | |
|------------------------|---|---------------------|
| Туре | : | Particulare Monitor |
| Manufacturer | : | MET ONE INSTRUMENTS |
| Model Number | : | AEROCET831 |
| Serial Number | : | R14332 |
| Performance Check Date | : | 17-May-22 |
| Standard Equipment | | |
| Туре | : | High Volume Sampler |
| Manufacturer | : | TISCH |
| Model Number | : | TE-5170 |
| Equipment Number | : | HVS018 (S/N:2656) |
| Last Calibration Date | : | 29-Apr-22 |

Portable Dust Meter Performance Check Results

| Trial no. in 1-hr period | Time | Mean Temp (°C) | Mean Pressure (hPa) | Concentration in ug/m ³ (Standard equipment) (Y - Axis) | Concentration in ug/m ³ (Performance Check / Calibrated equipment) (X - Axis) |
|-----------------------------|---------------|----------------|---------------------------|--------------------------------------------------------------------------|---------------------------------------------------------------------------------------------------|
| 1 | 17/5/22 09:30 | 33 | 1020 | 46 | 57 |
| 2 | 17/5/22 10:32 | 33 | 1020 | 30 | 44 |
| 3 | 17/5/22 13:00 | 33 | 1020 | 31 | 42 |

Linear Regression of Y on X Slope (K- factor) : Correlation Coefficient : Validity of Performance Check / Calibration Record :





Checked by:

Derek Lo

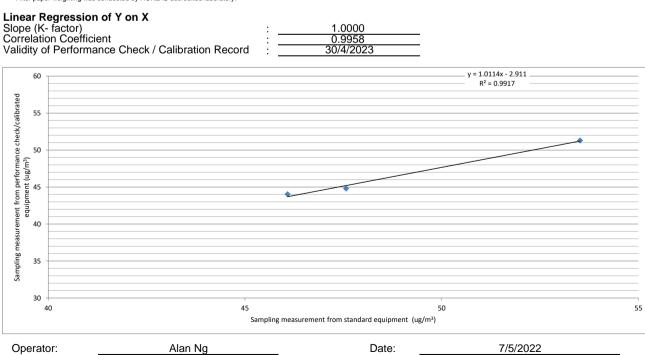
Lam Environmental Services Limited

Portable Dust Meter Performance Check Record

| Portable Dust Meter | | |
|------------------------|---|---------------------|
| Туре | : | Particulare Monitor |
| Manufacturer | : | MET ONE INSTRUMENTS |
| Model Number | : | BT-645 |
| Serial Number | : | R22586 |
| Performance Check Date | : | 30-Apr-22 |
| Standard Equipment | | |
| Туре | : | High Volume Sampler |
| Manufacturer | : | TISCH |
| Model Number | : | TE-5170 |
| Equipment Number | : | HVS018 (S/N:2656) |
| Last Calibration Date | : | 1-Mar-22 |

Portable Dust Meter Performance Check Results

| Trial no. in 1-hr period | Time | Mean Temp (°C) | Mean Pressure (hPa) | Concentration in ug/m ³ (Standard equipment) (Y - Axis) | Concentration in ug/m ³ (Performance Check / Calibrated equipment) (X - Axis) |
|-----------------------------|---------------|----------------|---------------------------|--------------------------------------------------------------------------|---------------------------------------------------------------------------------------------------|
| 1 | 30/4/22 09:30 | 25 | 1012 | 46 | 44 |
| 2 | 30/4/22 10:30 | 25 | 1012 | 54 | 51 |
| 3 | 30/4/22 13:00 | 25 | 1012 | 48 | 45 |



Date:

7/5/2022



Lam Environmental Services Limited

Portable Dust Meter Performance Check Record

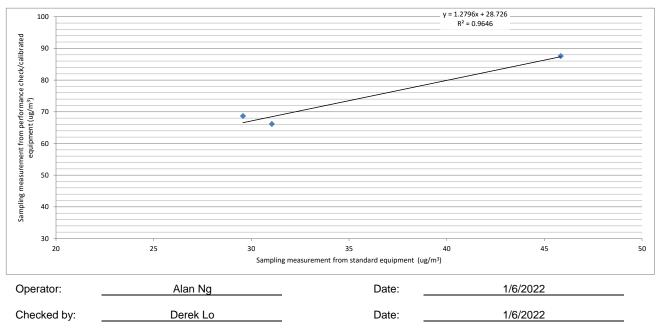
| Portable Dust Meter | | |
|------------------------|---|---------------------|
| Туре | : | Particulare Monitor |
| Manufacturer | : | MET ONE INSTRUMENTS |
| Model Number | : | AEROCET831 |
| Serial Number | : | W15448 |
| Performance Check Date | : | 17-May-22 |
| Standard Equipment | | |
| Туре | : | High Volume Sampler |
| Manufacturer | : | TISCH |
| Model Number | : | TE-5170 |
| Equipment Number | : | HVS018 (S/N:2656) |
| Last Calibration Date | : | 29-Apr-22 |

Portable Dust Meter Performance Check Results

| Trial no. in 1-hr period | Time | Mean Temp (°C) | Mean Pressure (hPa) | Concentration in ug/m ³ (Standard equipment) (Y - Axis) | Concentration in ug/m ³ (Performance Check / Calibrated equipment) (X - Axis) |
|------------------------------|--------------------------------------------|----------------|---------------------------|--------------------------------------------------------------------------|---------------------------------------------------------------------------------------------------|
| 1 | 17/5/22 09:30 | 33 | 1020 | 46 | 88 |
| 2 | 17/5/22 10:32 | 33 | 1020 | 30 | 69 |
| 3 | 17/5/22 13:00 | 33 | 1020 | 31 | 66 |
| * Filter paper weighting was | conducted by HOKLAS accredited laboratory. | • | | • | · |

Linear Regression of Y on X Slope (K- factor)

| Slope (K- factor) | : | 0.8000 |
|----------------------------------------------------|---|-----------|
| Correlation Coefficient | : | 0.9821 |
| Validity of Performance Check / Calibration Record | : | 17/5/2023 |
| | | |





Lam Environmental Services Limited

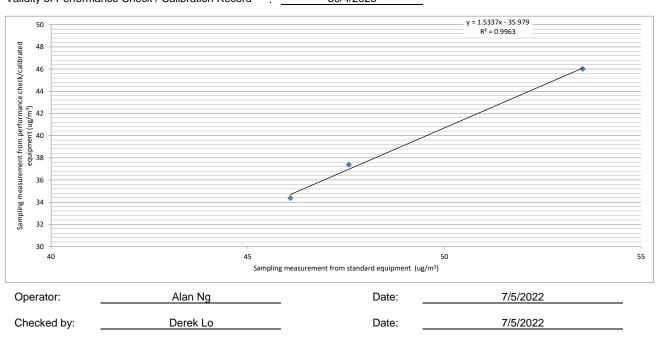
Portable Dust Meter Performance Check Record

| Portable Dust Meter | | |
|------------------------|---|---------------------|
| Туре | : | Particulare Monitor |
| Manufacturer | : | MET ONE INSTRUMENTS |
| Model Number | : | BT-645 |
| Serial Number | : | X19299 |
| Performance Check Date | : | 30-Apr-22 |
| Standard Equipment | | |
| Туре | : | High Volume Sampler |
| Manufacturer | : | TISCH |
| Model Number | : | TE-5170 |
| Equipment Number | : | HVS018 (S/N:2656) |
| Last Calibration Date | : | 29-Apr-22 |

Portable Dust Meter Performance Check Results

| Trial no. in 1-hr period | Time | Mean Temp (°C) | Mean Pressure (hPa) | Concentration in ug/m ³ (Standard equipment) (Y - Axis) | Concentration in ug/m ³ (Performance Check / Calibrated equipment) (X - Axis) |
|-----------------------------|---------------|----------------|---------------------------|--------------------------------------------------------------------------|---------------------------------------------------------------------------------------------------|
| 1 | 30/4/22 09:30 | 25 | 1012 | 46 | 34 |
| 2 | 30/4/22 10:30 | 25 | 1012 | 54 | 46 |
| 3 | 30/4/22 13:00 | 25 | 1012 | 48 | 37 |

Linear Regression of Y on X Slope (K- factor) : 0.7000 Correlation Coefficient : 0.9982 Validity of Performance Check / Calibration Record : 30/4/2023





ALS Technichem (HK) Pty Ltd 11/F, Chung Shun Knitting Centre 1-3 Wing Yip Street, Kwai Chung N.T., Hong Kong T: +852 2610 1044 | F: +852 2610 2021

REPORT OF EQUIPMENT PERFORMANCE CHECK/CALIBRATION

| CONTACT: CLIENT: | DEREK LO LAM ENVIRONMENTAL SERVICES LTD | WORK ORDER: | HK2223156 |
|---------------------|------------------------------------------------|----------------------------------|----------------------------|
| ADDRESS: | 19/F, REMEX CENTRE, 42 WONG CHUK HANG ROAD, | SUB- BATCH: LABORATORY: | 0 HONG KONG |
| | HONG KONG | DATE RECEIVED: DATE OF ISSUE: | 17-Jun-2022 24-Jun-2022 |

SPECIFIC COMMENTS

Equipment information (Brand name, Model No., Serial No. and Equipment No.) is provided by client. The performance of the equipment stated in this report is checked with independent reference material and results compared against a calibrated secondary source.

The "Tolerance Limit" quoted is the acceptance criteria applicable for similar equipment used by the laboratory or quoted from relevant international standards.

The "Next Calibration Date" is recommended according to best practice principle as practised by the laboratory or quoted from relevant international standards.

The validity of equipment/ meter performance only applies to the result(s) stated in the report.

| Equipment Type: | Multifunctional Meter |
|----------------------------|------------------------------------------------------|
| Service Nature: | Performance Check |
| Scope: | Dissolved Oxygen, pH Value, Salinity and Temperature |
| Brand Name/ Model No.: | [YSI]/ [Professional Plus] |
| Serial No./ Equipment No.: | [20M100002/20M101455]/ [N/A] |
| Date of Calibration: | 21-June-2022 |

GENERAL COMMENTS

This report superseded any previous report(s) with same work order number.

The Si

Mr Chan Siu Ming, Vico Manager - Inorganics

This report may not be reproduced except with prior written approval from ALS Technichem (HK) Pty Ltd.

ALS

WORK ORDER: HK2223156

| SUB- BATCH: | 0 |
|----------------|--------------------------------|
| DATE OF ISSUE: | 24-Jun-2022 |
| CLIENT: | LAM ENVIRONMENTAL SERVICES LTD |

Equipment Type:Multifunctional MeterBrand Name/[YSI]/ [Professional Plus]Model No.:[YSI]/ [Professional Plus]Serial No./[20M100002/20M101455]/ [N/A]Equipment No.:[20M100002/20M101455]/ [N/A]Date of Calibration:21-June-2022Date of Next Calibration:21-September-2022

PARAMETERS:

Dissolved Oxygen Method Ref: APHA (21st edition), 45000: G

| Expected Reading (mg/L) | Displayed Reading (mg/L) | Tolerance (mg/L) |
|-------------------------|--------------------------|------------------|
| 2.82 | 2.99 | +0.17 |
| 5.03 | 5.05 | +0.02 |
| 8.38 | 8.40 | +0.02 |
| | Tolerance Limit (mg/L) | ±0.20 |

pH Value

Method Ref: APHA (21st edition), 4500H: B

| Expected Reading (pH unit) | Displayed Reading (pH unit) | Tolerance (pH unit) |
|----------------------------|-----------------------------|---------------------|
| 4.0 | 3.89 | -0.11 |
| 7.0 | 7.14 | +0.14 |
| 10.0 | 10.09 | +0.09 |
| | Tolerance Limit (pH unit) | ±0.20 |

Salinity

Method Ref: APHA (21st edition), 2520B

| Expected Reading (ppt) | Displayed Reading (ppt) | Tolerance (%) |
|------------------------|-------------------------|---------------|
| 0 | 0.00 | |
| 10 | 9.34 | -6.6 |
| 20 | 18.93 | -5.4 |
| 30 | 28.28 | -5.7 |
| | Tolerance Limit (%) | ±10.0 |

Remark: "Displayed Reading" presents the figures shown on item under calibration / checking regardless of equipment precision or significant figures.

Cha An

Mr Chan Siu Ming, Vico Manager - Inorganics

| | WORK ORDER: | HK2223156 | | ALS |
|----------------------------------------------|------------------------------------------|----------------------------------------------|---------------------------|-------------------|
| | SUB- BATCH: DATE OF ISSUE: CLIENT: | 0 24-Jun-2022 LAM ENVIRONMENTAL SERVIC | ES LTD | |
| Equipment Type: Brand Name/ Model No.: | Multifunctional Meter | | | |
| | • | [YSI]/ [Professional Plus] | | |
| | Serial No./ Equipment No.: | [20M100002/20M101455]/ [N | I/A] | |
| | Date of Calibration: | 21-June-2022 | Date of Next Calibration: | 21-September-2022 |
| | | | | |

PARAMETERS:

Temperature

Method Ref: Section 6 of International Accreditation New Zealand Technical Guide No. 3 Second edition March 2008: Working Thermometer Calibration Procedure.

| Expected Reading (°C) | Displayed Reading (°C) | Tolerance (°C) |
|-----------------------|------------------------|----------------|
| 12.5 | 12.1 | -0.4 |
| 21.5 | 20.6 | -0.9 |
| 38.5 | 37.5 | -1.0 |
| | Tolerance Limit (°C) | ±2.0 |

Remark: "Displayed Reading" presents the figures shown on item under calibration / checking regardless of equipment precision or significant figures.

Cha Lip

Mr Chan Siu Ming, Vico Manager - Inorganics



ALS Technichem (HK) Pty Ltd 11/F, Chung Shun Knitting Centre 1-3 Wing Yip Street, Kwai Chung N.T., Hong Kong T: +852 2610 1044 | F: +852 2610 2021

REPORT OF EQUIPMENT PERFORMANCE CHECK/CALIBRATION

| CONTACT: CLIENT: | DEREK LO LAM ENVIRONMENTAL SERVICES LTD | WORK ORDER: | HK2231472 |
|---------------------|------------------------------------------------|----------------------------------|----------------------------|
| ADDRESS: | 19/F, REMEX CENTRE, 42 WONG CHUK HANG ROAD, | SUB-BATCH: LABORATORY: | 0 HONG KONG |
| | HONG KONG | DATE RECEIVED: DATE OF ISSUE: | 10-Aug-2022 17-Aug-2022 |

SPECIFIC COMMENTS

Equipment information (Brand name, Model No., Serial No. and Equipment No.) is provided by client. The performance of the equipment stated in this report is checked with independent reference material and results compared against a calibrated secondary source.

The "Tolerance Limit" quoted is the acceptance criteria applicable for similar equipment used by the laboratory or quoted from relevant international standards.

The "Next Calibration Date" is recommended according to best practice principle as practised by the laboratory or quoted from relevant international standards.

The validity of equipment/ meter performance only applies to the result(s) stated in the report.

| Equipment Type: | Multifunctional Meter |
|----------------------------|------------------------------------------------------|
| Service Nature: | Performance Check |
| Scope: | Dissolved Oxygen, pH Value, Salinity and Temperature |
| Brand Name/ Model No.: | [YSI]/ [Professional Plus] |
| Serial No./ Equipment No.: | [16J104708/17F100236]/ [N/A] |
| Date of Calibration: | 16-August-2022 |

GENERAL COMMENTS

This report superseded any previous report(s) with same work order number.

ha Aij

Mr Chan Siu Ming, Vico Manager - Inorganics

This report may not be reproduced except with prior written approval from ALS Technichem (HK) Pty Ltd.

| WORK ORDER: | HK2231472 | | ALS |
|-----------------------------------------|-----------------------------------------------|---------------------------|------------------|
| SUB-BATCH: DATE OF ISSUE: CLIENT: | 0 17-Aug-2022 LAM ENVIRONMENTAL SERVICE | ES LTD | |
| Equipment Type: | Multifunctional Meter | | |
| Brand Name/ Model No.: | [YSI]/ [Professional Plus] | | |
| Serial No./ Equipment No.: | [16J104708/17F100236]/ [N// | A] | |
| Date of Calibration: | 16-August-2022 | Date of Next Calibration: | 16-November-2022 |
| | | | |

PARAMETERS:

Dissolved Oxygen Method Ref: APHA (21st edition), 45000: G

| Expected Reading (mg/L) Displayed Reading (mg/L) | | Tolerance (mg/L) |
|--------------------------------------------------|------------------------|------------------|
| 2.49 | 2.47 | -0.02 |
| 5.38 | 5.29 | -0.09 |
| 8.04 | 8.12 | +0.08 |
| | Tolerance Limit (mg/L) | ±0.20 |

pH Value

Method Ref: APHA (21st edition), 4500H: B

| Expected Reading (pH unit) Displayed Reading (pH unit) | | Tolerance (pH unit) |
|--------------------------------------------------------|---------------------------|---------------------|
| 4.0 | 4.04 | +0.04 |
| 7.0 | 7.10 | +0.10 |
| 10.0 | 9.97 | -0.03 |
| | Tolerance Limit (pH unit) | ±0.20 |

Salinity

Method Ref: APHA (21st edition), 2520B

| Expected Reading (ppt) | Displayed Reading (ppt) | Tolerance (%) |
|------------------------|-------------------------|---------------|
| 0 | 0.00 | |
| 10 | 9.45 | -5.5 |
| 20 | 18.57 | -7.2 |
| 30 | 28.05 | -6.5 |
| | Tolerance Limit (%) | ±10.0 |

Remark: "Displayed Reading" presents the figures shown on item under calibration / checking regardless of equipment precision or significant figures.

Ma Si

Mr Chan Siu Ming, Vico Manager - Inorganics

| WORK ORDER: | HK2231472 | | ALS |
|-----------------------------------------|----------------------------------------------|---------------------------|------------------|
| SUB-BATCH: DATE OF ISSUE: CLIENT: | 0 17-Aug-2022 LAM ENVIRONMENTAL SERVIC | ES LTD | |
| Equipment Type: Brand Name/ | Multifunctional Meter | | |
| Model No.: | [YSI]/ [Professional Plus] | | |
| Serial No./ Equipment No.: | [16J104708/17F100236]/ [N/ | Ά] | |
| Date of Calibration: | 16-August-2022 | Date of Next Calibration: | 16-November-2022 |
| PARAMETERS: | | | |

Temperature

Method Ref: Section 6 of International Accreditation New Zealand Technical

Guide No. 3 Second edition March 2008: Working Thermometer Calibration Procedure.

| Expected Reading (°C) | Displayed Reading (°C) | Tolerance (°C) |
|-----------------------|------------------------|----------------|
| 9.0 | 8.9 | -0.1 |
| 26.0 | 25.9 | -0.1 |
| 39.5 | 39.6 | +0.1 |
| | Tolerance Limit (°C) | ±2.0 |

Remark: "Displayed Reading" presents the figures shown on item under calibration / checking regardless of equipment precision or significant figures.

Ma Ain

Mr Chan Siu Ming, Vico Manager - Inorganics



| Information supplied | by customer: | | |
|----------------------|-----------------------------|---------------------------|-------------------|
| CONTACT: | MR. DEREK LO | JOB REFERENCE NO.: | 22777053-D29C4001 |
| CLIENT: | LAM ENVIRONMENTAL SERVIC | CES LTD. | |
| DATE RECEIVED: | 29/04/2022 | | |
| DATE OF ISSUE: | 06/05/2022 | | |
| ADDRESS: | 19/F, REMAX CENTRE, 42 WONG | G CHUK HANG ROAD, | |
| | HONG KONG | | |
| PROJECT: | tal taran | | |

METHOD OF PERFORMANCE CHECK/ CALIBRATION: Ref: APHA22nd ed 2130B

COMMENTS

It is certified that the item under performance check/calibration has been calibrated/checked by corresponding calibrated equipment in the laboratory.

Maximum Tolerance and calibration frequency stated in the report, unless otherwise stated, the internal acceptance criteria of FT Laboratories Ltd will be followed.

| Scope of Test: | Turbidity | |
|----------------------|--------------|--|
| Equipment Type: | Turbidimeter | |
| Brand Name: | Xin Rui | |
| Model No.: | WGZ-3B | |
| Serial No.: | 1807069 | |
| Equipment No.: | | |
| Date of Calibration: | 05/05/2022 | |

Remarks:

This is the Final Report. Results apply to sample(s) as submitted. All pages of this report have been checked and approved for release.

Certified By:

WONG Chi Wai Sanio Senior Chemist

Issue Date:

06/05/2022

This report may not be reproduced except with prior written approval from FT Laboratories Ltd. Form No.: HG022-002 Rev 0 20190101

Page 1 of 2



| WORK ORDER: | 22777053-D29C4001 |
|----------------|---------------------------------|
| DATE OF ISSUE: | 06/05/2022 |
| CLIENT: | LAM ENVIRONMENTAL SERVICES LTD. |

| Equipment Type: | Turbidimeter | |
|--------------------------|--------------|--|
| Brand Name: | Xin Rui | |
| Model No.: | WGZ-3B | |
| Serial No.: | 1807069 | |
| Equipment No.: | | |
| Date of Calibration: | 05/05/2022 | |
| Date of next Calibation: | 05/08/2022 | |
| Lab I.D.: | H220024-01 | |

Parameters:

Turbidity

Method Ref: APHA 22nd ed. 2130B

| Expected Reading (NTU) | Display Reading (NTU) | Tolerance | | |
|------------------------|-----------------------|-----------|------|--|
| 0 | 0.00 | 50 th | | |
| 4 | 3.99 | -0.2% | | |
| 10 | 9.99 | -0.1% | | |
| 40 | 40.00 | 0.0% | 0.0% | |
| 100 | 99.99 | 0.0% | | |
| 400 | 398 | -0.5% | | |
| 1000 | 994 | -0.6% | | |
| | Tolerance Limit (±) | 10% | | |

Remark: "Displayed Reading" presents the figures shown on item under calibration/checking regardless of equipment precision or significant figures.

This report may not be reproduced except with prior written approval from FT Laboratories Ltd. Form No.: HG022-002 Rev 0 20190101



| Information supplied | by customer: | | |
|----------------------|-----------------------------|---------------------------|-------------------|
| CONTACT: | MR. DEREK LO | JOB REFERENCE NO.: | 22777053-G15C3902 |
| CLIENT: | LAM ENVIRONMENTAL SERVIC | CES LTD. | |
| DATE RECEIVED: | 29/07/2022 | | |
| DATE OF ISSUE: | 02/08/2022 | | |
| ADDRESS: | 19/F, REMAX CENTRE, 42 WONC | G CHUK HANG ROAD, | |
| | HONG KONG | | |
| PROJECT: | | | |

METHOD OF PERFORMANCE CHECK/ CALIBRATION: Ref: APHA22nd ed 2130B

COMMENTS

It is certified that the item under performance check/calibration has been calibrated/checked by corresponding calibrated equipment in the laboratory.

Maximum Tolerance and calibration frequency stated in the report, unless otherwise stated, the internal acceptance criteria of FT Laboratories Ltd will be followed.

| Scope of Test: | Turbidity | |
|----------------------|--------------|--|
| Equipment Type: | Turbidimeter | |
| Brand Name: | Xin Rui | |
| Model No.: | WGZ-3B | |
| Serial No.: | 2202001 | |
| Equipment No.: | | |
| Date of Calibration: | 02/08/2022 | |

Remarks:

This is the Final Report. Results apply to sample(s) as submitted. All pages of this report have been checked and approved for release.

Certified By:

WONG Chi Wai Sanio Senior Chemist

Issue Date:

02/08/2022

This report may not be reproduced except with prior written approval from FT Laboratories Ltd. Form No.: HG022-002 Rev 0 20190101

Page 1 of 2



| WORK ORDER: | 22777053-G15C3902 |
|----------------|---------------------------------|
| DATE OF ISSUE: | 02/08/2022 |
| CLIENT: | LAM ENVIRONMENTAL SERVICES LTD. |

| Equipment Type: | Turbidimeter | | |
|--------------------------|--------------|--|--|
| Brand Name: | Xin Rui | | |
| Model No.: | WGZ-3B | | |
| Serial No.: | 2202001 | | |
| Equipment No.: | | | |
| Date of Calibration: | 02/08/2022 | | |
| Date of next Calibation: | 02/11/2022 | | |
| Lab I.D.: | H220038-02 | | |

Parameters:

Turbidity

Method Ref: APHA 22nd ed. 2130B

| Expected Reading (NTU) | Display Reading (NTU) | Tolerance | Tolerance | |
|------------------------|-----------------------|-----------|-----------|--|
| 0 | 0.00 | | | |
| 4 | 4.01 | 0.2% | | |
| 10 | 9.99 | -0.1% | | |
| 40 | 39.59 | -1.0% | | |
| 100 100.00 | | 0.0% | | |
| 400 | 399 | -0.2% | | |
| 1000 | 1001 | 0.1% | | |
| | Tolerance Limit (±) | 10% | | |

Remark: "Displayed Reading" presents the figures shown on item under calibration/checking regardless of equipment precision or significant figures.



Appendix 4.3

Wind data extracted from HKO Automatic Weather Station

Extract of Meteorological Observations in Hong Kong for August 2022

*The data is unavailable from the website of the Hong Kong Observatory



Appendix 5.1

Monitoring Schedules for Reporting Month



SERVICE CONTRACT NO. EDO/01/2017 ENVIRONMENTAL TEAM FOR DEVELOPMENT OF ANDERSON ROAD QUARRY SITE - ROAD IMPROVEMENT WORKS Tentative Impact Water Quality, Air Quality and Noise Monitoring Schedule

| | · · · | | August 202 | | | |
|--------|----------------------|--------------------|---------------------------|----------|----------------------------|----------|
| Sunday | Monday | Tuesday | Wednesday | Thursday | Friday | Saturday |
| | 1-Aug | NM | 3-Aug WQM NM AQM | 4-Aug | 5-Aug | 6-Aug |
| 7-Aug | 8-Aug | 9-Aug NM AQM | | 11-Aug | 12-Aug | 13-Aug |
| 14-Aug | 15-Aug WQM AQM | 16-Aug | 17-Aug | | WQM NM | 20-Aug |
| 21-Aug | WQM | 23-Aug | 24-Aug | | 26-Aug WQM NM AQM | 27-Aug |
| 28-Aug | 29-Aug WQM NM | 30-Aug | 31-Aug | | | |

Remark:

1. WQM: Water Quality Monitoring

AQM: Air Quality Monitoring

NM: Noise monitoring is scheduled at the beginning of each week

| 2. Monitoring Location: | Inland Water | Station | Description |
|-------------------------|---------------------------------------------------------------------|---------|---------------------------|
| | | E | Upstream Control Station |
| | | F | Downstream Impact Station |
| | Channelized nullah across the project site Ma Yau Tong Stream | AC1 | Upstream Control Station |
| | | AC2 | Upstream Control Station |
| | | AC3 | Upstream Control Station |
| | | н | Upstream Control Station |
| | INA TAU TONY SILEATT | I | Downstream Impact Station |

3. The interval between 2 sets of monitoring should not be less than 36 hours



SERVICE CONTRACT NO. EDO/01/2017 ENVIRONMENTAL TEAM FOR DEVELOPMENT OF ANDERSON ROAD QUARRY SITE - ROAD IMPROVEMENT WORKS Tentative Impact Water Quality, Air Quality and Noise Monitoring Schedule

| 0 | Mark Law | - | September 2 | | E d Las | 0.4 |
|--------|------------------------------|----------------------------|---------------|--------------------------|------------------------|-------------------|
| Sunday | Monday | Tuesday | Wednesday | Thursday 1-Sep AQM | Friday 2-Sep WQM | Saturday 3-Sep |
| | | | | | | |
| 4-Sep | 9 5-Sep WQM NM | | 7-Sep | 8-Sep | 9-Sep | 10-Sep |
| 11-Sep |) 12-Sep | 13-Sep WQM NM AQM | 14-Sep | 15-Sep WQM | 16-Sep | 17-Sep WQM |
| 18-Sep | D 19-Sep WQM NM AQM | 20-Sep | 21-Sep | 22-Sep | WQM | 24-Sep |
| 25-Ser | D 26-Sep | 27-Sep | 28-Sep WQM | 29-Sep | 30-Sep WQM | |

Remark:

1. WQM: Water Quality Monitoring

AQM: Air Quality Monitoring

NM: Noise monitoring is scheduled at the beginning of each week

| 2. Monitoring Location: | Inland Water | Station | Description |
|-------------------------|-------------------------|---------|---------------------------|
| | | E | Upstream Control Station |
| | | F | Downstream Impact Station |
| | across the project site | AC1 | Upstream Control Station |
| | | AC2 | Upstream Control Station |
| | | AC3 | Upstream Control Station |
| | | н | Upstream Control Station |
| | | I | Downstream Impact Station |

3. The interval between 2 sets of monitoring should not be less than 36 hours



Appendix 5.2

Noise Monitoring Results and Graphical Presentations

Day Time (0700 - 1900hrs on normal weekdays)

Location: NMC-01 - G/F, Kei Shun Special School

| | | | Measure | ement Noi | se Level | Average Noise Level | Baseline Level | Construction Noise Level | Limit Level | | |
|-------------|---------|-------|---------|-------------|----------|---------------------|-----------------------|--------------------------------------------------|-------------|--|--|
| Date | Weather | Time | Leq | L10 | L90 | Leq | Leq | Leq | Leq | | |
| | | | Unit: | : dB(A), (5 | -min) | | Unit: dB(A), (30-min) | | | | |
| | | 14:30 | 66.9 | 69.2 | 62.8 | | | | | | |
| , I | | 14:35 | 66.8 | 70.1 | 62.4 | | | | | | |
| 2 Aug 2022 | Fine | 14:40 | 67.0 | 69.5 | 62.5 | 67 | 69.3 | <baseline level<="" td=""><td>70</td></baseline> | 70 | | |
| 2 Aug 2022 | 1 IIIC | 14:45 | 67.1 | 70.5 | 62.6 | 07 | 00.0 | | 10 | | |
| | | 14:50 | 66.9 | 69.4 | 62.5 | | | | | | |
| | | 14:55 | 66.7 | 69.2 | 62.5 | | | | | | |
| | | 13:00 | 65.1 | 67.2 | 63.0 | | | | | | |
| | | 13:05 | 65.6 | 67.3 | 62.9 | | | | | | |
| 9 Aug 2022 | Cloudy | 13:10 | 66.1 | 67.5 | 62.8 | 66 | 69.3 | <baseline level<="" td=""><td>70</td></baseline> | 70 | | |
| 9 Aug 2022 | Cloudy | 13:15 | 65.9 | 67.0 | 63.1 | 00 | 69.3 | | 70 | | |
| | | 13:20 | 65.7 | 67.5 | 62.7 | | | | | | |
| | | 13:25 | 65.5 | 67.2 | 62.9 | | | | | | |
| | | 8:10 | 66.2 | 68.0 | 63.0 | | | | | | |
| | | 8:15 | 66.0 | 67.9 | 62.8 | | | | | | |
| | - | 8:20 | 66.1 | 68.1 | 63.1 | - | <u> </u> | | 70 | | |
| 16 Aug 2022 | Fine | 8:25 | 66.2 | 67.8 | 62.8 | 66 | 69.3 | <baseline level<="" td=""><td>70</td></baseline> | 70 | | |
| | | 8:30 | 65.9 | 67.9 | 62.8 | | | | | | |
| | | 8:35 | 66.2 | 68.1 | 63.0 | | | | | | |
| | | 8:15 | 67.2 | 69.2 | 63.0 | | | | | | |
| | | 8:20 | 67.0 | 69.5 | 63.1 | | | | | | |
| | <u></u> | 8:25 | 67.1 | 69.3 | 63.1 | | <u></u> | | 70 | | |
| 23 Aug 2022 | Cloudy | 8:30 | 67.0 | 69.2 | 63.0 | 67 | 69.3 | <baseline level<="" td=""><td>70</td></baseline> | 70 | | |
| | | 8:35 | 67.2 | 69.0 | 63.2 | | | | | | |
| | | 8:40 | 67.1 | 69.1 | 63.1 | - | | | | | |
| | | 10:00 | 66.9 | 69.1 | 62.5 | | | | | | |
| | | 10:05 | 66.5 | 69.0 | 62.8 | | | | | | |
| | | 10:10 | 66.8 | 69.0 | 62.6 | 1 | <u></u> | | 70 | | |
| 29 Aug 2022 | Fine | 10:15 | 66.7 | 69.0 | 62.7 | 67 | 69.3 | <baseline level<="" td=""><td>70</td></baseline> | 70 | | |
| | | 10:20 | 66.6 | 69.2 | 62.4 | 1 | | | | | |
| | | 10:25 | 66.5 | 69.0 | 62.5 | 1 | | | | | |

Day Time (0700 - 1900hrs on normal weekdays)

Location: NMC-02 - 3/F podium, Shun Lee Disciplined Services Quarters Block 6

| | | | Measure | ement Noi | se Level | Average Noise Level | Baseline Level | Construction Noise Level | Limit Level |
|-------------|---------|-------|---------|-----------|----------|---------------------|----------------|--------------------------------------------------|-------------|
| Date | Weather | Time | Leq | L10 | L90 | Leq | Leq | Leq | Leq |
| | | | Unit: | dB(A), (5 | -min) | | Unit: | dB(A), (30-min) | |
| | | 13:25 | 67.8 | 71.2 | 64.2 | | | | |
| | | 13:30 | 67.9 | 71.5 | 64.3 | | | | |
| 2 Aug 2022 | Fine | 13:35 | 68.0 | 71.6 | 64.1 | 68 | 72.0 | <baseline level<="" td=""><td>75</td></baseline> | 75 |
| 2 Aug 2022 | 1 1110 | 13:40 | 67.5 | 71.4 | 64.0 | 00 | 72.0 | | 15 |
| | | 13:45 | 67.9 | 72.1 | 64.1 | | | | |
| | | 13:50 | 67.9 | 71.9 | 64.5 | | | | |
| | | 14:00 | 66.5 | 71.1 | 63.9 | | | | |
| | | 14:05 | 67.1 | 71.1 | 64.0 | | | | |
| 9 Aug 2022 | Cloudy | 14:10 | 66.8 | 71.2 | 63.8 | 67 | 72.0 | <baseline level<="" td=""><td>75</td></baseline> | 75 |
| 3 Aug 2022 | Cioudy | 14:15 | 66.9 | 71.0 | 64.1 | 07 | 72.0 | | 75 |
| | | 14:20 | 67.0 | 71.3 | 63.8 | | | | |
| | | 14:25 | 66.8 | 71.2 | 64.0 | | | | |
| | | 9:00 | 67.2 | 70.5 | 63.0 | | 72.0 | | |
| | | 9:05 | 67.0 | 70.6 | 63.1 | | | | |
| 16 Aug 2022 | Fine | 9:10 | 67.0 | 71.0 | 63.0 | 67 | | <baseline level<="" td=""><td>75</td></baseline> | 75 |
| 10 Aug 2022 | Fille | 9:15 | 67.2 | 70.5 | 63.0 | | | | 75 |
| | | 9:20 | 67.0 | 70.8 | 63.0 | | | | |
| | | 9:25 | 67.1 | 70.6 | 63.2 | | | | |
| | | 9:05 | 66.2 | 69.2 | 63.0 | | | | |
| | | 9:10 | 66.5 | 69.5 | 63.1 | | | | |
| 23 Aug 2022 | Cloudy | 9:15 | 66.3 | 69.5 | 63.2 | 66 | 72.0 | <baseline level<="" td=""><td>75</td></baseline> | 75 |
| 23 Aug 2022 | Cioudy | 9:20 | 66.1 | 69.8 | 63.0 | 00 | 72.0 | | 75 |
| | | 9:25 | 66.2 | 69.7 | 63.1 | | | | |
| | | 9:30 | 66.0 | 69.5 | 63.0 | | | | |
| | | 11:00 | 66.8 | 69.9 | 63.8 | | | | |
| | | 11:05 | 66.9 | 70.0 | 63.7 | | | | |
| 29 Aug 2022 | Fine | 11:10 | 67.0 | 70.0 | 63.8 | 67 | 72.0 | -Pasolino Loval | 75 |
| 29 Aug 2022 | FILLE | 11:15 | 67.1 | 70.1 | 64.0 | 07 | 12.0 | <baseline level<="" td=""><td>15</td></baseline> | 15 |
| | | 11:20 | 66.9 | 69.9 | 63.8 | | | | |
| | | 11:25 | 67.0 | 69.8 | 63.8 | | | | |

Day Time (0700 - 1900hrs on normal weekdays)

Location: NMC-03 - G/F, Sienna Garden Block 6

| | | | Measure | ement Noi | ise Level | Average Noise Level | Baseline Level | Construction Noise Level | Limit Level |
|-------------|---------|-------|---------|-----------|-----------|---------------------|----------------|--------------------------------------------------|-------------|
| Date | Weather | Time | Leq | L10 | L90 | Leq | Leq | Leq | Leq |
| | | | Unit: | dB(A), (5 | -min) | | Unit: | dB(A), (30-min) | |
| | | 10:30 | 78.2 | 80.5 | 69.2 | | | | |
| | | 10:35 | 78.1 | 80.6 | 69.1 | | | | |
| 2 Aug 2022 | Fine | 10:40 | 78.0 | 80.7 | 69.5 | 78 | 78.2 | 61 | 75 |
| 2 Aug 2022 | FILE | 10:45 | 78.3 | 80.9 | 69.7 | 70 | 70.2 | 01 | 75 |
| | | 10:50 | 78.5 | 80.4 | 69.5 | | | | |
| | | 10:55 | 78.6 | 80.5 | 69.6 | | | | |
| | | 15:15 | 77.8 | 80.1 | 70.1 | | | | |
| | | 15:20 | 78.0 | 79.9 | 70.2 | | | | |
| 9 Aug 2022 | Cloudy | 15:25 | 77.9 | 80.0 | 70.0 | 78 | 78.2 | <baseline level<="" td=""><td>75</td></baseline> | 75 |
| 9 Aug 2022 | Cloudy | 15:30 | 77.6 | 80.5 | 70.1 | 70 | 70.2 | | 75 |
| | | 15:35 | 78.1 | 79.9 | 70.5 | | | | |
| | | 15:40 | 77.4 | 80.1 | 70.0 | | | | |
| | | 9:40 | 78.2 | 81.0 | 70.1 | | | | |
| | | 9:45 | 78.0 | 80.2 | 70.0 | | 78.2 | 57 | |
| 16 Aug 2022 | Fine | 9:50 | 78.1 | 80.5 | 70.0 | 78 | | | 75 |
| 10 Aug 2022 | 1 IIIC | 9:55 | 78.2 | 80.0 | 70.2 | 70 | 70.2 | | 75 |
| | | 10:00 | 78.5 | 80.1 | 70.1 | | | | |
| | | 10:05 | 78.4 | 80.5 | 70.0 | | | | |
| | | 10:00 | 77.8 | 81.0 | 70.2 | | | | |
| | | 10:05 | 78.0 | 81.2 | 71.0 | | | | |
| 23 Aug 2022 | Cloudy | 10:10 | 77.8 | 81.1 | 70.5 | 78 | 78.2 | <baseline level<="" td=""><td>75</td></baseline> | 75 |
| 207.032022 | cloudy | 10:15 | 77.9 | 81.2 | 70.3 | ,,, | 10.2 | | 10 |
| | | 10:20 | 78.1 | 80.0 | 70.2 | | | | |
| | | 10:25 | 78.0 | 81.5 | 70.1 | | | | |
| | | 15:30 | 78.0 | 80.2 | 69.9 | | | | |
| | | 15:35 | 78.2 | 81.0 | 69.8 | | | | |
| 29 Aug 2022 | Fine | 15:40 | 78.1 | 80.2 | 69.8 | 78 | 78.2 | 57 | 75 |
| | | 15:45 | 78.5 | 80.1 | 69.5 | | | 57 | |
| | | 15:50 | 78.4 | 80.3 | 69.8 | | | | |
| | | 15:55 | 78.2 | 80.1 | 69.9 | | | | |

Day Time (0700 - 1900hrs on normal weekdays)

Location:

NMC-04 - 3/F Podium, Po Tat Estate Tat Kai House

| | | | Measur | ement Noi | ise Level | Average Noise Level | Baseline Level | Construction Noise Level | Limit Level |
|-------------|---------|-------|--------|-----------|-----------|---------------------|----------------|--------------------------------------------------|-------------|
| Date | Weather | Time | Leq | L10 | L90 | Leq | Leq | Leq | Leq |
| | | | Unit | dB(A), (5 | -min) | | Unit: | dB(A), (30-min) | |
| | | 9:15 | 62.9 | 66.2 | 60.5 | | | | |
| | | 9:20 | 63.1 | 66.1 | 60.4 | | | | |
| 2 Aug 2022 | Fine | 9:25 | 62.8 | 66.0 | 60.6 | 63 | 66.6 | <baseline level<="" td=""><td>75</td></baseline> | 75 |
| 2 Aug 2022 | 1 IIIC | 9:30 | 63.0 | 66.2 | 60.7 | 05 | 00.0 | | 75 |
| | | 9:35 | 63.2 | 66.1 | 60.2 | | | | |
| | | 9:40 | 62.9 | 66.0 | 60.4 | | | | |
| | | 11:00 | 63.1 | 65.1 | 61.2 | | | | |
| | | 11:05 | 63.0 | 65.0 | 61.0 | | | | |
| 9 Aug 2022 | Cloudy | 11:10 | 63.0 | 65.2 | 61.1 | 63 | 66.6 | <baseline level<="" td=""><td>75</td></baseline> | 75 |
| 57 Kug 2022 | Cloudy | 11:15 | 63.1 | 65.4 | 60.9 | 00 | 00.0 | | 15 |
| | | 11:20 | 63.5 | 65.1 | 61.2 | | | | |
| | | 11:25 | 63.2 | 65.0 | 61.1 | | | | |
| | | 13:00 | 62.5 | 64.9 | 60.5 | | | <baseline level<="" td=""><td></td></baseline> | |
| | | 13:05 | 62.4 | 65.0 | 60.4 | | | | 75 |
| 16 Aug 2022 | Fine | 13:10 | 62.5 | 64.8 | 60.5 | 62 | 66.6 | | |
| 10 Aug 2022 | 1 IIIC | 13:15 | 62.3 | 64.9 | 60.6 | 02 | 00.0 | | 75 |
| | | 13:20 | 62.5 | 65.1 | 60.0 | | | | |
| | | 13:25 | 62.5 | 65.0 | 60.5 | | | | |
| | | 13:15 | 63.1 | 65.1 | 61.0 | | | | |
| | | 13:20 | 62.6 | 65.0 | 61.2 | | | | |
| 23 Aug 2022 | Cloudy | 13:25 | 62.8 | 65.2 | 61.0 | 63 | 66.6 | <baseline level<="" td=""><td>75</td></baseline> | 75 |
| 20 Aug 2022 | Cloudy | 13:30 | 62.5 | 65.4 | 61.0 | 05 | 00.0 | | 75 |
| | | 13:35 | 63.0 | 65.0 | 61.2 | | | | |
| | | 13:40 | 63.1 | 65.0 | 61.1 | | | | |
| | | 14:20 | 62.8 | 64.5 | 60.8 | | | | |
| | | 14:25 | 62.6 | 64.6 | 60.5 | | | | |
| 29 Aug 2022 | Fine | 14:30 | 63.0 | 64.5 | 60.6 | 63 | 66.6 | <baseline level<="" td=""><td>75</td></baseline> | 75 |
| 20 Aug 2022 | | 14:35 | 62.7 | 64.7 | 60.8 | 05 | 00.0 | <baseline level<="" td=""><td>15</td></baseline> | 15 |
| | | 14:40 | 63.1 | 64.5 | 60.4 | | | | |
| | | 14:45 | 62.8 | 64.6 | 60.8 | | | | |

Day Time (0700 - 1900hrs on normal weekdays)

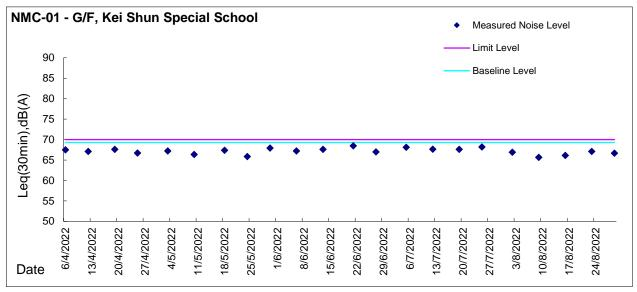
Location:

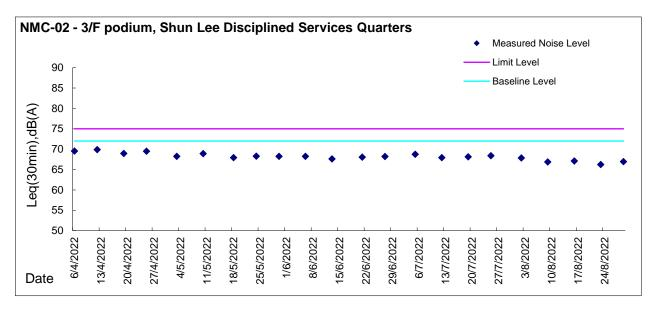
NMC-05 - G/F, Hong Wah Court Block B Yee Hong House

| | | | Measur | ement Noi | se Level | Average Noise Level | Baseline Level | Construction Noise Level | Limit Level |
|-------------|---------|----------------|--------------|--------------|--------------|---------------------|----------------|--------------------------|-------------|
| Date | Weather | er Time | Leq | L10 | L90 | Leq | Leq | Leq | Leq |
| | | | | : dB(A), (5 | | | Unit: | dB(A), (30-min) | |
| | | 8:30 | 65.2 | 68.2 | 63.2 | | | | |
| | | 8:35 | 66.5 | 68.0 | 63.0 | | | | |
| 2 Aug 2022 | Fine | 8:40 | 65.9 | 68.1 | 62.9 | 65.8 | 61.8 | 63.6 | 75 |
| - | | 8:45 | 65.8 | 68.3 | 63.1 | | | | |
| | | 8:50 | 66.2 | 68.0 | 62.8 | | | | |
| | | 8:55 | 65.1 | 68.4 | 63.0 | | | | |
| | | 14:00 | 66.2 | 68.5 | 62.5 | | | | |
| | | 14:05 14:10 | 66.1 66.0 | 68.6 68.9 | 63.1 62.4 | | | | |
| 3 Aug 2022 | Cloudy | 14:10 | 66.2 | 68.9 | 62.6 | 66.1 | 61.8 | 64.0 | 75 |
| | | 14:13 | 65.9 | 68.7 | 62.8 | | | | |
| | | 14:25 | 66.0 | 68.4 | 63.0 | | | | |
| | | 10:00 | 67.5 | 69.6 | 64.2 | | | | |
| | | 10:05 | 67.8 | 70.1 | 64.0 | | | | |
| | 01. | 10:10 | 67.7 | 69.8 | 64.1 | 07.0 | 04.0 | oc - | |
| 9 Aug 2022 | Cloudy | 10:15 | 67.8 | 70.2 | 64.1 | 67.8 | 61.8 | 66.5 | 75 |
| | | 10:20 | 67.8 | 69.9 | 64.2 | 1 | | | |
| | | 10:25 | 68.1 | 70.0 | 64.3 | | | | |
| | | 11:15 | 66.2 | 68.5 | 63.2 | | | | |
| | | 11:20 | 67.1 | 69.1 | 62.9 | | | | |
| 11 Aug 2022 | Cloudy | 11:25 | 66.8 | 68.5 | 63.0 | 66.9 | 61.8 | 65.3 | 75 |
| | , | 11:30 | 67.0 | 69.1 | 63.1 | 00.0 | | | |
| | | 11:35 | 67.2 | 69.5 | 62.8 | | | | |
| | | 11:40 | 66.9 | 68.9 | 63.0 | | | | |
| | | 14:00 | 67.5 | 70.1 | 64.2 | | | | |
| | | 14:05 | 68.0 | 70.2 70.0 | 64.1 | | | | |
| 16 Aug 2022 | Fine | 14:10 14:15 | 67.8 68.1 | 70.0 | 64.0 64.2 | 68.0 | 61.8 | 66.8 | 75 |
| | | 14:13 | 67.9 | 70.1 | 64.1 | | | | |
| | | 14:25 | 68.5 | 70.3 | 64.0 | | | | |
| | | 13:00 | 67.2 | 69.0 | 63.2 | | | | |
| | | 13:05 | 67.0 | 69.5 | 63.1 | | | | |
| 19 Aug 2022 | Fine | 13:10 | 67.1 | 69.4 | 63.5 | 67.2 | 61.8 | 65.7 | 75 |
| 19 Aug 2022 | FILE | 13:15 | 67.5 | 69.2 | 63.4 | 07.2 | 01.0 | | 75 |
| | | 13:20 | 67.2 | 69.5 | 63.5 | | | | |
| | | 13:25 | 67.0 | 69.2 | 63.2 | | | | |
| | | 14:40 | 68.0 | 70.2 | 63.0 | | | | |
| | | 14:45 | 68.5 | 70.5 | 63.2 | | | | |
| 23 Aug 2022 | Cloudy | 14:50 | 68.9 | 70.6 | 63.1 | 68.6 | 61.8 | 67.6 | 75 |
| - | | 14:55 | 68.7 | 70.5 | 62.8 | | | | |
| | | 15:00 | 68.5 | 70.4 | 63.1 | | | | |
| | | 15:05 14:00 | 68.8 66.8 | 70.5 69.2 | 63.8 62.6 | ├ | | | |
| | | 14:00 | 67.0 | 69.2 69.0 | 62.6 | | | | |
| | | 14:10 | 66.9 | 69.5 | 63.1 | | | | _ |
| 26 Aug 2022 | Cloudy | 14:15 | 67.1 | 69.2 | 63.5 | 67.0 | 61.8 | 65.4 | 75 |
| | | 14:20 | 66.8 | 69.8 | 63.1 | 1 | | | |
| | | 14:25 | 67.2 | 69.7 | 63.2 | | | | |
| | | 13:00 | 68.5 | 70.0 | 64.2 | j | | | |
| | | 13:05 | 68.6 | 70.2 | 64.0 | | | | |
| 29 Aug 2022 | Fine | 13:10 | 68.4 | 70.1 | 64.2 | 68.5 | 61.8 | 67.4 | 75 |
| | | 13:15 | 68.2 | 70.5 | 64.1 | | 00 | 0 | |
| | | 13:20 | 68.6 | 70.5 | 64.1 | | | | |
| | | 13:25 | 68.6 | 70.2 | 64.2 | | | | |



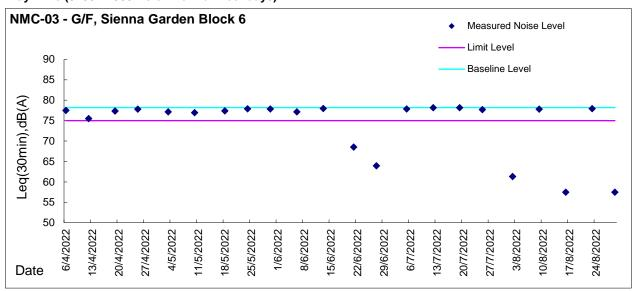
Graphic Presentation of Noise Monitoring Result Day Time (0700 - 1900hrs on normal weekdays)

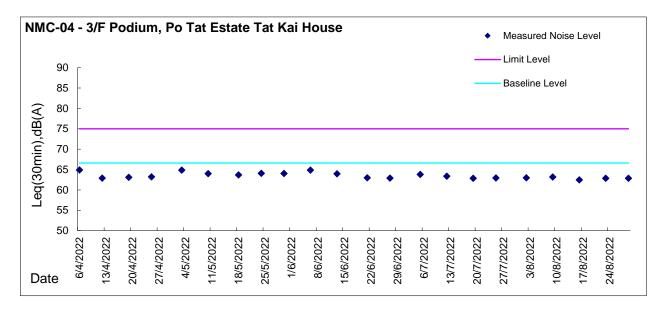






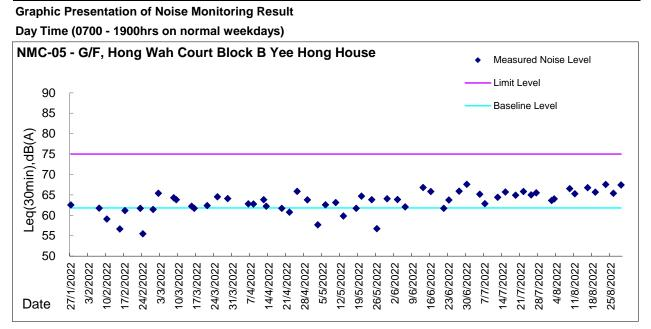
Graphic Presentation of Noise Monitoring Result Day Time (0700 - 1900hrs on normal weekdays)







Road Improvement Works





Appendix 5.3

Air Quality Monitoring Results and Graphical Presentations



Report on 1-hour TSP monitoring at NCWBR_AMS-1 - Shun Lee Fire Station

| Action Level (µg/m3) - | 284.4 |
|------------------------|-------|
| Limit Level (µg/m3) - | 500.0 |

| Date | Weather Condition | Time | Mass Concentration (µg/m3) |
|-----------|-------------------|-------|----------------------------|
| 3-Aug-22 | Fine | 8:06 | 53.7 |
| 3-Aug-22 | Fine | 9:07 | 28.7 |
| 3-Aug-22 | Fine | 10:07 | 22.0 |
| 9-Aug-22 | Fine | 8:53 | 51.6 |
| 9-Aug-22 | Fine | 9:54 | 52.8 |
| 9-Aug-22 | Fine | 10:55 | 46.4 |
| 15-Aug-22 | Fine | 8:32 | 13.4 |
| 15-Aug-22 | Fine | 9:33 | 11.7 |
| 15-Aug-22 | Fine | 10:33 | 8.2 |
| 20-Aug-22 | Fine | 7:56 | 37.2 |
| 20-Aug-22 | Fine | 8:57 | 30.0 |
| 20-Aug-22 | Fine | 9:58 | 25.1 |
| 26-Aug-22 | Fine | 8:00 | 21.3 |
| 26-Aug-22 | Fine | 9:01 | 24.4 |
| 26-Aug-22 | Fine | 10:01 | 12.5 |



Report on 1-hour TSP monitoring at NCWBR_AMS-2 - Shun Lee Estate Lee Hang House

| Action Level (µg/m3) - | 282.4 |
|------------------------|-------|
| Limit Level (µg/m3) - | 500.0 |

| Date | Weather Condition | Time | Mass Concentration (µg/m3) |
|-----------|-------------------|-------|----------------------------|
| 3-Aug-22 | Fine | 8:59 | 66.1 |
| 3-Aug-22 | Fine | 10:00 | 43.2 |
| 3-Aug-22 | Fine | 11:01 | 31.4 |
| 9-Aug-22 | Fine | 8:46 | 32.8 |
| 9-Aug-22 | Fine | 9:47 | 31.6 |
| 9-Aug-22 | Fine | 10:48 | 27.8 |
| 15-Aug-22 | Fine | 8:11 | 11.7 |
| 15-Aug-22 | Fine | 9:12 | 8.7 |
| 15-Aug-22 | Fine | 10:13 | 4.9 |
| 20-Aug-22 | Fine | 8:33 | 45.0 |
| 20-Aug-22 | Fine | 9:34 | 44.8 |
| 20-Aug-22 | Fine | 10:35 | 45.4 |
| 26-Aug-22 | Fine | 8:34 | 24.3 |
| 26-Aug-22 | Fine | 9:35 | 34.1 |
| 26-Aug-22 | Fine | 10:36 | 14.7 |



| Date | Weather Condition | Time | Mass Concentration (µg/m3) |
|-----------|-------------------|-------|----------------------------|
| 3-Aug-22 | Fine | 8:42 | 47.5 |
| 3-Aug-22 | Fine | 9:43 | 35.9 |
| 3-Aug-22 | Fine | 10:44 | 28.8 |
| 9-Aug-22 | Fine | 8:38 | 102.3 |
| 9-Aug-22 | Fine | 9:39 | 89.9 |
| 9-Aug-22 | Fine | 10:40 | 80.6 |
| 15-Aug-22 | Fine | 8:32 | 74.8 |
| 15-Aug-22 | Fine | 9:33 | 18.0 |
| 15-Aug-22 | Fine | 10:33 | 11.0 |
| 20-Aug-22 | Fine | 7:47 | 32.6 |
| 20-Aug-22 | Fine | 8:48 | 22.1 |
| 20-Aug-22 | Fine | 9:49 | 17.4 |
| 26-Aug-22 | Fine | 8:02 | 22.6 |
| 26-Aug-22 | Fine | 9:03 | 30.2 |
| 26-Aug-22 | Fine | 10:04 | 26.1 |



Report on 1-hour TSP monitoring at NCWBR_AMS-4 - Sienna Garden

| Action Level (µg/m3) - | 281.6 |
|------------------------|-------|
| Limit Level (µg/m3) - | 500.0 |

| Date | Weather Condition | Time | Mass Concentration (µg/m3) |
|-----------|-------------------|-------|----------------------------|
| 3-Aug-22 | Fine | 8:02 | 51.7 |
| 3-Aug-22 | Fine | 9:03 | 59.8 |
| 3-Aug-22 | Fine | 10:04 | 64.3 |
| 9-Aug-22 | Fine | 8:33 | 134.9 |
| 9-Aug-22 | Fine | 9:34 | 116.5 |
| 9-Aug-22 | Fine | 10:35 | 109.9 |
| 15-Aug-22 | Fine | 8:16 | 97.4 |
| 15-Aug-22 | Fine | 9:17 | 24.5 |
| 15-Aug-22 | Fine | 10:17 | 18.0 |
| 20-Aug-22 | Fine | 8:00 | 108.8 |
| 20-Aug-22 | Fine | 9:01 | 79.4 |
| 20-Aug-22 | Fine | 10:02 | 60.0 |
| 26-Aug-22 | Fine | 8:10 | 89.4 |
| 26-Aug-22 | Fine | 9:11 | 127.0 |
| 26-Aug-22 | Fine | 10:12 | 84.0 |



Report on 1-hour TSP monitoring at NCWBR_AMS-5 - Shun Chi Court Shun Fung House

| Action Level (µg/m3) - | 270.0 |
|------------------------|-------|
| Limit Level (µg/m3) - | 500.0 |

| Date | Weather Condition | Time | Mass Concentration (µg/m3) |
|-----------|-------------------|-------|----------------------------|
| 3-Aug-22 | Fine | 13:00 | 17.2 |
| 3-Aug-22 | Fine | 14:01 | 17.0 |
| 3-Aug-22 | Fine | 15:02 | 22.4 |
| 9-Aug-22 | Fine | 13:00 | 19.5 |
| 9-Aug-22 | Fine | 14:01 | 36.3 |
| 9-Aug-22 | Fine | 15:02 | 18.7 |
| 15-Aug-22 | Fine | 13:00 | 6.5 |
| 15-Aug-22 | Fine | 14:01 | 6.6 |
| 15-Aug-22 | Fine | 15:02 | 8.5 |
| 20-Aug-22 | Fine | 13:00 | 24.3 |
| 20-Aug-22 | Fine | 14:01 | 26.4 |
| 20-Aug-22 | Fine | 15:01 | 24.7 |
| 26-Aug-22 | Fine | 13:00 | 9.7 |
| 26-Aug-22 | Fine | 14:01 | 11.3 |
| 26-Aug-22 | Fine | 15:02 | 13.0 |



Report on 1-hour TSP monitoring at LTR_AMS-1 - St Edward's Catholic Primary School

| Action Level (µg/m3) - | 272.1 |
|------------------------|-------|
| Limit Level (µg/m3) - | 500.0 |

| Date | Weather Condition | Time | Mass Concentration (µg/m3) |
|-----------|-------------------|-------|----------------------------|
| 3-Aug-22 | Fine | 13:00 | 26.0 |
| 3-Aug-22 | Fine | 14:01 | 24.9 |
| 3-Aug-22 | Fine | 15:02 | 26.4 |
| 9-Aug-22 | Fine | 13:00 | 19.6 |
| 9-Aug-22 | Fine | 14:01 | 25.4 |
| 9-Aug-22 | Fine | 15:02 | 25.4 |
| 15-Aug-22 | Fine | 13:00 | 2.9 |
| 15-Aug-22 | Fine | 14:01 | 3.7 |
| 15-Aug-22 | Fine | 15:02 | 5.3 |
| 20-Aug-22 | Fine | 13:00 | 45.3 |
| 20-Aug-22 | Fine | 14:00 | 43.7 |
| 20-Aug-22 | Fine | 15:01 | 43.9 |
| 26-Aug-22 | Fine | 13:00 | 11.8 |
| 26-Aug-22 | Fine | 14:01 | 14.9 |
| 26-Aug-22 | Fine | 15:02 | 16.8 |

| Date | Weather Condition | Time | Mass Concentration (µg/m3) |
|-----------|-------------------|-------|----------------------------|
| 3-Aug-22 | Fine | 13:00 | 30.8 |
| 3-Aug-22 | Fine | 14:01 | 30.8 |
| 3-Aug-22 | Fine | 15:02 | 35.4 |
| 9-Aug-22 | Fine | 13:00 | 83.3 |
| 9-Aug-22 | Fine | 14:01 | 82.4 |
| 9-Aug-22 | Fine | 15:02 | 83.9 |
| 15-Aug-22 | Fine | 13:00 | 7.2 |
| 15-Aug-22 | Fine | 14:01 | 8.2 |
| 15-Aug-22 | Fine | 15:02 | 13.3 |
| 20-Aug-22 | Fine | 13:00 | 22.9 |
| 20-Aug-22 | Fine | 14:01 | 20.7 |
| 20-Aug-22 | Fine | 15:02 | 16.2 |
| 26-Aug-22 | Fine | 13:00 | 23.9 |
| 26-Aug-22 | Fine | 14:01 | 20.6 |
| 26-Aug-22 | Fine | 15:02 | 28.8 |

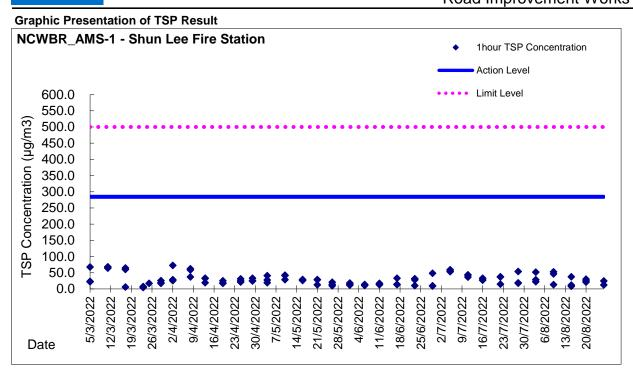


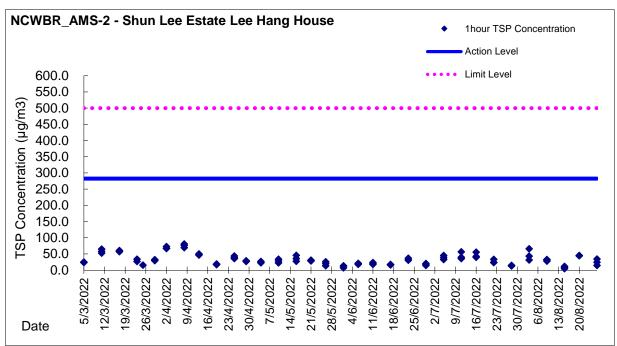
Report on 1-hour TSP monitoring at LTR_AMS-3 - Po Tat Estate Tat Kai House

| Action Level (µg/m3) - | 285.1 |
|------------------------|-------|
| Limit Level (µg/m3) - | 500.0 |

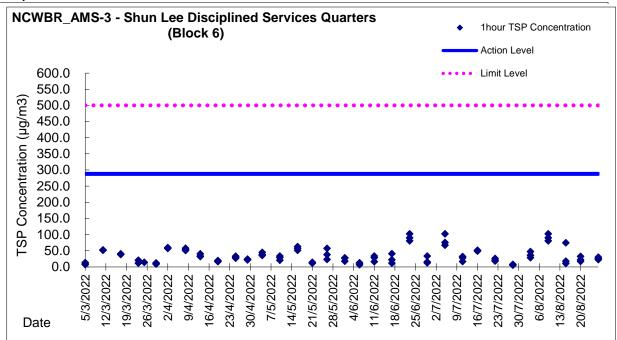
| Date | Weather Condition | Time | Mass Concentration (µg/m3) |
|-----------|-------------------|-------|----------------------------|
| 3-Aug-22 | Fine | 13:00 | 65.8 |
| 3-Aug-22 | Fine | 14:01 | 85.7 |
| 3-Aug-22 | Fine | 15:02 | 122.0 |
| 9-Aug-22 | Fine | 13:00 | 96.1 |
| 9-Aug-22 | Fine | 14:01 | 110.4 |
| 9-Aug-22 | Fine | 15:02 | 108.7 |
| 15-Aug-22 | Fine | 13:00 | 11.1 |
| 15-Aug-22 | Fine | 14:01 | 13.8 |
| 15-Aug-22 | Fine | 15:02 | 22.5 |
| 20-Aug-22 | Fine | 13:00 | 88.0 |
| 20-Aug-22 | Fine | 14:01 | 114.4 |
| 20-Aug-22 | Fine | 15:02 | 95.9 |
| 26-Aug-22 | Fine | 13:00 | 76.9 |
| 26-Aug-22 | Fine | 14:01 | 86.2 |
| 26-Aug-22 | Fine | 15:02 | 108.2 |

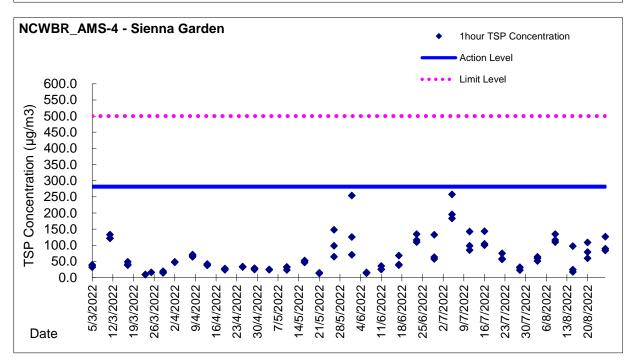




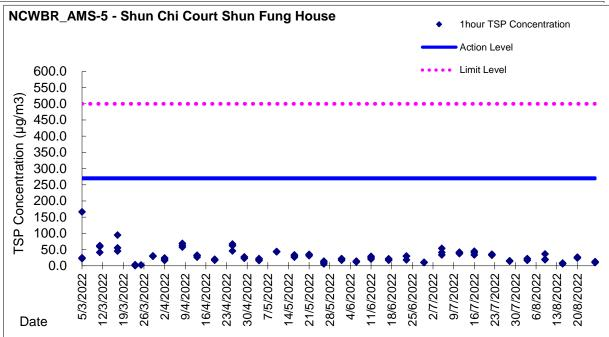


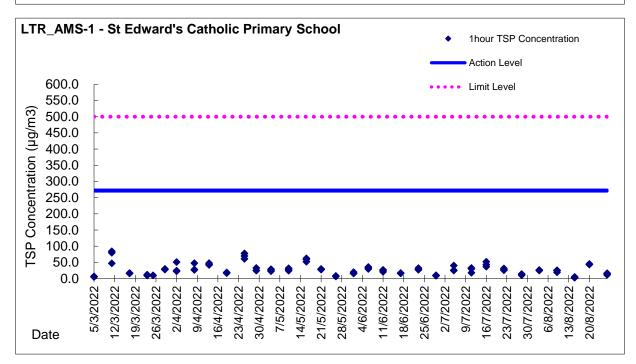




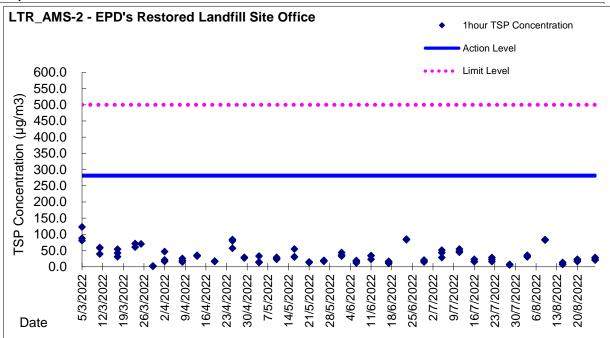


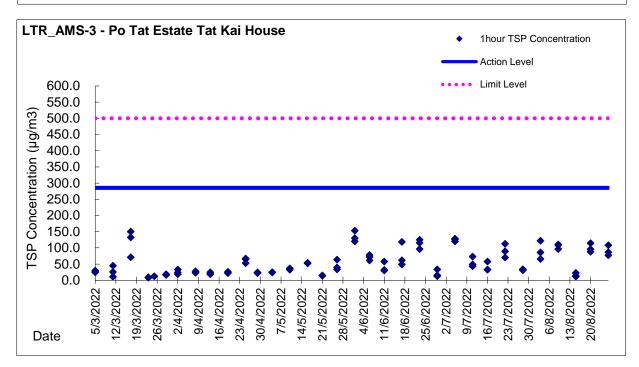














Appendix 5.4

Water Quality Monitoring Results and Graphical Presentations

Water Monitoring Result at Monitoring Station E - Channelized nullah across the Project site (Upstream Control Station)

| | | Weater Condition | Sampling Depth m | | °C | | 1/- | pH - | Avorage | 1/- | Salinit ppt lue | | | O Satura % lue | | Va | DO mg/L | Avorage | 1/- | Turbidi NTU lue | - | m | led Solids g/L |
|-----------|------|---------------------|---------------------|---------|----------|---------|------|----------|---------|------|-----------------------|---------|-------|----------------------|---------|---------|------------|---------|-------|-----------------------|---------|------------|-------------------|
| | | | | va - | iue - | Average | - va | iue - | Average | va | iue - | Average | - | iue - | Average | va - | ue - | Average | va | iue - | Average | Value - | Average |
| 1/8/2022 | - | Fine | Surface | - | - | - | - | - | - | - | - | | - | - | - | - | | - | - | - | - | - | |
| | - | | | - | - | | - | - | | - | | | | - | | - | | | | - | | | |
| 3/8/2022 | - | Cloudy | Surface | - | - | - | - | - | - | - | - | - | - | - | - | - | - | - | - | - | - | - | |
| | 9:10 | | | 23.80 | 23.80 | | 7.23 | 7.23 | | 0.03 | 0.03 | | 105.2 | 105.3 | | 9.90 | 9.91 | | 29.67 | 29.67 | | 15.2 | |
| 5/8/2022 | 9:12 | Cloudy | Surface | 23.80 | 23.80 | 23.80 | 7.23 | 7.23 | 7.23 | 0.03 | 0.03 | 0.03 | 105.0 | 104.8 | 105.08 | 9.88 | 9.86 | 9.89 | 29.67 | 29.67 | 29.67 | 15.6 | 15.40 |
| 0/0/2022 | 9:50 | Claudy | Surface | 24.20 | 24.20 | 24.20 | 7.42 | 7.42 | 7.40 | 0.03 | 0.03 | 0.02 | 102.8 | 102.9 | 102.00 | 8.98 | 8.99 | 0.00 | 19.64 | 19.69 | 10.05 | 6.8 | 0.50 |
| 8/8/2022 | 9:52 | Cloudy | Surface | 24.20 | 24.20 | 24.20 | 7.42 | 7.42 | 7.42 | 0.03 | 0.03 | 0.03 | 102.8 | 102.7 | 102.80 | 8.98 | 8.97 | 8.98 | 19.64 | 19.64 | 19.65 | 6.2 | 6.50 |
| 12/8/2022 | 8:45 | Cloudy | Surface | 23.50 | 23.50 | 23.50 | 7.87 | 7.87 | 7.87 | 0.02 | 0.02 | 0.02 | 109.1 | 109.2 | 109.20 | 9.36 | 9.37 | 9.37 | 18.85 | 18.85 | 18.85 | 7.8 | 7.60 |
| 12,0,2022 | 8:47 | olouuy | Canado | 23.50 | 23.50 | 20.00 | 7.87 | 7.87 | 1.01 | 0.02 | 0.02 | 0.02 | 109.0 | 109.5 | 100120 | 9.35 | 9.40 | 0.01 | 18.85 | 18.85 | 10.00 | 7.4 | 1.00 |
| 15/8/2022 | - | Find | Surface | - | - | - | - | - | | - | - | _ | - | - | | - | - | - | - | - | - | - | |
| 10,0,2022 | - | . ma | Cunabo | - | - | | - | - | | - | - | | - | - | | - | - | | - | - | | - | |
| 17/8/2022 | - | Fine | Surface | - | - | - | - | - | - | - | - | - | - | - | - | - | - | - | - | - | - | - | |
| | - | | | - | - | | - | - | | - | - | | - | - | | - | - | | - | - | | - | |
| 19/8/2022 | - | Cloudy | Surface | - | - | - | - | - | - | - | - | | - | - | - | - | - | - | - | - | - | - | |
| | - | | | - | - | | - | - | | - | - | | - | - | | - | - | | - | - | | - | |
| 22/8/2022 | - | Fine | Surface | - | - | - | - | - | - | - | - | | - | - | - | - | - | - | - | - | - | - | - |
| | - | | | - | - | | - | - | | - | - | | - | - | | - | - | | - | - | | - | |
| 26/8/2022 | - | Find | Surface | - | - | - | - | - | - | - | - | - | - | - | - | - | - | - | - | - | - | - | |
| | - | | | - | - | | - | - | | - | - | | - | - | | - | - | | - | - | | - | |
| 29/8/2022 | - | Fine | Surface | - | - | - | - | - | - | - | - | - | - | - | - | - | - | - | - | - | - | - | |
| | - | | | - | - | | - | - | | - | - | | - | - | | - | - | | - | - | | - | |
| 31/8/2022 | - | Fine | Surface | - | - | - | - | - | - | - | - | - | - | - | - | - | - | - | - | - | - | - | |

Remarks:

Single underline denotes exceedance over Action Level.

Double underline denotes exceedance over Limit Level.

Upstream Monitoring Station (Monitoring Station E) would be taken as control reference for exceedance investigation only.

Water Monitoring Result at Monitoring Station F - Channelized nullah across the Project site (Downstream Impact Station)

| Date | Time | Weater Condition | Sampling Depth | Wat | er Temp °C | perature | | pН | | | Salini | · · | D | O Satur % | ation | | DO ma/L | | | Turbid NTU | | Suspend | |
|-----------|-------|---------------------|----------------|-------|---------------|----------|------|----------|---------|------|------------|---------|-------|--------------|---------|-------|------------|---------|-------|---------------|---------|---------|----------------|
| | | Condition | m | Va | | Average | Va | - lue | Average | Va | ppt lue | Average | Va | , | Average | Va | | Average | Va | | Average | | g/∟ Average |
| 1/8/2022 | 12:00 | Fine | Surface | 26.50 | 26.50 | 26.50 | 7.55 | 7.55 | 7.6 | 0.02 | 0.02 | 0.02 | 104.7 | 104.8 | 104.75 | 9.80 | 9.90 | 9.7 | 6.28 | 6.25 | 6.4 | 43.8 | <u>31.9</u> |
| 1,0,2022 | 12:12 | 1 110 | Canaco | 26.50 | 26.50 | 20.00 | 7.55 | 7.55 | | 0.02 | 0.02 | 0.02 | 104.9 | 104.6 | 100 | 9.20 | 9.70 | 0 | 6.70 | 6.29 | 0.1 | 20.0 | |
| 3/8/2022 | 9:05 | Cloudv | Surface | 24.50 | 24.50 | 24.50 | 7.55 | 7.55 | 7.6 | 0.01 | 0.01 | 0.01 | 103.3 | 103.5 | 103.20 | 8.92 | 8.94 | 8.9 | 5.28 | 5.25 | 5.2 | 39.9 | 23.5 |
| | 9:07 | | | 24.50 | 24.50 | | 7.55 | 7.55 | | 0.01 | 0.01 | | 103.0 | 103.0 | | 8.90 | 8.90 | | 5.20 | 5.18 | - | 7.1 | |
| 5/8/2022 | 9:30 | Cloudy | Surface | 23.80 | 23.80 | 23.80 | 7.45 | 7.45 | 7.5 | 0.03 | 0.03 | 0.03 | 104.8 | 104.9 | 104.63 | 9.66 | 9.67 | 9.6 | 22.46 | 22.51 | 22.4 | 16.4 | 16.3 |
| | 9:32 | , | | 23.80 | 23.80 | | 7.45 | 7.45 | | 0.03 | 0.03 | | 104.6 | 104.2 | | 9.64 | 9.60 | | 22.43 | 22.34 | | 16.1 | |
| 8/8/2022 | 10:25 | Cloudy | Surface | 24.70 | 24.70 | 24.70 | 7.57 | 7.57 | 7.6 | 0.05 | 0.05 | 0.05 | 105.0 | 15.7 | 82.85 | 9.59 | 9.79 | 9.8 | 24.28 | 24.50 | 24.4 | 44.3 | 44.0 |
| | 10:27 | | | 24.70 | 24.70 | | 7.57 | 7.57 | | 0.05 | 0.05 | | 105.5 | 105.2 | | 9.93 | 9.94 | | 24.35 | 24.36 | | 43.7 | |
| 12/8/2022 | 9:15 | Cloudv | Surface | 23.60 | 23.60 | 23.60 | 7.86 | 7.86 | 7.9 | 0.03 | 0.03 | 0.03 | 107.2 | 107.0 | 107.25 | 10.07 | 10.05 | 10.1 | 18.45 | 18.39 | 18.4 | 5.1 | 4.9 |
| | 9:17 | | | 23.60 | 23.60 | | 7.86 | 7.86 | | 0.03 | 0.03 | | 107.5 | 107.3 | | 10.10 | 10.08 | | 18.39 | 18.46 | | 4.7 | |
| 15/8/2022 | 10:30 | Find | Surface | 24.80 | 24.80 | 24.80 | 7.58 | 7.58 | 7.6 | 0.05 | 0.05 | 0.05 | 100.5 | 100.5 | 100.50 | 9.89 | 9.91 | 9.9 | 11.22 | 11.76 | 11.4 | 3.3 | 20.4 |
| | 10:32 | | | 24.80 | 24.80 | | 7.58 | 7.58 | | 0.05 | 0.05 | | 100.5 | 100.5 | | 9.94 | 9.98 | | 11.35 | 11.38 | | 37.5 | |
| 17/8/2022 | 9:50 | Fine | Surface | 25.00 | 25.00 | 25.00 | 7.50 | 7.50 | 7.5 | 0.03 | 0.03 | 0.03 | 103.5 | 113.5 | 105.85 | 8.95 | 8.98 | 9.0 | 11.80 | 11.81 | 11.8 | 13.6 | 8.0 |
| 11/0/2022 | 9:52 | 1 110 | Canaco | 25.00 | 25.00 | 20.00 | 7.50 | 7.50 | 1.0 | 0.03 | 0.03 | 0.00 | 103.2 | 103.2 | 100.00 | 8.92 | 8.95 | 0.0 | 11.81 | 11.81 | 1110 | 2.3 | 0.0 |
| 19/8/2022 | 10:25 | Cloudy | Surface | 25.20 | 25.20 | 25.20 | 7.74 | 7.74 | 7.7 | 0.06 | 0.06 | 0.06 | 112.4 | 110.3 | 116.45 | 9.64 | 9.88 | 9.9 | 16.71 | 16.70 | 16.7 | 9.4 | 9.3 |
| 10,0,2022 | 10:27 | elieudy | Canaco | 25.20 | 25.20 | 20.20 | 7.74 | 7.74 | | 0.06 | 0.06 | 0.00 | 122.1 | 121.0 | | 10.02 | 9.93 | 0.0 | 16.68 | 16.69 | | 9.1 | 0.0 |
| 22/8/2022 | 9:20 | Fine | Surface | 25.80 | 25.80 | 25.80 | 7.49 | 7.49 | 7.5 | 0.06 | 0.06 | 0.06 | 115.7 | 116.3 | 115.95 | 9.40 | 9.45 | 9.4 | 14.85 | 14.84 | 14.9 | 15.5 | 15.8 |
| 22,0/2022 | 9:22 | 1 110 | Canaco | 25.80 | 25.80 | 20.00 | 7.49 | 7.49 | 1.0 | 0.06 | 0.06 | 0.00 | 115.9 | 115.9 | 110.00 | 9.42 | 9.42 | 0.1 | 14.87 | 14.88 | 1 1.0 | 16.0 | 10.0 |
| 26/8/2022 | 9:55 | Find | Surface | 25.40 | 25.40 | 25.40 | 7.88 | 7.88 | 7.9 | 0.06 | 0.06 | 0.06 | 104.1 | 104.0 | 103.83 | 8.52 | 8.51 | 8.5 | 5.82 | 5.92 | 5.8 | 2.7 | 2.6 |
| 20/0/2022 | 9:57 | | Canado | 25.40 | 25.40 | 20.10 | 7.88 | 7.88 | 1.0 | 0.06 | 0.06 | 0.00 | 103.8 | 103.4 | 100.00 | 8.49 | 8.50 | 0.0 | 5.81 | 5.79 | 0.0 | 2.4 | 2.0 |
| 29/8/2022 | 9:25 | Fine | Surface | 27.00 | 27.00 | 27.00 | 7.99 | 7.99 | 8.0 | 0.05 | 0.05 | 0.05 | 109.2 | 109.3 | 109.15 | 8.63 | 8.64 | 8.6 | 7.34 | 7.33 | 7.3 | 11.1 | 25.0 |
| LOFOFEGEE | 9:27 | 1 110 | Gunado | 27.00 | 27.00 | 21.00 | 7.99 | 7.99 | 0.0 | 0.05 | 0.05 | 0.00 | 109.1 | 109.0 | 100.10 | 8.62 | 8.61 | 0.0 | 7.31 | 7.30 | 1.0 | 38.9 | 20.0 |
| 31/8/2022 | 11:10 | Fine | Surface | 27.40 | 27.40 | 27.53 | 7.91 | 7.91 | 7.9 | 0.03 | 0.03 | 0.03 | 106.2 | 106.0 | 106.35 | 8.37 | 8.35 | 8.4 | 6.58 | 6.58 | 6.6 | 7.1 | 7.0 |
| 51/0/2022 | 11:12 | | Sunace | 27.40 | 27.90 | 21.00 | 7.91 | 7.91 | 1.5 | 0.03 | 0.03 | 0.03 | 106.5 | 106.7 | 100.55 | 8.40 | 8.42 | 0.4 | 6.58 | 6.58 | 0.0 | 6.8 | 7.0 |

Remarks:

Single underline denotes exceedance over Action Level. Double underline denotes exceedance over Limit Level.

Water Monitoring Result at Monitoring Station H - Ma Yau Tong Stream (Upstream Control Station)

| Date | Time | Weater Condition | Sampling Depth m | | er Temp °C Ilue | erature Average | \/a | pH - | Average | | Salinit ppt lue | 1 | | O Satur % lue | ation Average | | DO mg/L lue | | | Turbidity NTU | / Average | Suspend mg Value | led Solids g/L Average |
|-----------|-------|---------------------|---------------------|-------|-----------------------|--------------------|------|---------|---------|------|-----------------------|---------|-------|---------------------|------------------|------|-------------------|---------|--------|------------------|--------------|------------------------|------------------------------|
| | 12:40 | | | 26.70 | | Average | 7.44 | 7.44 | Average | 0.16 | 0.16 | Average | 100.5 | | Average | 8.71 | 8.72 | Average | 10.88 | 10.89 | Average | 3.3 | Average |
| 1/8/2022 | 12:42 | Fine | Surface | 26.70 | 26.70 | 26.70 | 7.44 | 7.44 | 7.4 | 0.16 | 0.16 | 0.16 | 100.7 | 100.6 | 100.58 | 8.73 | 8.72 | 8.7 | 10.89 | 10.89 | 10.9 | 2.9 | 3.1 |
| | 8:30 | | | 25.50 | 25.50 | | 7.85 | 7.85 | | 0.17 | 0.17 | | 115.3 | 115.4 | | 8.92 | 8.94 | | 7.28 | 7.25 | | 2.3 | <u> </u> |
| 3/8/2022 | 8:32 | Cloudy | Surface | 25.50 | 25.50 | 25.50 | 7.85 | 7.85 | 7.9 | 0.17 | 0.17 | 0.17 | 115.0 | 115.1 | 115.20 | 8.90 | 8.90 | 8.9 | 7.25 | 7.30 | 7.3 | 2.0 | 2.2 |
| | | | | | | | | | | | | | | | | 1 | | | | | | | <u> </u> |
| 5/8/2022 | 8:55 | Cloudy | Surface | 25.00 | 25.00 | 25.00 | 7.99 | 7.99 | 8.0 | 0.15 | 0.15 | 0.15 | 103.1 | 103.2 | 103.38 | 8.90 | 8.91 | 8.9 | 39.87 | 38.87 | 39.4 | 33.8 | 34.0 |
| | 8:57 | | 1 | 25.00 | 25.00 | | 7.99 | 7.99 | | 0.15 | 0.15 | | 103.5 | 103.7 | | 8.94 | 8.96 | | 39.87 | 38.87 | | 34.2 | <u> </u> |
| 8/8/2022 | 11:00 | Cloudy | Surface | 25.30 | 25.30 | 25.30 | 7.63 | 7.63 | 7.6 | 0.21 | 0.21 | 0.21 | 108.4 | 108.5 | 108.38 | 9.20 | 9.21 | 9.2 | 176.70 | 176.70 | 176.7 | 126.0 | 126.5 |
| | 11:02 | | | 25.30 | 25.30 | | 7.63 | 7.63 | | 0.21 | 0.21 | | 108.6 | 108.0 | | 9.22 | 9.16 | | 176.70 | 176.70 | | 127.0 | ļ |
| 12/8/2022 | 8:15 | Cloudy | Surface | 24.80 | 24.80 | 24.80 | 8.36 | 8.36 | 8.4 | 0.08 | 0.08 | 0.08 | 111.2 | 111.0 | 111.40 | 9.57 | 9.55 | 9.6 | 152.10 | 152.10 | 152.1 | 172.0 | 171.5 |
| | 8:17 | | | 24.80 | 24.80 | | 8.36 | 8.36 | | 0.08 | 0.08 | | 111.5 | 111.9 | | 9.60 | 9.64 | | 152.10 | 152.10 | | 171.0 | |
| 15/8/2022 | 8:30 | Find | Surface | 25.70 | 25.70 | 25.70 | 8.00 | 8.00 | 8.0 | 0.05 | 0.05 | 0.05 | 108.2 | 108.2 | 108.35 | 9.26 | 9.27 | 9.3 | 27.65 | 4.55 | 21.4 | 4.3 | 3.8 |
| 10/0/2022 | 8:32 | T ING | Cunado | 25.70 | 25.70 | 20.70 | 8.00 | 8.00 | 0.0 | 0.05 | 0.05 | 0.00 | 108.5 | 108.5 | 100.00 | 9.29 | 9.25 | 0.0 | 26.68 | 26.54 | 21.4 | 3.3 | 0.0 |
| 47/0/0000 | 8:40 | F ire e | Outras | 25.90 | 25.90 | 05.00 | 8.01 | 8.01 | | 0.20 | 0.20 | 0.00 | 100.0 | 100.2 | 100.10 | 9.89 | 9.91 | | 21.21 | 24.35 | 00.0 | 1.8 | |
| 17/8/2022 | 8:42 | Fine | Surface | 25.90 | 25.90 | 25.90 | 8.01 | 8.01 | 8.0 | 0.20 | 0.20 | 0.20 | 100.5 | 100.9 | 100.40 | 9.94 | 9.98 | 9.9 | 24.30 | 24.38 | 23.6 | 2.0 | - 1.9 |
| | 8:30 | | | 25.80 | 25.80 | | 7.73 | 7.73 | | 0.35 | 0.35 | | 108.0 | 107.7 | | 9.36 | 9.33 | | 32.16 | 32.22 | | 7.5 | İ |
| 19/8/2022 | 8:32 | Cloudy | Surface | 25.80 | 25.80 | 25.80 | 7.73 | 7.73 | 7.7 | 0.35 | 0.35 | 0.35 | 107.2 | 107.1 | 107.50 | 9.27 | 9.26 | 9.3 | 32.90 | 32.17 | 32.4 | 7.1 | 7.3 |
| | 9:38 | | | 26.80 | 26.80 | | 7.41 | 7.41 | | 0.85 | 0.85 | | 100.9 | 100.0 | | 8.02 | 7.95 | | 13.98 | 13.88 | | 4.4 | |
| 22/8/2022 | 9:40 | Fine | Surface | 26.80 | 26.80 | 26.80 | 7.41 | 7.41 | 7.4 | 0.85 | 0.85 | 0.85 | 100.0 | 100.1 | 100.25 | 7.80 | 7.96 | 7.9 | 13.60 | 13.60 | 13.8 | 4.8 | 4.6 |
| | 9:10 | | | 27.20 | 27.20 | | 7.97 | 7.97 | | 0.40 | 0.40 | | 113.0 | 123.2 | | 9.76 | 9.77 | | 19.61 | 19.64 | | 12.5 | |
| 26/8/2022 | 9:12 | Find | Surface | 27.20 | 27.20 | 27.20 | 7.98 | 7.98 | 8.0 | 0.40 | 0.40 | 0.40 | 123.3 | 123.3 | 120.70 | 9.78 | 9.78 | 9.8 | 19.62 | 19.61 | 19.6 | 12.1 | 12.3 |
| | 8:20 | | | 28.00 | 28.00 | | 7.93 | 7.93 | | 0.45 | 0.45 | | 111.7 | 111.9 | | 8.66 | 8.68 | | 35.07 | 35.09 | | 49.6 | <u> </u> |
| 29/8/2022 | 8:22 | Fine | Surface | 28.00 | 28.00 | 28.00 | 7.93 | 7.93 | 7.9 | 0.45 | 0.45 | 0.45 | 111.6 | | 111.73 | 8.65 | 8.66 | 8.7 | 35.02 | 35.10 | 35.1 | 32.4 | 41.0 |
| | | | | | 28.20 | | | | | | | | | | | | | | | | | | <u> </u> |
| 31/8/2022 | 10:10 | Fine | Surface | 28.20 | | 28.20 | 7.90 | 7.90 | 7.9 | 0.42 | 0.42 | 0.42 | 105.1 | 104.6 | 105.40 | 8.18 | 8.09 | 8.1 | 20.02 | 20.05 | 20.1 | 32.0 | 32.4 |
| | 10:12 | | | 28.20 | 28.20 | | 7.90 | 7.90 | | 0.42 | 0.42 | | 106.0 | 105.9 | | 8.10 | 8.20 | | 20.09 | 20.08 | | 32.7 | |

Remarks:

Single underline denotes exceedance over Action Level.

Double underline denotes exceedance over Limit Level.

Upstream Monitoring Station (Monitoring Station H) would be taken as control reference for exceedance investigation only.

Water Monitoring Result at Monitoring Station I - Ma Yau Tong Stream (Downstream Impact Station)

| Date | Time | Weater Condition | Sampling Depth | Wat | er Temp °C | perature | | pH - | | | Salinit ppt | у | C | O Satur % | ration | | DO ma/L | | | Turbidi NTU | | Suspend | led Solids a/L |
|-----------|-------|---------------------|----------------|-------|---------------|----------|------|---------|---------|------|----------------|---------|-------|--------------|---------|--------|------------|---------|--------|----------------|---------|---------|-----------------------------------------------|
| | | | m | Va | lue | Average | Va | lue | Average | Va | | Average | Va | lue | Average | Va | | Average | Va | lue | Average | | Average |
| 1/8/2022 | 13:00 | Fine | Surface | 26.00 | 26.00 | 26.00 | 7.90 | 7.90 | 7.7 | 0.15 | 0.15 | 0.15 | 101.7 | 101.9 | 101.53 | 9.10 | 9.12 | 9.1 | 9.78 | 9.75 | 9.7 | 3.1 | 3.0 |
| | 13:02 | - | | 26.00 | 26.00 | | 7.40 | 7.40 | | 0.15 | 0.15 | | 101.2 | 101.3 | | 9.05 | 9.06 | | 9.69 | 9.62 | - | 2.8 | |
| 3/8/2022 | 8:15 | Cloudy | Surface | 25.20 | 25.20 | 25.20 | 7.80 | 7.80 | 7.8 | 0.12 | 0.12 | 0.12 | 108.9 | 108.7 | 108.60 | 102.80 | 102.60 | 102.5 | 6.58 | 6.59 | 6.6 | 3.3 | 3.1 |
| 0,0,2022 | 8:17 | eleady | Canaco | 25.20 | 25.20 | 20.20 | 7.80 | 7.80 | 110 | 0.12 | 0.12 | 0.12 | 108.5 | 108.3 | 100100 | 102.40 | 102.20 | 102.0 | 6.58 | 6.58 | 0.0 | 2.9 | 0.11 |
| 5/8/2022 | 8:30 | Cloudy | Surface | 25.10 | 25.10 | 25.10 | 7.99 | 7.99 | 8.0 | 0.16 | 0.16 | 0.16 | 108.7 | 108.9 | 108.53 | 10.25 | 10.27 | 10.2 | 47.84 | 47.81 | 47.8 | 34.8 | 34.7 |
| 5/6/2022 | 8:32 | Cloudy | Surface | 25.10 | 25.10 | 25.10 | 7.99 | 7.99 | 0.0 | 0.16 | 0.16 | 0.10 | 108.2 | 108.3 | 100.55 | 10.20 | 10.21 | 10.2 | 47.84 | 47.85 | 47.0 | 34.6 | 34.7 |
| 8/8/2022 | 11:30 | Claudu | Curtage | 25.70 | 25.70 | 25.70 | 7.69 | 7.69 | 77 | 0.19 | 0.19 | 0.19 | 105.3 | 105.4 | 104.20 | 9.90 | 9.91 | 0.0 | 102.10 | 102.10 | 102.1 | 58.7 | 50.0 |
| 8/8/2022 | 11:32 | Cloudy | Surface | 25.70 | 25.70 | 25.70 | 7.69 | 7.69 | 7.7 | 0.19 | 0.19 | 0.19 | 100.5 | 105.6 | 104.20 | 9.92 | 9.93 | 9.9 | 102.00 | 102.00 | 102.1 | 59.2 | 59.0 |
| 10/0/0000 | 8:30 | | o (| 24.70 | 24.70 | 04.70 | 8.37 | 8.37 | | 0.08 | 0.08 | | 111.7 | 111.8 | | 10.10 | 10.11 | 10.1 | 156.40 | 156.30 | 450.0 | 167.0 | |
| 12/8/2022 | 8:32 | Cloudy | Surface | 24.70 | 24.70 | 24.70 | 8.37 | 8.37 | 8.4 | 0.08 | 0.08 | 0.08 | 111.5 | 111.2 | 111.55 | 10.29 | 10.05 | 10.1 | 156.40 | 155.70 | 156.2 | 169.0 | 168.0 |
| | 8:05 | | | 25.80 | 25.80 | | 8.04 | 8.04 | | 0.27 | 0.27 | | 99.8 | 99.8 | | 8.49 | 8.44 | | 17.96 | 17.98 | | 2.1 | |
| 15/8/2022 | 8:07 | Find | Surface | 25.80 | 25.80 | 25.80 | 8.04 | 8.04 | 8.0 | 0.27 | 0.27 | 0.27 | 99.2 | 99.2 | 99.50 | 8.91 | 8.93 | 8.7 | 17.89 | 17.91 | 17.9 | 2.4 | 2.3 |
| | 9:05 | | | 26.20 | 26.20 | | 8.10 | 8.10 | | 0.21 | 0.21 | | 111.9 | 111.7 | | 9.62 | 9.60 | | 14.22 | 14.25 | | 2.1 | |
| 17/8/2022 | 9:07 | Fine | Surface | 26.20 | 26.20 | 26.20 | 8.10 | 8.10 | 8.1 | 0.21 | 0.21 | 0.21 | 111.5 | 111.1 | 111.55 | 9.58 | 9.54 | 9.6 | 14.35 | 14.45 | 14.3 | 1.5 | - 1.8 |
| | 8:50 | | | 25.70 | 25.70 | | 7.77 | 7.77 | | 0.38 | 0.38 | | 109.3 | 109.5 | | 9.61 | 9.63 | | 35.02 | 35.50 | | 8.8 | |
| 19/8/2022 | 8:52 | Cloudy | Surface | 25.70 | 25.70 | 25.70 | 7.77 | 7.77 | 7.8 | 0.38 | 0.38 | 0.38 | 109.7 | 109.9 | 109.60 | 9.65 | 9.67 | 9.6 | 35.36 | 36.68 | 35.6 | 8.5 | 8.7 |
| | 9:55 | | | 26.90 | 26.90 | | 7.37 | 7.37 | | 0.80 | 0.80 | | 98.3 | 98.6 | | 9.81 | 7.83 | | 13.52 | 13.00 | | 4.3 | |
| 22/8/2022 | 9:57 | Fine | Surface | 29.90 | 29.90 | 28.40 | 7.37 | 7.37 | 7.4 | 0.80 | 0.80 | 0.80 | 98.1 | 98.0 | 98.25 | 7.91 | 7.90 | 8.4 | 13.33 | 13.33 | 13.3 | 4.0 | 4.2 |
| | 9:25 | | | 27.00 | 27.00 | | 7.99 | 7.99 | | 0.43 | 0.43 | | 122.4 | 122.3 | | 9.72 | 9.71 | | 20.60 | 20.60 | | 11.7 | |
| 26/8/2022 | 9:27 | Find | Surface | 27.00 | 27.00 | 27.00 | 7.99 | 7.99 | 8.0 | 0.42 | 0.42 | 0.43 | 122.3 | 121.6 | 122.15 | 9.70 | 9.65 | 9.7 | 20.45 | 20.34 | 20.5 | 11.9 | 11.8 |
| 2 | 8:40 | | | 28.10 | 28.10 | | 7.90 | 7.90 | | 0.43 | 0.43 | | 112.7 | 112.8 | | 8.74 | 8.15 | | 35.05 | 35.00 | | 36.5 | ┢────┥ |
| 29/8/2022 | 8:42 | Fine | Surface | 28.10 | 28.10 | 28.10 | 7.90 | 7.90 | 7.9 | 0.43 | 0.43 | 0.43 | 117.2 | 112.5 | 113.80 | 8.69 | 8.72 | 8.6 | 35.00 | 35.00 | 35.0 | 39.6 | 38.1 |
| | 10:20 | | | 28.40 | 28.40 | | 7.90 | 7.90 | | 0.43 | 0.43 | | 107.3 | 106.5 | | 8.31 | 8.14 | | 24.49 | 24.45 | | 26.8 | <u> </u> |
| 31/8/2022 | | Fine | Surface | | | 28.40 | | | 7.9 | | | 0.43 | | | 107.00 | | | 8.2 | | | 24.4 | | 26.8 |
| | 10:32 | | | 28.40 | 28.40 | | 7.91 | 7.91 | | 0.43 | 0.43 | | 107.2 | 107.0 | | 8.10 | 8.29 | | 24.46 | 24.13 | | 26.8 | |

Remarks:

Single underline denotes exceedance over Action Level. Double underline denotes exceedance over Limit Level.

Water Monitoring Result at Monitoring Station AC1 - Channelized nullah across the Project site (Upstream Reference Station)

| Date | Time | Weater Condition | Sampling Depth m | | er Temp °C lue | erature | 1/- | pH - | Average | 1/2 | Salini ppt | | | O Satur % | | 1/2 | DO mg/L | | | Turbic NTU | J | Suspend m | g/L |
|-----------|------|---------------------|---------------------|----|----------------------|---------|-----|----------|---------|-----|---------------|---------|----|--------------|---------|---------|------------|---------|----|---------------|---------|--------------|--------|
| | - | | | va | iue - | Average | va | lue - | Average | va | lue | Average | va | lue - | Average | va - | lue - | Average | Va | alue - | Average | Value | Averag |
| 1/8/2022 | - | Fine | - | - | - | - | - | - | | - | - | - | - | - | | - | - | - | - | - | | - | |
| | - | | | - | - | | - | - | | - | - | | - | - | | - | - | | - | - | | - | |
| 3/8/2022 | - | Cloudy | - | - | - | - | - | - | | - | - | - | - | - | | - | - | - | - | - | | - | |
| 5/8/2022 | - | Cloudy | _ | - | - | - | - | - | | - | - | _ | - | - | | - | - | - | - | - | _ | - | |
| 0/0/2022 | - | Cloudy | | - | - | | - | - | | - | - | | - | - | | - | - | | - | - | | - | |
| 8/8/2022 | - | Cloudy | - | - | - | - | - | - | | - | - | - | - | - | | - | - | - | - | - | | - | |
| | - | | | - | - | | - | - | | - | - | | - | - | | - | - | | - | - | | - | |
| 12/8/2022 | - | Cloudy | - | - | - | - | - | - | | - | - | - | - | - | | - | - | - | - | - | | - | |
| | - | | | - | - | | - | - | | - | - | | - | - | | - | - | | - | - | | - | |
| 15/8/2022 | - | Find | - | - | - | - | - | - | - | - | - | - | - | - | | - | - | - | - | - | | - | |
| | _ | | | - | - | | - | - | | - | - | | - | - | | - | - | | - | - | | - | |
| 17/8/2022 | - | Fine | - | - | - | - | - | - | | - | - | - | - | - | | - | - | - | - | - | | - | |
| | - | | | - | - | | - | - | | - | - | | - | - | | - | - | | - | - | | - | |
| 19/8/2022 | - | Cloudy | - | - | - | - | - | - | | - | - | - | - | - | | - | - | - | - | - | | - | - |
| 22/8/2022 | - | Fine | - | - | - | - | - | - | _ | - | - | - | - | - | _ | - | - | - | - | - | | - | |
| | - | | | - | - | | - | - | | - | - | | - | - | | - | - | | - | - | | - | |
| 26/8/2022 | - | Find | - | - | - | - | - | - | | - | - | - | - | - | | - | - | - | - | - | | - | |
| | - | | | - | - | | - | - | | - | - | | - | - | | - | - | | - | - | | - | |
| 29/8/2022 | - | Fine | - | - | - | - | - | - | | - | - | - | - | - | | - | - | - | - | - | | - | |
| | - | | | - | - | | - | - | | - | - | | - | - | | - | - | | - | - | | - | |
| 31/8/2022 | - | Fine | - | - | - | - | - | - | | - | - | - | - | - | | - | - | - | - | - | | - | |

Remarks:

Upstream Monitoring Station (Monitoring Station AC1) would be taken as reference for exceedance investigation only.

Water Monitoring Result at Monitoring Station AC2 - Channelized nullah across the Project site (Upstream Reference Station)

| Date | Time | Weater Condition | Sampling Depth m | | er Temp °C | | Va | pH - | | | Salini ppt | , | | O Satur % | | Va | DO mg/L | | Vie | Turbidity NTU | Average | mg | |
|-----------|----------------|---------------------|---------------------|----------------|----------------|---------|--------------|--------------|---------|------|---------------|---------|----------------|----------------|---------|--------------|--------------|---------|-------|------------------|---------|--------------|----------|
| | 40.00 | | | | | Average | | lue | Average | | alue | Average | | alue | Average | | lue | Average | | lue | Average | | Average |
| 1/8/2022 | 12:00 12:02 | Fine | Surface | 26.80 26.80 | 26.80 26.80 | 26.80 | 7.56 7.56 | 7.56 7.56 | 7.6 | 0.02 | 0.02 | 0.02 | 110.9 110.7 | 110.8 110.5 | 110.73 | 9.95 9.93 | 9.94 9.91 | 9.9 | 8.33 | 8.54 8.33 | 8.4 | 61.5 20.4 | 41.0 |
| | | | | | | | | | | | | | | | | | | | | | | | <u> </u> |
| 3/8/2022 | 8:55 | Cloudy | Surface | 24.80 | 24.80 | 24.80 | 7.57 | 7.57 | 7.6 | 0.01 | 0.01 | 0.01 | 104.4 | 104.4 | 104.30 | 9.60 | 9.65 | 9.6 | 4.87 | 4.86 | 4.8 | 52.30 | 33.0 |
| | 8:57 | | | 24.80 | 24.80 | | 7.57 | 7.57 | | 0.01 | 0.01 | | 104.2 | 104.2 | | 9.58 | 9.58 | | 4.85 | 4.80 | | 13.70 | |
| 5/8/2022 | 9:05 | Cloudy | Surface | 23.90 | 23.90 | 23.90 | 7.23 | 7.23 | 7.2 | 0.03 | 0.03 | 0.03 | 107.0 | 107.2 | 107.13 | 10.05 | 10.07 | 10.1 | 27.35 | 27.35 | 27.3 | 14.9 | 14.7 |
| 0/0/2022 | 9:07 | cloudy | Cundoc | 23.90 | 23.90 | 20.00 | 7.23 | 7.23 | 1.2 | 0.03 | 0.03 | 0.00 | 107.1 | 107.2 | 107.10 | 10.06 | 10.07 | 10.1 | 27.30 | 27.28 | 21.0 | 14.5 | 14.7 |
| 0/0/2022 | 10:05 | Claudu | Surface | 24.80 | 24.80 | 24.80 | 7.10 | 7.10 | 74 | 0.05 | 0.05 | 0.05 | 100.8 | 100.9 | 100.02 | 8.65 | 8.67 | 0.7 | 24.18 | 24.30 | 24.2 | 25.9 | 25.0 |
| 8/8/2022 | 10:07 | Cloudy | Surface | 24.80 | 24.80 | 24.80 | 7.10 | 7.10 | 7.1 | 0.05 | 0.05 | 0.05 | 100.9 | 100.7 | 100.83 | 8.66 | 8.64 | 8.7 | 24.24 | 24.25 | 24.2 | 25.2 | - 25.6 |
| 10/0/0000 | 8:55 | | o (| 23.70 | 23.70 | 00.70 | 7.66 | 7.66 | | 0.02 | 0.02 | | 110.6 | 110.8 | | 9.90 | 9.92 | | 19.95 | 19.95 | 40.0 | 5.0 | |
| 12/8/2022 | 8:57 | Cloudy | Surface | 23.70 | 23.70 | 23.70 | 7.66 | 7.66 | 7.7 | 0.02 | 0.02 | 0.02 | 110.2 | 110.9 | 110.63 | 9.86 | 9.95 | 9.9 | 19.87 | 19.90 | 19.9 | 4.7 | 4.9 |
| | 10:15 | | | 25.00 | 25.00 | | 7.65 | 7.65 | | 0.05 | 0.05 | | 100.1 | 100.1 | | 9.58 | 9.62 | | 14.33 | 14.35 | | 4.3 | |
| 15/8/2022 | 10:17 | Find | Surface | 25.00 | 25.00 | 25.00 | 7.60 | 7.60 | 7.6 | 0.05 | 0.05 | 0.05 | 100.2 | 100.2 | 100.15 | 9.59 | 9.61 | 9.6 | 14.38 | 14.32 | 14.3 | 5.1 | 4.7 |
| | 9:40 | | | 25.40 | 25.40 | | 7.54 | 7.54 | | 0.03 | 0.03 | | 105.2 | 105.0 | | 9.38 | 9.36 | | 11.76 | 11.76 | | 3.3 | |
| 17/8/2022 | 9:42 | Fine | Surface | 25.40 | 25.40 | 25.40 | 7.54 | 7.54 | 7.5 | 0.03 | 0.03 | 0.03 | 105.0 | 105.1 | 105.08 | 9.36 | 9.37 | 9.4 | 11.73 | 11.70 | 11.7 | 4 | 3.7 |
| | 10:15 | | | 25.40 | 25.40 | | 7.71 | 7.71 | | 0.06 | 0.06 | | 109.4 | 109.3 | | 8.96 | 8.95 | | 16.63 | 16.60 | | 8.6 | <u> </u> |
| 19/8/2022 | 10:17 | Cloudy | Surface | 25.40 | 25.40 | 25.40 | 7.71 | 7.71 | 7.7 | 0.06 | 0.06 | 0.06 | 109.0 | 109.1 | 109.20 | 8.92 | 8.93 | 8.9 | 16.59 | 16.47 | 16.6 | 8.9 | 8.8 |
| | 9:10 | | | 26.00 | 26.00 | | 7.42 | 7.42 | | 0.06 | 0.06 | | 112.3 | 112.2 | | 9.10 | 9.09 | | 15.55 | 15.56 | | 35.6 | · |
| 22/8/2022 | 9:12 | Fine | Surface | 26.00 | 26.00 | 26.00 | 7.42 | 7.42 | 7.4 | 0.06 | 0.06 | 0.06 | 112.0 | 112.5 | 112.25 | 9.07 | 9.12 | 9.1 | 15.78 | 15.89 | 15.7 | 77.3 | - 56.5 |
| | 9:35 | | | 25.60 | 25.60 | | 7.86 | 7.86 | | 0.06 | 0.06 | | 100.7 | 100.7 | | 8.21 | 8.72 | | 4.69 | 4.72 | | 2.3 | |
| 26/8/2022 | 9:37 | Find | Surface | 25.60 | 25.60 | 25.60 | 7.86 | 7.86 | 7.9 | 0.06 | 0.06 | 0.06 | 100.9 | 100.5 | 100.70 | 8.23 | 8.19 | 8.3 | 4.80 | 4.80 | 4.8 | 2.2 | 2.3 |
| 00/0/0000 | 9:15 | | o (| 27.10 | 27.10 | 07.40 | 7.95 | 7.95 | 7.05 | 0.05 | 0.05 | 0.05 | 110.6 | 110.9 | | 8.75 | 8.77 | 0.75 | 7.08 | 7.09 | - 10 | 31.8 | |
| 29/8/2022 | 9:17 | Fine | Surface | 27.10 | 27.10 | 27.10 | 7.95 | 7.95 | 7.95 | 0.05 | 0.05 | 0.05 | 110.4 | 110.5 | 110.60 | 8.73 | 8.74 | 8.75 | 7.02 | 7.21 | 7.10 | 14.7 | - 23.3 |
| | 11:30 | | | 27.50 | 27.50 | | 7.90 | 7.90 | | 0.03 | 0.03 | | 101.5 | 101.6 | | 8.00 | 8.01 | | 5.35 | 5.34 | | 9.2 | <u> </u> |
| 31/8/2022 | 11:02 | Fine | Surface | 27.50 | 27.50 | 27.50 | 7.90 | 7.90 | 7.90 | 0.03 | 0.03 | 0.03 | 101.9 | 101.8 | 101.70 | 8.03 | 8.02 | 8.02 | 5.42 | 5.49 | 5.40 | 4.9 | 7.1 |

Remarks:

Upstream Monitoring Station (Monitoring Station AC2) would be taken as reference for exceedance investigation only.

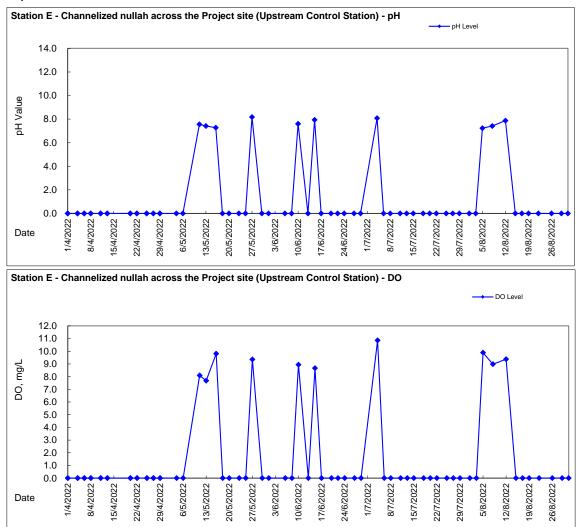
Water Monitoring Result at Monitoring Station AC3 - Channelized nullah across the Project site (Upstream Reference Station)

| Date | Time | Weater Condition | Sampling Depth | Wat | er Temp °C | perature | | pH - | | | Salini ppt | ty | D | O Satur % | ation | | DO mg/L | | | Turbid NTU | | | ded Solids g/L |
|-----------|-------|---------------------|----------------|-------|---------------|----------|------|---------|---------|------|---------------|---------|-------|--------------|---------|------|------------|---------|-------|---------------|---------|-------|-------------------|
| | | | m | Va | lue | Average | Va | lue | Average | Va | | Average | Va | lue | Average | Va | lue | Average | Va | lue | Average | Value | Average |
| 1/8/2022 | - | Fine | Surface | - | - | - | - | - | - | - | - | - | - | - | - | - | - | - | - | - | · - | - | |
| 3/8/2022 | - | Cloudy | Surface | - | - | | - | - | | - | - | | - | - | | - | - | | - | - | | - | |
| | - | , | | - | - | | - | - | | - | - | | - | - | | - | - | | - | - | | - | |
| 5/8/2022 | 9:20 | Cloudy | Surface | 23.90 | 23.90 | 23.9 | 7.25 | 7.25 | 7.3 | 0.03 | 0.03 | 0.0 | 105.3 | 105.2 | 105.4 | 9.01 | 9.00 | 9.0 | 24.00 | 23.99 | 24.0 | 16 | 16.3 |
| 5/6/2022 | 9:22 | Cloudy | Surface | 23.90 | 23.90 | 23.5 | 7.25 | 7.25 | 7.5 | 0.03 | 0.03 | 0.0 | 105.5 | 105.7 | 105.4 | 9.03 | 9.05 | 5.0 | 23.98 | 23.95 | 24.0 | 16.5 | 10.5 |
| 8/8/2022 | 10:15 | Cloudy | Surface | 24.60 | 24.60 | 24.6 | 7.58 | 7.58 | 7.6 | 0.05 | 0.05 | 0.1 | 101.0 | 101.5 | 101.3 | 8.77 | 8.83 | 8.8 | 23.02 | 23.62 | 23.3 | 7.6 | 7.4 |
| 0,0,2022 | 10:17 | ciculy | Cuildos | 24.60 | 24.60 | 2 | 7.58 | 7.58 | | 0.05 | 0.05 | 0.11 | 101.2 | 101.3 | 10110 | 8.79 | 8.80 | 0.0 | 23.02 | 23.62 | 2010 | 7.1 | |
| 12/8/2022 | 9:05 | Cloudy | Surface | 23.80 | 23.80 | 23.8 | 7.59 | 7.59 | 7.6 | 0.03 | 0.03 | 0.0 | 108.0 | 108.2 | 108.6 | 9.36 | 9.38 | 9.4 | 17.38 | 17.39 | 17.4 | 5.1 | 5.4 |
| 12/0/2022 | 9:07 | Cloudy | Gunace | 23.80 | 23.80 | 20.0 | 7.54 | 7.54 | 7.0 | 0.03 | 0.03 | 0.0 | 109.5 | 108.7 | 100.0 | 9.41 | 9.42 | 5.5 | 17.39 | 17.39 | 17.4 | 5.6 | 3.4 |
| 15/8/2022 | - | Find | Surface | - | - | - | - | - | - | - | - | _ | - | - | _ | - | - | _ | - | - | _ | - | - |
| 13/0/2022 | - | | Gunace | - | - | - | - | - | | - | - | _ | - | - | - | - | - | - | - | - | | - | |
| 17/8/2022 | - | Fine | Surface | - | - | _ | - | - | | - | - | _ | - | - | _ | - | - | _ | - | - | _ | - | _ |
| 17/0/2022 | - | 1 IIIe | Sullace | - | - | - | - | - | | - | - | _ | - | - | - | - | - | - | - | - | | - | |
| 19/8/2022 | - | Cloudy | Surface | - | - | | - | - | _ | - | - | | - | - | _ | - | - | _ | - | - | _ | - | |
| 19/0/2022 | - | Cloudy | Sullace | - | - | - | - | - | | - | - | _ | - | - | - | - | - | - | - | - | | - | |
| 22/8/2022 | - | 19:12 | Surface | - | - | _ | - | - | | - | - | | - | - | _ | - | - | _ | - | - | | - | |
| 22/0/2022 | - | 13.12 | Sullace | - | - | - | - | - | | - | - | _ | - | - | - | - | - | - | - | - | | - | |
| 26/8/2022 | - | Find | Surface | - | - | _ | - | - | _ | - | - | _ | - | - | _ | - | - | _ | - | - | _ | - | _ |
| 20/0/2022 | - | T IIIQ | Ounade | - | - | - | - | - | - | - | - | _ | - | - | - | - | - | _ | - | - | | - | - |
| 29/8/2022 | - | Fine | Surface | - | - | - | - | - | | - | - | | - | - | - | - | - | - | - | - | | - | _ |
| | - | 1 110 | Cuildos | - | - | | - | - | | - | - | | - | - | | - | - | | - | - | | - | _ |
| 31/8/2022 | - | Fine | Surface | - | - | - | - | - | _ | - | - | - | - | - | - | - | - | - | - | - | | - | _ |
| ONOLOLL | - | 1 110 | Cundoo | - | - | | - | - | | - | - | | - | - | | - | - | | - | - | | - | |

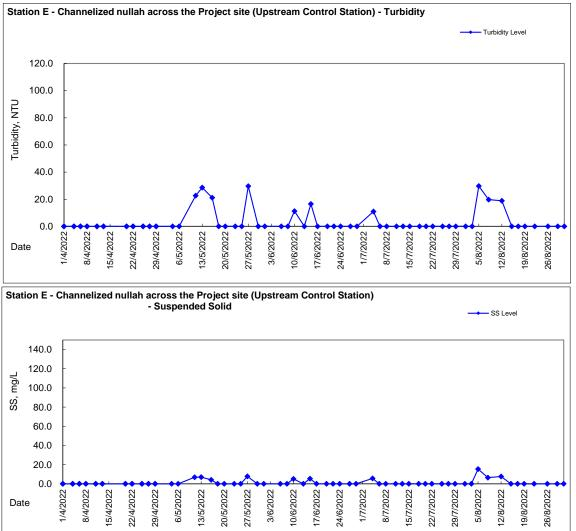
Remarks:

Upstream Monitoring Station (Monitoring Station AC3) would be taken as reference for exceedance investigation only.











8.0

6.0

4.0

2.0

Date

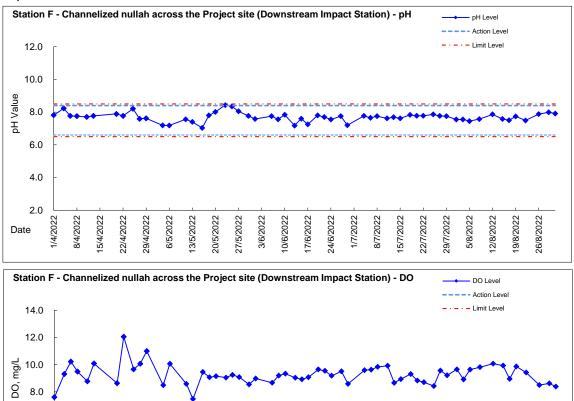
1/4/2022

15/4/2022

22/4/2022 29/4/2022 6/5/2022 13/5/2022 20/5/2022

8/4/2022

Graphic Presentation of WQM Result



17/6/2022 24/6/2022

3/6/2022 10/6/2022

27/5/2022

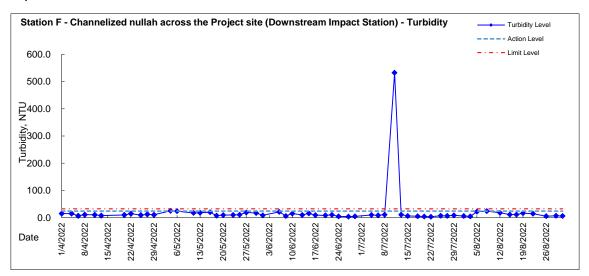
1/7/2022

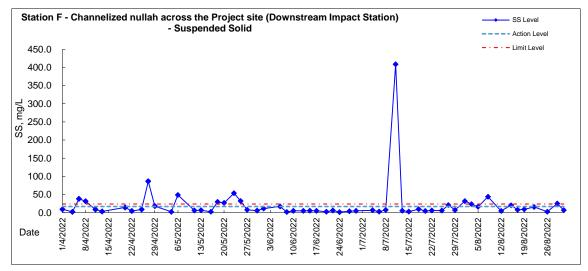
8/7/2022 15/7/2022 22/7/2022 29/7/2022 5/8/2022 26/8/2022

19/8/2022

12/8/2022

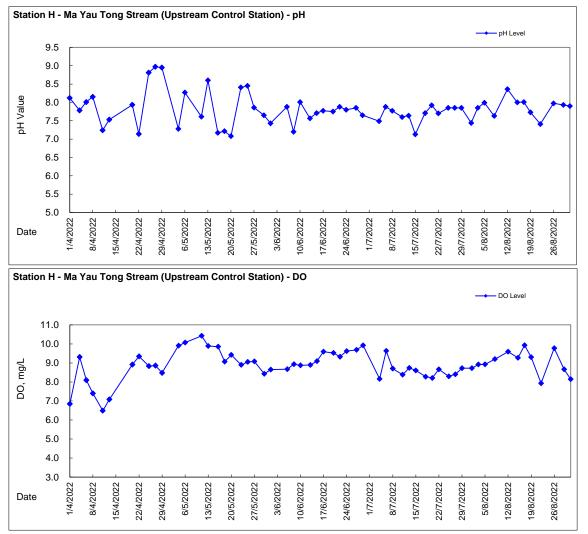




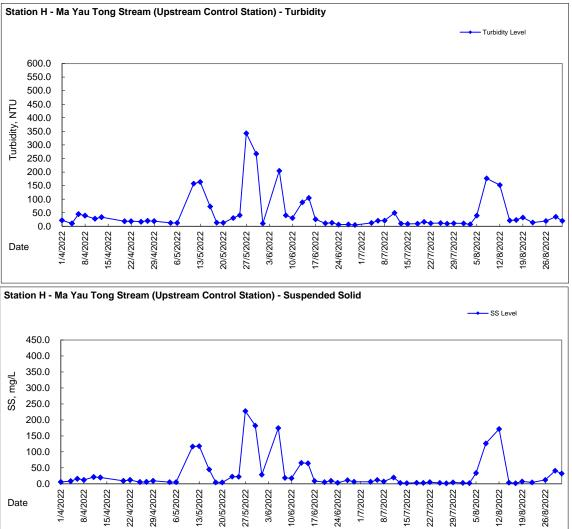




Graphic Presentation of WQM Result









40.0 20.0

0.0

Date

1/4/2022

15/4/2022 22/4/2022 29/4/2022 6/5/2022

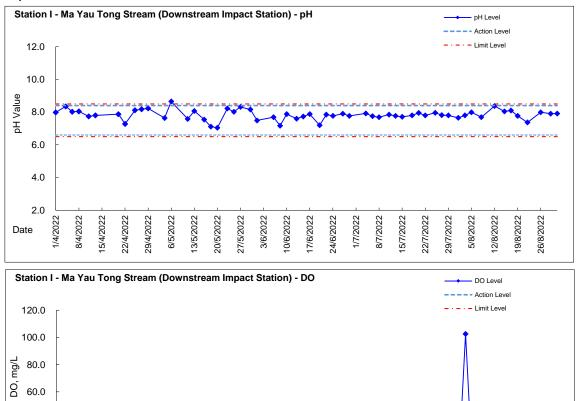
8/4/2022

15/7/2022

22/7/2022 29/7/2022 5/8/2022 12/8/2022 19/8/2022 26/8/2022 26/8/2022

1/7/2022 8/7/2022

Graphic Presentation of WQM Result



3/6/2022

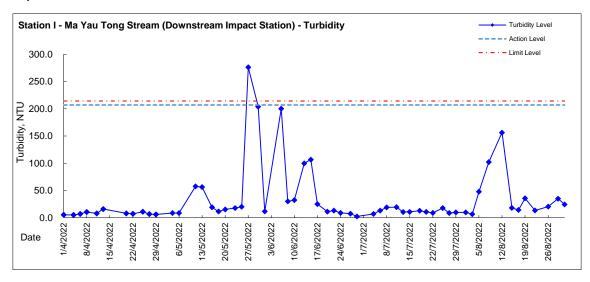
10/6/2022 17/6/2022 24/6/2022

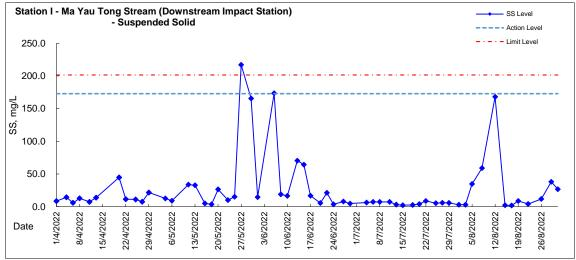
20/5/2022

27/5/2022

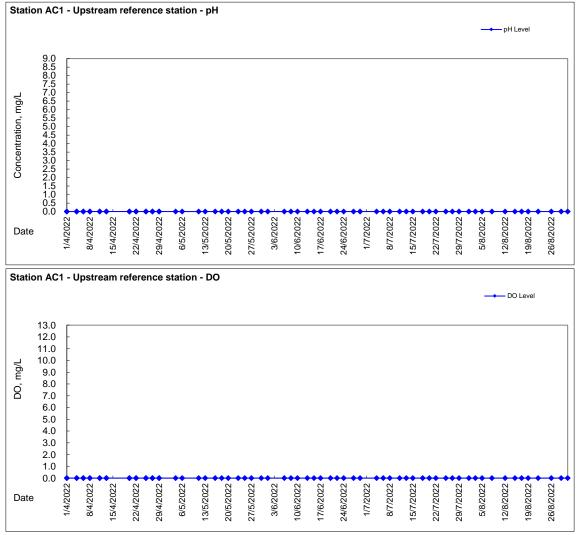
13/5/2022













0.0

Date

1/4/2022

8/4/2022 15/4/2022 29/4/2022 6/5/2022 13/5/2022

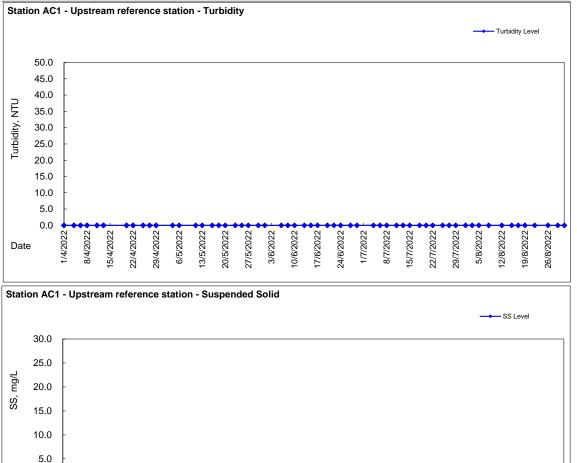
22/4/2022

27/5/2022 3/6/2022 10/6/2022 24/6/2022 24/6/2022 8/7/2022 8/7/2022 22/7/2022 22/7/2022

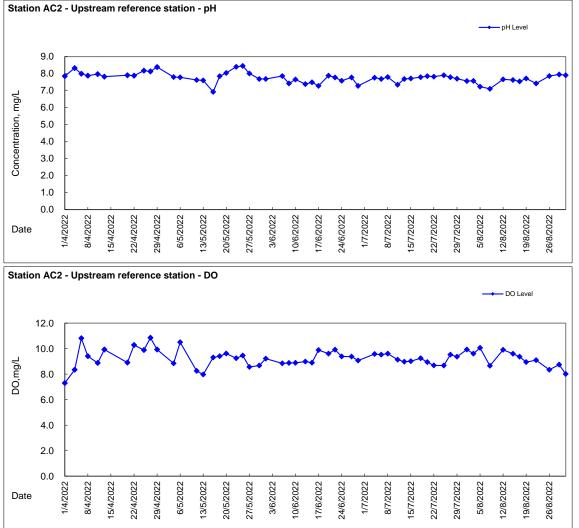
20/5/2022

5/8/2022 12/8/2022 19/8/2022 26/8/2022

29/7/2022

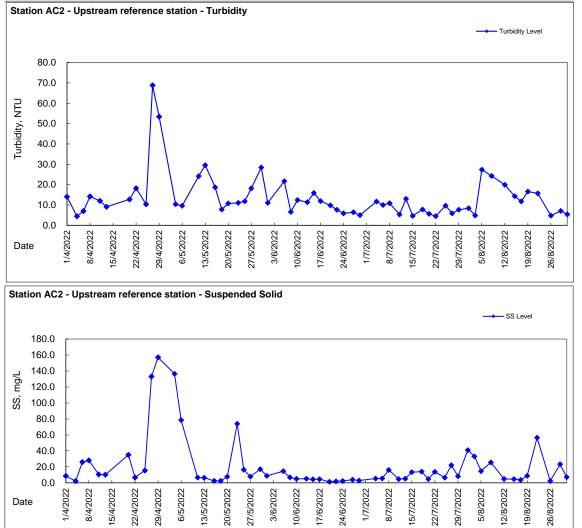






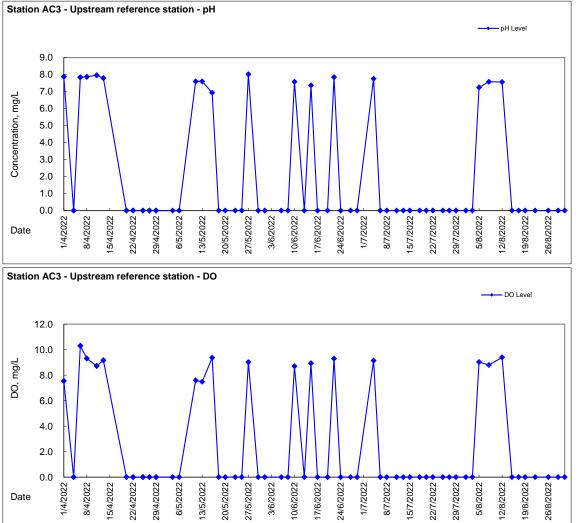


Graphic Presentation of WQM Result





Graphic Presentation of WQM Result





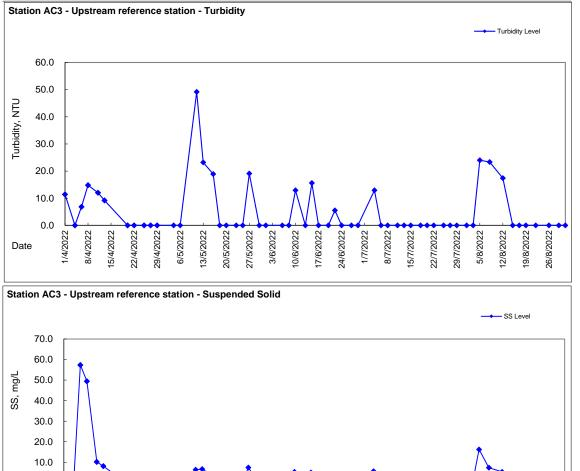
0.0

Date

1/4/2022

8/4/2022 15/4/2022 22/4/2022 29/4/2022 6/5/2022 13/5/2022

Graphic Presentation of WQM Result



10/6/2022

27/5/2022 3/6/2022

20/5/2022

17/6/2022 •

24/6/2022

1/7/2022

8/7/2022 15/7/2022 22/7/2022 29/7/2022 5/8/2022 19/8/2022 26/8/2022

12/8/2022



Appendix 5.5

Monthly Summary Waste Flow Table

Development of Anderson Road Quarry Site - Road Improvement Works and Pedestrian Connectivity Facilities Works Phase 2A

| | | Actual Quan | tities of Inert C&I | O Materials Genera | ted Monthly | | | Actual Quantities | of C&D Wastes (| Generated Monthly | |
|-----------|-----------------------------|-------------------------------------------|-------------------------------------------|---------------------------------------------|----------------------------|--------------------------|--------------|-------------------------------|-----------------------|--------------------------------|--------------------------------|
| Month | Total Quantity Generated | Hard Rock and Large Broken Concrete | Reused in the Contract (see Note 6) | Reused in other Projects (see Note 6) | Disposed as Public Fill | Imported Fill | Metals | Paper/ cardboard packaging | Plastics (see Note 3) | Chemical Waste (see Note 5) | Others, e.g. general refuse |
| | (in '000m ³) | (in '000m ³) | (in '000m ³) | (in '000m ³) | (in '000m ³) | (in '000m ³) | (in '000 kg) | (in '000kg) | (in '000kg) | (in '000kg) | (in '000m ³) |
| Jan | 1.587 | 0.000 | 0.441 | 0.000 | 1.146 | 0.000 | 0.003 | 0.000 | 0.003 | 0.000 | 0.052 |
| Feb | 1.039 | 0.000 | 0.200 | 0.000 | 0.839 | 0.000 | 0.000 | 0.000 | 1.694 | 0.000 | 0.016 |
| Mar | 1.261 | 0.000 | 0.090 | 0.000 | 1.171 | 0.000 | 0.000 | 0.000 | 0.434 | 0.000 | 0.041 |
| Apr | 1.200 | 0.000 | 0.460 | 0.000 | 0.740 | 0.000 | 0.002 | 0.099 | 0.523 | 0.000 | 0.008 |
| May | 1.087 | 0.000 | 0.094 | 0.000 | 0.993 | 0.000 | 0.000 | 0.000 | 1.456 | 0.070 | 0.016 |
| Jun | 0.976 | 0.000 | 0.014 | 0.265 | 0.697 | 0.000 | 0.000 | 0.000 | 0.602 | 0.000 | 0.013 |
| Sub-total | 7.149 | 0.000 | 1.299 | 0.265 | 5.586 | 0.000 | 0.005 | 0.099 | 4.712 | 0.070 | 0.146 |
| Jul | 1.594 | 0.000 | 0.067 | 0.495 | 1.032 | 0.000 | 0.000 | 0.000 | 1.778 | 0.000 | 0.013 |
| Aug | 1.913 | 0.000 | 0.187 | 0.954 | 0.772 | 0.000 | 0.002 | 0.092 | 1.601 | 0.000 | 0.012 |
| Sep | | | | | | | | | | | |
| Oct | | | | | | | | | | | |
| Nov | | | | | | | | | | | |
| Dec | | | | | | | | | | | |
| Total | 10.656 | 0.000 | 1.553 | 1.714 | 7.389 | 0.000 | 0.007 | 0.191 | 8.091 | 0.070 | 0.172 |

Monthly Summary Waste Flow Table for <u>2022</u> (year)

Notes:

(1) The performance targets are given in PS Clause 1.129 (4).

(2) The waste flow table shall also include C&D materials that are specified in the Contract to be imported for use at the Site.

(3) Plastics refer to plastic bottles/containers, plastic sheets/foam from packaging material and waste will be collected by recycler for recycling.

(4) Use the conversion factor, density of general refuse (1 t/m^3) and inert C&D materials (2 t/m^3) .

(5) Use the conversion factor for chemical waste (0.88kg/L).

(6) Assume a dump truck delivers 7.5 m^3 material in 1 trip.



Appendix 6.1

Event Action Plans



Event and Action Plan for Construction Noise

| EVENT | | ACTION | |
|--------------------------------|---------------------------------------------------------------------------------------------------------------------------------------------------------------------------------------------------------------------------------------------------------------------------------------------------------------------------------------------------------------------------------------------------------------------------------------------------------------------------------------------------------------------------------------------------------------------------------------------|----------------------------------------------------------------------------------------------------------------------------------------------------------------------------------------------------------------------------------------------------------------------------------------------------------------------------------------------------------------------------------------------------------------------------------------------------------------------------------------------------------------------------------------------------------------------------------------------------------------------------------------------------------------------------------------------------------------------------------------------|--------------------------------------------------------------------------------------------------------------------------------------------------------------------------------------------------------------------------------------------------------------------------------------------------------------------------------------------------------------------------------------------------------------------------------------|
| | ET | IEC ER | CONTRACTOR |
| Action Level being exceeded | Notify ER, IEC and Contractor; Carry out investigation; Report the results of investigation to the IEC, ER and Contractor; Discuss with the IEC and Contractor on remedial measures required; Increase monitoring frequency to check mitigation effectiveness. | Review the investigation results submitted by the ET; Review the proposed remedial measures by the Contractor and advise the ER accordingly; Advise the ER on the effectiveness of the proposed remedial measures. Confirm receipt of notification of failure in writing; Notify Contractor; Require Contractor to propose remedial measures for the analyzed noise problem; Ensure remedial measures are properly implemented. | Submit noise mitigation proposals to ET Leader / ER; Implement noise mitigation proposals. |
| Limit Level being exceeded | Inform IEC, ER, Contractor and EPD; Repeat measurements to confirm findings; Increase monitoring frequency; Identify source and investigate the cause of exceedance; Carry out analysis of Contractor's working procedures; Discuss with the IEC, Contractor and ER on remedial measures required; Assess effectiveness of Contractor's remedial actions and keep IEC, EPD and ER informed of the results; If exceedance stops, cease additional monitoring. | Discuss amongst ER, ET, and Contractor on the potential remedial actions; Review Contractor's remedial actions whenever necessary to assure their effectiveness and advise the ER accordingly. Confirm receipt of notification of failure in writing; Notify Contractor; In consolidation with the IEC, agree with the Contractor on the remedial measures to be implemented; Supervise the implementation of remedial measures; If exceedance continues, consider stopping the Contractor to continue working on that portion of work which causes the exceedance until the exceedance is abated. | Take immediate action to avoid further exceedance; Submit proposals for remedial actions to IEC and ER within 3 working days of notification; Implement the agreed proposals; Submit further proposal if problem still not under control; Stop the relevant portion of works as instructed by the ER until the exceedance is abated. |



Event and Action Plan for Construction Air Quality

| | | ACTION | | |
|---------------------------------------------------------|------------------------------------------------------------------------------------------------------------------------------------------------------------------------------------------------------------------------------------------------------------------------------------------------------------------------------------------------------------------------------------------------------------------------------------------------------------------------------------------------|-------------------------------------------------------------------------------------------------------------------------------------------------------------------------------------------------------------------------------------------------------------------------------------------------------------------------------------------------------------|---------------------------------------------------------------------------------------------------------------------------------------------------------------------------------------------------------------------------------------------------------------------------------------------------------------------------------------------------------------------------|-----------------------------------------------------------------------------------------------------------------------------------------------------------------------------------------------------------------------------------------------------------------------------------------------------------------------------------|
| EVENT | ET | IEC | ER | CONTRACTOR |
| ACTION LEVEL | | | | |
| 1. Exceedance for one sample | Identify source, investigate the causes of exceedance and propose remedial measures; Inform Contractor, IEC and ER; Repeat measurement to confirm finding; Increase monitoring frequency to daily. | Check monitoring data submitted by ET; Check Contractor's working method; and Review and advise the ET and ER on the effectiveness of the proposed remedial measures. | 1. Notify Contractor. | Identify source(s), investigate the causes of exceedance and propose remedial measures; Implement remedial measures; and Amend working methods agreed with the ER as appropriate |
| 2. Exceedance for two or more consecutive samples | Identify source; Inform Contractor, IEC and ER; Advise the Contractor and ER on the effectiveness of the proposed remedial measures; Repeat measurements to confirm findings; Increase monitoring frequency to daily; Discuss with IEC and Contractor on remedial actions required; If exceedance continues, arrange meeting with Contractor, IEC and ER; If exceedance stops, cease additional monitoring. | Check monitoring data submitted by ET; Check Contractor's working method; Discuss with ET, ER and Contractor on possible remedial measures; Advise the ET and ER on the effectiveness of the proposed remedial measures; Supervise Implementation of remedial measures. | Confirm receipt of notification of exceedance in writing; Notify Contractor; Ensure remedial measures properly implemented. If exceedance continues, consider what portion of the work is responsible and instruct the Contractor to stop that portion of work until the exceedance is abated. | Identify source and investigate the causes of exceedance; Submit proposals for remedial measures to the ER with a copy to ET and IEC within three working days of notification; Implement the agreed proposals; and Amend proposal as appropriate. |



Event and Action Plan for Construction Air Quality (Con't)

| | ACTION | | | | | | | |
|------------------------------------------------------------|------------------------------------------------------------------------|------------------------------------------------------------------------------------------------------------------------------------------------------------------------------------------------------------------------------------------------------------------------------------------------------------------------------------------------------------------------------------------------------------------------------------------------------------------------------------------------------------------------------------------|-------------------------------------------------------------------------------------------------------------------------------------------------------------------------------------------------------------------------------------------------------------------------------------------------------------------------------------------------------------------------|----------------------|---------------------------------------------------------------------------------------------------------------------------------------------------------------------------------------------------------------|------------------------------------------------------------------------------------|-----------------------------------------------------------------------------------------------------------------------------------------------------------------------------------------------------------------------------------------------------------------------------------------------------------------------------------------------------------------|--|
| EVENT | ET | • | IEC | EF | र | CC | ONTRACTOR | |
| LIMIT LEVEL | | | | | | | | |
| 1. Exceedance for one sample | 1. 2. 3. 4. 5. | Identify source, investigate the causes of exceedance and propose remedial measures; Inform Contractor, IEC, ER, and EPD; Repeat measurement to confirm finding; Increase monitoring frequency to daily; Assess effectiveness of Contractor's remedial actions and keep IEC, EPD and ER informed of the results. | Check monitoring data submitted by ET; Check Contractor's working method; Discuss with ET and Contractor on possible remedial measures; Advise the ER on the effectiveness of the proposed remedial measures; Supervise implementation of remedial measures. | 1. 2. 3. | of exceedance in writing; | 1. 2. 3. 4. 5. | investigate the causes of exceedance; Take immediate action to avoid further exceedance; Submit proposals for remedial measures to ER with a copy to ET and IEC within three working days of notification; Implement the agreed proposals; and | |
| 2. Exceedance for two or more consecutive samples | 1. 2. 3. 4. 5. 6. 7. 8. 9. | Notify IEC, ER, Contractor and EPD; Identify source; Repeat measurement to confirm findings; Increase monitoring frequency to daily; Carry out analysis of Contractor's working procedures to determine possible mitigation to be implemented; Arrange meeting with IEC and ER to discuss the remedial actions to be taken; Assess effectiveness of Contractor's remedial actions and keep IEC, EPD and ER informed of the results; If exceedance stops, cease additional monitoring. | Check monitoring data submitted by the ET; Discuss amongst ER, ET, and Contractor on the potential remedial actions; Review Contractor's remedial actions whenever necessary to assure their effectiveness and advise the ER accordingly; Supervise the implementation of remedial measures. | 1. 2. 3. 4. | of exceedance in writing; In consultation with the ET and IEC, agree with the Contractor on the remedial measures to be implemented; Supervise the implementation of remedial measures; and | 1. 2. 3. 4. 5. 6. | investigate the causes of exceedance; Take immediate action to avoid further exceedance; Submit proposals for remedial measures to the ER with a copy to the IEC and ET within three working days of notification; Implement the agreed proposals; Revise and resubmit proposals if problem still not under control; and | |



Event and Action Plan for Water Quality

| EVENT | ACTION | | | | | | |
|------------------------------------------------------------------------------------|-------------------------------------------------------------------------------------------------------------------------------------------------------------------------------------------------------------------------------------------------------------------------------------------------------------------------------------------------------------------------------------------------------------------------------------------------------------------------------------------------------------------------------------------------------|--------------------------------------------------------------------------------------------------------------------------------------------------------------------------------------------------------------------------------------------------------------------------------------------------|--------------------------------------------------------------------------------------------------------------------------------------------------------------------------------------------------------------------------------------------------------|----------------------------------------------------------------------------------------------------------------------------------------------------------------------------------------------------------------------------------------------------------------------------------------------------------------------------------------------------------------------------------------------------------------------------|--|--|--|
| | ET | IEC | ER | CONTRACTOR | | | |
| ACTION LEVEL | | | | | | | |
| Action level being exceeded by one sampling day | Repeat in situ measurement to confirm findings; Identify reasons for noncompliance and source(s) of impact; Inform IEC and Contractor; Check monitoring data, all plant, equipment and Contractor's working methods; Discuss mitigation measures with IEC, ER and Contractor; Repeat measurement on next day of exceedance. | Discuss with ET, ER and Contractor on the mitigation measures; Review proposals on mitigation measures submitted by Contractor and advise the ER accordingly; Assess the effectiveness of the implemented mitigation measures. | Discuss with ET, IEC and Contractor on the proposed mitigation measures; Make agreement on the mitigation measures to be implemented. Supervise the implementation of remedial measures. | Inform the ER and confirm notification of the noncompliance in writing; Rectify unacceptable practice; Check all plant and equipment; Consider changes of working methods; Discuss with ET, ER and IEC and propose mitigation measures to IEC and ER; Implement the agreed mitigation measures. | | | |
| Action level being exceeded by more than one consecutive sampling days | Repeat in situ measurement to confirm findings; Identify reasons for noncompliance and source(s) of impact; Inform IEC and Contractor; Check monitoring data, all plant, equipment and Contractor's working methods; Discuss mitigation measures with IEC, ER and Contractor; Ensure mitigation measures are implemented; Prepare to increase the monitoring frequency to daily; Repeat measurement on next day of exceedance. | Discuss with ET, ER and Contractor on the mitigation measures; Review proposals on mitigation measures submitted by Contractor and advise the ER accordingly; Assess the effectiveness of the implemented mitigation measures. | Discuss with ET, IEC and Contractor on the proposed mitigation measures; Make agreement on the mitigation measures to be implemented; Supervise the implementation of remedial measures. | Inform the ER and confirm notification of the noncompliance in writing; Rectify unacceptable practice; Check all plant and equipment; Consider changes of working methods; Discuss with ET, ER and IEC and propose mitigation measures to IEC and ER within three working days; Implement the agreed mitigation measures. | | | |



Event and Action Plan for Water Quality (cont'd)

| EVENT | ACTION | | | | | | |
|-----------------------------------------------------------------------------------|---------------------------------------------------------------------------------------------------------------------------------------------------------------------------------------------------------------------------------------------------------------------------------------------------------------------------------------------------------------------------------------------------------------------------------------------------------------------------------------------------------------------------------------------------------|--------------------------------------------------------------------------------------------------------------------------------------------------------------------------------------------------------------------------------------------------------------------------------------------------|------------------------------------------------------------------------------------------------------------------------------------------------------------------------------------------------------------------------------------------------------------------------------------------------------------------------------------------------------------------------------------------------------------------------------------------------------------------------------------------------------------------------------|----------------------------------------------------------------------------------------------------------------------------------------------------------------------------------------------------------------------------------------------------------------------------------------------------------------------------------------------------------------------------------------------------------------------------------------------------------------------------------------------------------------------------------------|--|--|--|
| | ET | IEC | ER | CONTRACTOR | | | |
| LIMIT LEVEL | | | | | | | |
| Limit level being exceeded by one sampling day | Repeat in situ measurement to confirm findings; Identify reasons for noncompliance and source(s) of impact; Inform IEC Contractor and EPD; Check monitoring data, all plant, equipment and Contractor's working methods; Discuss mitigation measures with IEC, ER and Contractor; Ensure mitigation measures are implemented; Increase the monitoring frequency to daily until no exceedance of Limit level. | Discuss with ET, ER and Contractor on the mitigation measures; Review proposals on mitigation measures submitted by Contractor and advise the ER accordingly; Assess the effectiveness of the implemented mitigation measures. | Discuss with IEC, ET and Contractor on the proposed mitigation measures; Request Contractor to critically review the working methods; Make agreement on the mitigation measures to be implemented; Supervise the implementation of remedial measures. | Inform the ER and confirm notification of the noncompliance in writing; Rectify unacceptable practice; Check all plant and equipment; Consider changes of working methods; Discuss with ET, IEC and ER and propose mitigation measures to IEC and ER within three working days; Implement the agreed mitigation measures. | | | |
| Limit level being exceeded by more than one consecutive sampling days | Repeat in situ measurement to confirm findings; Identify reasons for noncompliance and source(s) of impact; Inform IEC Contractor and EPD; Check monitoring data, all plant, equipment and Contractor's working methods; Discuss mitigation measures with IEC, ER and Contractor; Ensure mitigation measures are implemented; Increase the monitoring frequency to daily until no exceedance of Limit level for two consecutive days. | Discuss with ET, ER and Contractor on the mitigation measures; Review proposals on mitigation measures submitted by Contractor and advise the ER accordingly; Assess the effectiveness of the implemented mitigation measures. | Discuss with IEC, ET and Contractor on the proposed mitigation measures; Request Contractor to critically review the working methods; Make agreement on the mitigation measures to be implemented; Supervise the implementation of remedial measures; Consider and instruct, if necessary, the Contractor to slow down or to stop all or part of the construction activities until no exceedance of Limit level. | Inform the ER and confirm notification of the noncompliance in writing; Rectify unacceptable practice; Check all plant and equipment; Consider changes of working methods; Discuss with ET, IEC and ER and propose mitigation measures to IEC and ER within three working days; Implement the agreed mitigation measures; As directed by the ER, to slow down or to stop all or part of the construction activities. | | | |



Event and Action Plan for Landscape and Visual

| EVENT | ACTION | | | | | | |
|-------------------------------------|-----------------------------------------------------------------------------------------------------------------------------------------------------------------------------------------------------------------------------------------------------------------------------------------------------------------------------------------------------|---------------------------------------------------------------------------------------------------------------------------------------------------------------------------------------------------------------------------------------------------------------------------------------------------------------|-----------------------------------------------------------------------------------------------------------------------------------------------------------------------------------------------------------------------------------------|------------------------------------------------------------------------------------------------------------------------------------------------------------------------------------------------------------------------------------------------------------------------------------------------------------------------------------------------------------|--|--|--|
| | ET | IEC | ER | CONTRACTOR | | | |
| LIMIT LEVEL | | | | | | | |
| Nonconformity on one occasion | Identify source(s); Inform the Contractor, IEC and ER; Discuss remedial actions with IEC, ER and Contractor; Monitor remedial actions until rectification has been completed | Check inspection report; Check contractor's working method; Discuss with ET, ER and Contractor on possible remedial measures; Advise ER on effectiveness of proposed remedial measures; Check implementation of remedial measures | Confirm receipt of notification of non-conformity in writing Review and agree on the remedial measures proposed by the Contractor; Supervise implementation of remedial | Identify source and investigate the non- conformity Implement remedial measures Amend working methods agreed with ER as appropriate Rectify damage and undertake any necessary replacement | | | |
| Repeated Nonconformity | Identify source(s) Inform the Contractor, IEC and ER; Discuss inspection frequency Discuss remedial actions with IEC, ER and Contractor Monitor remedial actions until rectification has been completed; If non- conformity stops, cease additional monitoring | Check inspection report Check Contractor's working method Discuss with ET, ER and Contractor on possible remedial measures Advise ER on effectiveness of proposed remedial measures Supervise implementation of remedial measures | Notify the Contractor In consultation with the ET and IEC, agree with the Contractor on the remedial measures to be implemented Supervise implementation of remedial measures | Identify source and investigate the non- conformity Implement remedial measures Amend working methods agreed with ER as appropriate Rectify damage and undertake any necessary replacement. Stop relevant portion of works as determined by ER until the non- conformity is abated. | | | |



Appendix 6.2

Summary for Notification of Exceedance



Lam Environmental Services Limited

| Ref no. | Date | Location | | Measured | Action Level | Limit Level | Follow-up action | |
|---------------|----------|----------|----------------------------------------------------|---------------------------|--------------------------------|-------------|---------------------------------|----------------------------------------------------------------------------------------------------------------------------------------------------------------------------|
| 202208_RIW2_1 | 1/8/2022 | F | (Unit) pH DO(mg/l) Turbidity SS (mg/L) | 7.6 9.7 6.4 31.9 | 6.6-8.4 5.8 24.4 17.0 | 5.5 32.7 | | Natural variation in water quality due to unknown sources and rainfalls in the vicinity of the water quality monitoring station. |
| | | | | | | | Action taken/ to be taken: | Repeated in-situ measurement had been conducted immediately to confirm the exceedances. The construction activities conducted at the time was checked with the Contractor. |
| | | | | | | | Remarks/ Other Observations: | High levels of SS were also recorded at the Control Stations during the same time period. Therefore the exceedances are considered to be non-project related. |
| 202208_RIW2_2 | 3/8/2022 | F | pH DO(mg/l) Turbidity SS (mg/L) | 7.6 8.9 5.2 23.5 | 6.6-8.4 5.8 24.4 17.0 | 5.5 32.7 | | Natural variation in water quality due to unknown sources and rainfalls in the vicinity of the water quality monitoring station. |
| | | | (iiig/_) | 20.0 | | | Action taken/ to be taken: | Repeated in-situ measurement had been conducted immediately to confirm the exceedances. The construction activities conducted at the time was checked with the Contractor. |
| | | | | | | | Remarks/ Other Observations: | High levels of SS were also recorded at the Control Stations during the same time period. Therefore the exceedances are considered to be non-project related. |
| | | | | | | | | |



Lam Environmental Services Limited

| Ref no. | Date | Location | Parameters | Measured | Action Level | Limit Level | Follow-up action | |
|---------------|-----------|----------|------------------------------------------|-----------------------------------------|--------------------------------|--------------------------------|---------------------------------|------------------------------------------------------------------------------------------------------------------------------------------------------------------------------------------------------------------------------------------------------------------------------------------------------------|
| | - /- / | | <u>(Unit)</u> | | | | | |
| 202208_RIW2_3 | 8/8/2022 | F | pH DO(mg/l) Turbidity SS (mg/L) | 7.6 9.8 24.4 <mark>44.0</mark> | 6.6-8.4 5.8 24.4 17.0 | | | Natural variation in water quality due to unknown sources and rainfalls in the vicinity of the water quality monitoring station. |
| | | | | | | | Action taken/ to be taken: | Repeated in-situ measurement had been conducted immediately to confirm the exceedances. The construction activities conducted at the time was checked with the Contractor. |
| | | | | | | | Remarks/ Other Observations: | The water appeared to be normal at the monitoring station F during water quality monitoring. No wastewater discharge was reported from the site area. It's likely that runoff from unknown sources which affected the water quality at station F. The exceedance was potentially unrelated to the Project. |
| 202208_RIW2_4 | 15/8/2022 | F | pH DO(mg/l) Turbidity SS (mg/L) | 7.6 9.9 11.4 20.4 | 6.6-8.4 5.8 24.4 17.0 | 6.5-8.5 5.5 32.7 23.8 | | Natural variation in water quality due to unknown sources and rainfalls in the vicinity of the water quality monitoring station. |
| | | | | | | | Action taken/ to be taken: | Repeated in-situ measurement had been conducted immediately to confirm the exceedances. The construction activities conducted at the time was checked with the Contractor. |
| | | | | | | | Remarks/ Other Observations: | The water appeared to be normal at the monitoring station F during water quality monitoring. No wastewater discharge was reported from the site area. It's likely that runoff from unknown sources which affected the water quality at station F. The exceedance was potentially unrelated to the Project. |
| | | | | | | | | The recorded SS level didn't exceed the limit level as required in the Discharge Licence (WT00033299-2019) for RIW2. |



Lam Environmental Services Limited

| Ref no. | <u>Date</u> | Location | Parameters (Unit) | Measured | Action Level | Limit Level | Follow-up action | |
|---------------|-------------|----------|------------------------------------------|---------------------------|--------------------------------|--------------------------------|----------------------------|------------------------------------------------------------------------------------------------------------------------------------------------------------------------------------------------------------------------------------------------------------------------------------------------------------------------------------------------------------------------------------------------------------------------------------------------|
| 202208_RIW2_5 | 29/8/2022 | | pH DO(mg/l) Turbidity SS (mg/L) | 8.0 8.6 7.3 25.0 | 6.6-8.4 5.8 24.4 17.0 | 6.5-8.5 5.5 32.7 23.8 | | Natural variation in water quality due to unknown sources and rainfalls in the vicinity of the water quality monitoring station. |
| | | | | | | | Action taken/ to be taken: | Repeated in-situ measurement had been conducted immediately to confirm the exceedances. The construction activities conducted at the time was checked with the Contractor. |
| | | | | | | | Observations: | The water appeared to be normal at the monitoring station F during water quality monitoring. No wastewater discharge was reported from the site area. It's likely that runoff from unknown sources which affected the water quality at station F. The exceedance was potentially unrelated to the Project. The recorded SS level didn't exceed the limit level as required in the Discharge Licence (WT00033299-2019) for RIW2. |



Appendix 8.1

Complaint Log



Environmental Complaints Log

| Complaint Log No. | Date of Complaint | Received From and Received By | Location of Complainant | Nature of Complaint | Outcome | Status |
|----------------------|----------------------|----------------------------------------|--------------------------------------------------------------|-----------------------------------------------------------------------------------------------------------------------------------|----------------------------------------------------------------------------------------------------------------------------------------------------------------------------------------------------------------------------------------------------------------------------------------------------------------------------------------------------------------------------------------------------------------------------------------------------------------------------------------------------------------------------------------------------------------------------------------------------------------------------------------------------------------------------------------------------------------------------------------------------------------------------------------------------------------------------------------------------------------|--------|
| | | Ву | A portion of Clear | The complainant reported that muddy water was improperly overflown from the construction site under Contract | The investigation report from contractor has revealed that the gaps between sand bags at site boundary would be the potential source of muddy water leakage. Remedial action taken according to the investigation report conducted by Contractor: 1. The sand bags were replaced by cement sand mortar which filled the gaps between water-filled barriers along the site boundary to block the leakage point. 2. Additional sedimentation tank has been added to increase buffer for further treatment by the wastewater treatment facility. 3. Concrete ramp was provided at the site entrance to mitigate against potential surface | |
| 20190902 | 2 September 2019 | DSD | Water Bay Road, near the junction of Fei Ngo Shan Road | NE/2017/03 at Clear Water Bay Road and eventually to the downstream public storm water drainage system on 02 September 2019 | runoff related impact. 4. Specific training for the subcontractor and front- line staff has been provided to enhance their knowledge on the requirements of discharge license. ET recorded WQM exceedance on SS on 06 Sept 2019 and 09 Sept 2019, effectiveness of remedial measures under rainy days requires close monitoring. Regular joint site inspections on 06 &19 September 2019 had observed that wastewater treatment facilities required further improvement particularly in rainy days. ET and IEC recommended contractor to provide proper protection to the nearby gullies like membrane or sandbags. ET reminded Contractor/RSS to inform ET and IEC upon the receipt of environmental complaint to allow timely investigation. | Closed |



| Complaint Log No. | Date of Complaint | Received From and Received By | Location of Complainant | Nature of Complaint | Outcome | Status |
|----------------------|----------------------|----------------------------------------|---------------------------------------------------------|--------------------------------------------------------------------------------------------------------------------------------------------------------------------------------------------------------------------------------------------------------------------------------------------------------------------------------------------------------------------------------------------------------------------------------------------------------------------------------------------------------------------------------------------------------------------------------------------------------------------------------------------------------------------------------------------------------------------------------------------------------------------------------------------------------------------------------------------------------------------------------------------------------------------------------------------------------------------------------------------------------------------------------------------------------------------------------------|------------------------------------------------------------------------------------------------------------------------------------------------------------------------------------------------------------------------------------------------------------------------------------------------------------------------------------------------------------------------------------------------------------------------------------------------------------------------------------------------------------------------------|--------|
| 20200315 | 15 March 2020 | Resident of Hong Wah Court | Slope at Lin Tak Road, Opposite to Hong Wah Court | The complainant, resident of Hong Wah Court, reported to CEDD by email dated on 15 March 2020 that the resident at Hong Wah Court was affected by the noise nuisance from the construction site under Contract NE/2017/03 at Lin Tak Road since the construction activities started for approximately one year especially for the period under the attack of coronavirus-19 recently. | Remedial action taken according to the observations by ET: 1. Noise barriers have been setup along the haul road and working area as much as possible. 2. The head of the drillers and breakers has been wrapped with noise absorption materials during operation. 3. The contractor has made different combination of group of plants to avoid multiple noisy works operating at the same time. 4. Moveable noise barrier was observed in place for breaking works. | Closed |
| 20200403 | 3 April 2020 | Resident of Hong Wah Court | Slope at Lin Tak Road, Opposite to Hong Wah Court | The complainant, a resident of Hong Wah Court, reported to AECOM through the hotline dated on 3 April 2020 that the resident at Hong Wah Court was affected by the noise nuisance from the construction site under Contract NE/2017/03 at Lin Tak Road. She claimed that the slope cutting works have been carried out from 8:00 to 18:00, which was very annoying and made her anxious especially under the situation that the government called citizen to stay at home avoiding the infection of coronavirus-19. The complaint regarding the construction noise at Lin Tak Road referred by AECOM was received by ET on 7 April 2020. According to the information provided by the contractor, and also reported in EM&A monthly report, that slope works using drill and split method were conducted under contract NE/2017/03 at RIW3 of Lin Tak Road starting from August 2019. Based on the observation of recent monitorings, slope cutting with breaker and driller were the major sources of the construction noise. | Remedial action taken according to the observations by ET: 1. Noise barriers have been setup along the haul road and working area, and only partially covered the works area and plants due to limited site conditions. 2. The head of the drillers and breakers had been wrapped with noise absorption materials during operation. | Closed |
| 20200420 | 20 April 2020 | Resident of Hong Wah Court | Slope at Lin Tak Road, Opposite to Hong Wah Court | The complainant, a resident of Hong Wah Court, reported to AECOM through the hotline dated on 20 April 2020 that the noise level generated from the construction site at the slope of Lin Tak Road reached 80-90 dB consecutively from 8:00 to 18:30 and affecting their health. Moreover, the district | Remedial action taken according to the observations by ET: Sequencing of works to avoid the operation of breaker and driller at the same time | Closed |



| Complaint Log No. | Date of Complaint | Received From and Received By | Location of Complainant | Nature of Complaint | Outcome | Status |
|----------------------|----------------------|----------------------------------------|---------------------------------------------------------------------------------------------------------------------------------|------------------------------------------------------------------------------------------------------------------------------------------------------------------------------------------------------------------------------------------------------------------------------------------------------------------------------------------------------------------------------------------------------------------------------------------------------------------------------------------------------------------------------------------------------------------------------------------------------------------------------------------------------------------------|-----------------------------------------------------------------------------------------------------------------------------------------------------------------------------------------------------------------------------------------------------------------------------------------------------------------------------------------------------------------|--------|
| | | | | councilor has reflected the complaint from resident of Hong Wah Court and query about the implementation of the noise barrier. | No remedial action was taken by contractor on improving the setting up of noise barriers for the covering of working area and the plant. No remedial action was taken by contractor on deploying movable noise barrier at drilling works or wrapping noise reductive materials at the head of the driller. | |
| 0200518 | 18 May 2020 | Public | New Clear Water Bay Road from the construction site at the slope under Shun Lee Disciplined Services Quarters | The complainant reported through the 1823 electronic form dated on 18 May 2020 that silty water was discharged to public road, New Clear Water Bay Road, from the construction site at the slope under Shun Lee Disciplined Services Quarters. The complaint concerned on the silty runoff at New Clear Water Bay Road was referred by AECOM to ET on 21 May 2020. According to the information provided by the contractor, silty runoff to public road was due to the damaged pipe at the top of the slope Shun Lee Disciplined Services Quarters, water leaked from the pipe flew along the exposed down slope and became silty. | Remedial action taken according to the observations by ET: 1. Placing sand bags at the perimeter of the site and the site exit as bunds. 2. Repairing the damaged pipe to stop the water leakage. | Closed |
| 20200525 | 25 May 2020 | Public | New Clear Water Bay Road from the construction site at the slope under Shun Lee Disciplined Services Quarters | The complainant reported through the1823 electronic form dated on 25 May 2020 that silty water was discharged to public road, New Clear Water Bay Road from the construction site at the slope under Shun Lee Disciplined Services Quarters. The complaint concerned on the silty runoff at New Clear Water Bay Road was referred by AECOM to ET on 3 June 2020 respectively. According to the observation and inspection, the silty runoff should be caused by the large volume of water flow through the soil surface of the construction site after heavy rainfall. | Remedial action taken according to the observations by ET: Placing sand bags at the site boundary and the site exit as bunds. Deployed one more set of sedimentation tank and wastewater treatment facilities. Diversion of part of the runoff from the top of the slope to avoid flowing through soil surface. | Closed |
| 202007007 | 7 July 2020 | Resident of Hong Wah Court | Slope at Lin Tak Road, Opposite to Hong Wah Court | The complainant, District Councilor, reported to AECOM through the hotline dated on 7 July 2020 that the resident complaint the construction noise generated from the construction site at the slope of Lin Tak Road was annoying | Remedial action taken according to the observations by ET: 1. Setting up of noise barriers for the covering | Closed |



| Complaint Log No. | Date of Complaint | Received From and Received By | Location of Complainant | Nature of Complaint | Outcome | Status |
|----------------------|----------------------|----------------------------------------|---------------------------------------------------------|-------------------------------------------------------------------------------------------------------------------------------------------------------------------------------------------------------------------------------------------------------------------------------------------------------------------------------------------------------------------------------------------------------------------------------------------------------------------------------------------------------------------------------------------------------------------------------------------------------------------------------------------------------------------------------------------------------------------------------------------------------------------------------------------------------------------------------------------------------------------|-------------------------------------------------------------------------------------------------------------------------------------------------------------------------------------------------------------------------------------------------------------------------------------------------|--------|
| | | | | and no mitigation measures for the construction noise was implemented. The complaints regarding the construction noise at Lin Tak Road referred by AECOM was received by ET on 7 July 2020 respectively. According to the information provided by the contractor, and also reported in EM&A monthly report, that slope works using drill and split method were conducted under contract NE/2017/03 at RIW3 of Lin Tak Road starting from August 2019. Based on the observation of recent monitoring, slope cutting with breaker and driller were the major sources of the construction noise. The complainant, District Councilor, reported to AECOM through the hotline dated on 18 July 2020 that no water spraying was carried out by contractor during dusty construction works at the slope of Lin Tak Road and | of working area and the plant was observed since 15 June 2020. 2. Quieter breaker, claimed by the contractor, was observed installed. 3. The plant and working area were covered by noise barrier most of the time during the monitoring and inspections. | |
| 20200718 | 18 July 2020 | Public | Slope at Lin Tak Road, Opposite to Hong Wah Court | fugitive dust was observed and cause dust impact to the complainant's property. The complaints regarding the construction noise at Lin Tak Road referred by AECOM was received by ET on 20 July 2020 respectively. According to the information provided by the contractor, and also reported in EM&A monthly report, that slope works using drill and split method were conducted under contract NE/2017/03 at RIW3 of Lin Tak Road starting from August 2019. Based on the observation of recent monitoring, slope cutting with breaker and driller were the major sources of dust emissions. | Remedial action taken according to the observations by ET: 1. Facilities for water spraying was observed being setup at the slope of Lin Tak Road. | Closed |
| 20200718 | 18 July 2020 | Public | Slope at Lin Tak Road, Opposite to Hong Wah Court | The complainant, District Councilor, reported to AECOM through the hotline dated on 18 July 2020 that the resident of block C complained the construction noise generated from the construction site at the slope of Lin Tak Road was causing noise nuisance. | Remedial action taken according to the observations by ET: 1. Setting up of noise barriers for the covering of working area and the plant was observed since 15 June 2020. 2. Quieter breaker, claimed by the contractor, | Closed |



| Complaint Log No. | Date of Complaint | Received From and Received By | Location of Complainant | Nature of Complaint | Outcome | Status |
|----------------------|----------------------|----------------------------------------|---------------------------------------------------------|------------------------------------------------------------------------------------------------------------------------------------------------------------------------------------------------------------------------------------------------------------------------------------------------------------------------------------------------------------------------------------------------------------------------------------------------------------------------------------------------------------------------------------------------------------------------------------------------------------------------------------------------------------------------------------------------------------------------|-----------------------------------------------------------------------------------------------------------------------------------------------------------------------------------------------------------------------------------------------------------------------------------------------------------------------------------------------------------------------------------------------------------------------------------------------------------------------------------------------------------------------------------------------------------|--------|
| | | | | The complaint regarding the construction noise at Lin Tak Road referred by AECOM was received by ET on 20 July 2020. According to the information provided by the contractor, and also reported in EM&A monthly report, that slope works using drill and split method were conducted under contract NE/2017/03 at RIW3 of Lin Tak Road starting from August 2019. Based on the observation of recent monitoring, slope cutting with breaker and driller were the major sources of the construction noise. | was observed installed. 3. The plant and working area were covered by noise barrier in most of the time during noise monitoring and site inspections. 4. Sequencing of works was observed that the driller and breaker were operated alternatively to avoid concurrent noisy works. | |
| 20200724 | 24 July 2020 | Public | New Clear Water Bay Road near Sienna Garden | The complainant, resident of Sienna Garden, reported to AECOM through the hotline dated on 24 July 2020 that the noise generated from the air compressor at the construction site of New Clear Wter Bay Road Road was annoying. The complaints regarding the construction noise at New Clear Water Bay Road referred by AECOM was received by ET on 27 July 2020 respectively. According to the observation on-site and information provided by the contractor, piling work was conducting near Sienna Garden at New Clear Water Bay Road. | Remedial action taken according to the observation during inspection conducted by ET: 1. Setting up of noise barriers for screening up the air compressor was observed since 30 July 2020. | Closed |
| 20200729 | 29 July 2020 | Public | Slope at Lin Tak Road, Opposite to Hong Wah Court | The complainant, Resident of Hong Wah Court, reported to AECOM through the hotline dated on 29 July 2020 that the construction noise generated from the construction site at the slope of Lin Tak Road was causing noise nuisance to upper level of the building and the phone call of the complainant was influenced. The complaint regarding the construction noise at Lin Tak Road referred by AECOM was received by ET on 30 July 2020. According to the information provided by the contractor, and also reported in EM&A monthly report, that slope works using drill and split method were conducted under contract NE/2017/03 at RIW3 of Lin Tak Road starting from August | Remedial action taken according to the observations by ET: Setting up of noise barriers for the covering of working area and the plant was observed since 15 June 2020. Quieter breaker, claimed by the contractor, was observed installed. The plant and working area were covered by noise barrier in most of the time during noise monitoring and site inspections. Sequencing of works was observed that the driller and breaker were operated alternatively to avoid concurrent noisy works. | Closed |



| Complaint Log No. | Date of Complaint | Received From and Received By | Location of Complainant | Nature of Complaint | Outcome | Status |
|----------------------|----------------------|----------------------------------------|-----------------------------------------------------|------------------------------------------------------------------------------------------------------------------------------------------------------------------------------------------------------------------------------------------------------------------------------------------------------------------------------------------------------------------------------------------------------------------------------------------------------------------------------------------------------------------------------------------------------------------------------------------------------------------------------------------------------------------------------------------------------------------------------------------------------------------------------------------------------------------------------------------------------------------------------------------------------------------------------------------------------------------------------------------------------------------------------------------------------------------------------------------------------------------------------------------------------------------------------------------------------------------------------------------------------------------------------------------------------------------------------------------------------------------------------------------------------------------------------------------------------------------------------------------------------------------------------------------------------------------------------------------------------------------------------------------------------------------------------------------------------------------------------------------------------------------------------------------------------------------------------------------------------------------------------------------------------------------------------------------------------------------------------|--------------------------------------------------------------------------------------------------------------------------------------------------------------------------------------------------------|--------|
| 20200825 | 25 August 2020 | Public | New Clear Water Bay Road near Choi Wan Estate | 2019. Based on the observation of recent monitoring, slope cutting with breaker and driller were the major sources of the construction noise. The complainant reported to 1823 online dated on 25 August 2020 that the construction noise generated from the construction site at New Clear Water Bay Road adjacent to Choi Wan Estate was causing noise nuisance to complainant's apartment. Construction activities starting from 8:30 to dusk and even on Sunday. The construction activities have been conducted for a year especially for drilling works. The complainant has measured the construction noise with mobile app and obtained 64dB in average for one driller. The complainant said the condition was worse when two to three drillers operated at the same time. The complainant asked the completion date of the construction works and whether the construction noise would affect the health of people as the complainant was seriously influenced by the noise and causing insomnia. The complaint regarding the construction noise at New Clear Water Bay Road referred by CEDD and AECOM was received by ET on 30 August 2020. According to the information provided by the contractor, and also reported in EM&A monthly report, that ELS to RW pile cap and construct RW footing were the major construction works conducted under contract NE/2017/03 at the photo record provided by the complain at RIW1 near New Clear Water Bay Road adjacent to Choi Wan Estate starting from June 2020 to August 2020. Based on the observation of recent monitoring, excavation, grouting, welding and loading and unloading of materials were the major sources of the construction noise. Pre-drilling works have been conducted at the section near New Clear Water Bay Road adjacent to the Shun Lee Disciplined Services Quarters which is distance from the area that the complainant mentioned. | Remedial action taken according to the observations by ET: No further mitigation measure for construction noise was implemented at the moment as no drilling works were observed recently. | Closed |
| 20200831 | 31 August | Public | Slope at Lin Tak Road, Opposite to | The complainant, Resident of Hong Wah Court, reported to AECOM through the hotline dated on 31 August 2020 that | Remedial action taken according to the | Closed |



| Complaint Log No. | Date of Complaint | Received From and Received By | Location of Complainant | Nature of Complaint | Outcome | Status |
|----------------------|----------------------|----------------------------------------|---------------------------------------------------------|-------------------------------------------------------------------------------------------------------------------------------------------------------------------------------------------------------------------------------------------------------------------------------------------------------------------------------------------------------------------------------------------------------------------------------------------------------------------------------------------------------------------------------------------------------------------------------------------------------------------------------------------------------------------------------------------------------------------------------------------------------------------------------------------------------------------------------------------------------------------------------------------------------------------------------------------------------------|---------------------------------------------------------------------------------------------------------------------------------------------------------------------------------------------------------------------------------------------------------------------------------------------------------------------------------------------------------------------------------------------------------------------------------------------------------------------------------------------------------------------------------------------------------------------------------------------------------------------------------|--------|
| | 2020 | | Hong Wah Court | the construction noise generated from the construction site at the slope of Lin Tak Road was causing noise nuisance and also causing air quality impact. The complaint regarding the construction noise at Lin Tak Road referred by AECOM was received by ET on 2 September 2020. According to the information provided by the contractor, and also reported in EM&A monthly report, that slope works using drill and split method were conducted under contract NE/2017/03 at RIW3 of Lin Tak Road starting from August 2019. Based on the observation of recent monitoring, slope cutting with breaker and driller were the major sources of the construction noise. Besides, breaking, drilling and loading and unloading of dusty materials were the major sources spreading dust. | observations by ET: Setting up of noise barriers for the covering of working area and the plant was observed since 15 June 2020. Quieter breaker, claimed by the contractor, was observed installed. The plant and working area were covered by noise barrier in most of the time during noise monitoring and site inspections. Sequencing of works was observed that the driller and breaker were operated alternatively to avoid concurrent noisy works. Water spraying for breaking works was observed. | |
| 20200925_1 | 25 Sep 2020 | Public | Slope at Lin Tak Road, opposite to Hong Wah Court | The complainant, district councillor, reported to AECOM through the hotline dated on 25 and 26 September 2020 that the residents from Block B and C have complaint the construction noise generated from the construction site at the slope of Lin Tak Road was causing noise nuisance and queried about the standard level of construction level and the limit level set for the project. The measurement from the resident reached 107dB. The complaint regarding the construction noise at Lin Tak Road referred by AECOM was received by ET on 28 September 2020. According to the information provided by the contractor, and also reported in EM&A monthly report, that slope works using drill and split method were conducted under contract NE/2017/03 at RIW3 of Lin Tak Road starting from August 2019. Based on the observation of recent monitoring, breaking works and drilling works were the major sources of the construction noise. | Remedial action taken according to the observations by ET: 1. The condition of noise barriers was improved on 30 September 2020 and extended the coverage on 8 October 2020. 2. Quieter breaker, claimed by the contractor, was observed installed. 3. The plant and working area were covered by noise barrier in most of the time during noise monitoring and site inspections. | Closed |
| 20200925_2 | 25 Sep 2020 | EPD | Slope at Lin Tak Road, opposite to Hong Wah Court | The complainant reported to EPD dated on 25 September 2020 that the contractor did not comply with the commitment of using silent equipment and the noise barriers were not placed properly. The complainant | Remedial action taken according to the observations by ET: 1. The condition of noise barriers was improved on 30 September 2020 and extended the | Closed |



| Complaint Log No. | Date of Complaint | Received From and Received By | Location of Complainant | Nature of Complaint | Outcome | Status |
|----------------------|----------------------|----------------------------------------|---------------------------------------------------------|-------------------------------------------------------------------------------------------------------------------------------------------------------------------------------------------------------------------------------------------------------------------------------------------------------------------------------------------------------------------------------------------------------------------------------------------------------------------------------------------------------------------------------------------------------------------------------------------------------------------------------------------------------------------------------------------------------------------------------------------------------------------------------------------------------------------------------------------------------------------------------------------------|----------------------------------------------------------------------------------------------------------------------------------------------------------------------------------------------------------------------------------------------------------------------------------------------------------------------------------------------------------------------------------------------------------------------------------|--------|
| | | | | complaint about the equipment generated noise reaching 60dB to 80dB, which has exceeded the limit stated in EIAO. The complainant was also unsatisfied with the improper use of noise barriers, for example, the plant was not covered by noise barrier and the noise barriers were not relocated according to the change in working area. The complaint regarding the construction noise at Lin Tak Road referred by EPD was received by ET on 28 September 2020. According to the information provided by the contractor, and also reported in EM&A monthly report, that slope works using drill and split method were conducted under contract NE/2017/03 at RIW3 of Lin Tak Road starting from August 2019. Based on the observation of recent monitoring, breaking works and drilling works were the major sources of the construction noise. | coverage on 8 October 2020. Quieter breaker, claimed by the contractor, was observed installed. The plant and working area were covered by noise barrier in most of the time during noise monitoring and site inspections. | |
| 20200926 | 26 Sep 2020 | EPD | Slope at Lin Tak Road, opposite to Hong Wah Court | The complainant reported to EPD dated on 26 September 2020 that the contractor did not comply with the commitment of paying extra effort in noise blocking and delay the starting time to 10:00 and end at 17:00. The construction noise generated reaching 80dB consecutively from 10:00 to 18:30. The complaint regarding the construction noise at Lin Tak Road referred by EPD was received by ET on 28 September 2020. According to the information provided by the contractor, and also reported in EM&A monthly report, that slope works using drill and split method were conducted under contract NE/2017/03 at RIW3 of Lin Tak Road starting from August 2019. Based on the observation of recent monitoring, breaking works and drilling works were the major sources of the construction noise. | Remedial action taken according to the observations by ET: 1. The condition of noise barriers was improved on 30 September 2020 and extended the coverage on 8 October 2020. 2. Quieter breaker, claimed by the contractor, was observed installed. 3. The plant and working area were covered by noise barrier in most of the time during noise monitoring and site inspections. | Closed |
| 20200927_1 | 27 Sep 2020 | EPD | Slope at Lin Tak Road, opposite to Hong Wah Court | The complainant reported to EPD dated on 27 September 2020 that the contractor did not comply with the commitment of paying extra effort in noise blocking and delay the starting time to 10:00 and end at 17:00. The complaint regarding the construction noise at Lin Tak Road referred by EPD was received by ET on 28 | Remedial action taken according to the observations by ET: 1. The condition of noise barriers was improved on 30 September 2020 and extended the coverage on 8 October 2020. 2. Quieter breaker, claimed by the contractor, | Closed |



| Complaint Log No. | Date of Complaint | Received From and Received By | Location of Complainant | Nature of Complaint | Outcome | Status |
|----------------------|----------------------|----------------------------------------|---------------------------------------------------------|--------------------------------------------------------------------------------------------------------------------------------------------------------------------------------------------------------------------------------------------------------------------------------------------------------------------------------------------------------------------------------------------------------------------------------------------------------------------------------------------------------------------------------------------------------------------------------------------------------------------------------------------------------------------------------------------------------------------------------------------------------------------------------------------------------------------------------------------------------------------------------|----------------------------------------------------------------------------------------------------------------------------------------------------------------------------------------------------------------------------------------------------------------------------------------------------------------------------------------------------------------------------------------------------------------------------------|--------|
| | | | | September 2020. According to the information provided by the contractor, and also reported in EM&A monthly report, that slope works using drill and split method were conducted under contract NE/2017/03 at RIW3 of Lin Tak Road starting from August 2019. Based on the observation of recent monitoring, breaking works and drilling works were the major sources of the construction noise. | was observed installed. 3. The plant and working area were covered by noise barrier in most of the time during noise monitoring and site inspections. | |
| 20200927_2 | 27 Sep 2020 | EPD | Slope at Lin Tak Road, opposite to Hong Wah Court | The complainant reported to EPD dated on 26 September 2020 that the contractor did not comply with the commitment of paying extra effort in noise blocking and delay the starting time to 10:00 and end at 17:00. The construction noise generated reaching 80dB consecutively from 10:00 to 18:30. The complaint regarding the construction noise at Lin Tak Road referred by EPD was received by ET on 28 September 2020. According to the information provided by the contractor, and also reported in EM&A monthly report, that slope works using drill and split method were conducted under contract NE/2017/03 at RIW3 of Lin Tak Road starting from August 2019. Based on the observation of recent monitoring, breaking works and drilling works were the major sources of the construction noise. | Remedial action taken according to the observations by ET: 1. The condition of noise barriers was improved on 30 September 2020 and extended the coverage on 8 October 2020. 2. Quieter breaker, claimed by the contractor, was observed installed. 3. The plant and working area were covered by noise barrier in most of the time during noise monitoring and site inspections. | Closed |
| 20200928 | 28 Sep 2020 | EPD | Slope at Lin Tak Road, opposite to Hong Wah Court | The complainant reported to EPD dated on 28 September 2020 that the construction noise level was within 50dB to 60dB and was acceptable from May 2020 to 21 September 2020. Starting from 21 September 2020, slope works have moved towards the estate to under 50m in distance. Moreover, the noise barriers were not erected properly by the workers and the construction noise level reached 80dB to 100dB. The restriction due to level difference of the construction site was understood by the considerate area was at relatively flat ground and should have enough space for setting up noise barrier. The contractor should follow the EIAO to minimize the construction noise and comply with the commitment of using quieter method or exploring other methods, hence, the residents do not have to suffer the high construction noise environment, The contractor | Remedial action taken according to the observations by ET: 1. The condition of noise barriers was improved on 30 September 2020 and extended the coverage on 8 October 2020. 2. Quieter breaker, claimed by the contractor, was observed installed. 3. The plant and working area were covered by noise barrier in most of the time during noise monitoring and site inspections. | Closed |



| Complaint Log No. | Date of Complaint | Received From and Received By | Location of Complainant | Nature of Complaint | Outcome | Status |
|----------------------|----------------------|----------------------------------------|---------------------------------------------------------|-------------------------------------------------------------------------------------------------------------------------------------------------------------------------------------------------------------------------------------------------------------------------------------------------------------------------------------------------------------------------------------------------------------------------------------------------------------------------------------------------------------------------------------------------------------------------------------------------------------------------------------------------------------------------------------------------|--------------------------------------------------------------------------------------------------------------------------------------------------------------------------------------------------------------------------------------------------------------------------------------------------------------------------------------------------------------------------------------------------------------------------------------------------------------------------------------------------------------------------------------------------------------------------------------------------------------------------------|--------|
| | | | | may consider using quieter breaker and better materials for reducing the construction noise. The complaint regarding the construction noise at Lin Tak Road referred by EPD was received by ET on 28 September 2020. According to the information provided by the contractor, and also reported in EM&A monthly report, that slope works using drill and split method were conducted under contract NE/2017/03 at RIW3 of Lin Tak Road starting from August 2019. Based on the observation of recent monitoring, breaking works and drilling works were the major sources of the construction noise. | | |
| 20201105 | 5 Nov 2020 | EPD | Slope at Lin Tak Road, Opposite to Hong Wah Court | The complainant, general public, reported to EPD dated on 5 November 2020 that noise nuisance was generated from the construction site of Chun Wo. The complaint regarding the construction noise at Lin Tak Road referred by AECOM was received by ET on 10 November 2020. According to the information provided by the contractor, and also reported in EM&A monthly report, that slope works using drill and split method were conducted under contract NE/2017/03 at RIW3 of Lin Tak Road starting from August 2019. Based on the observation of recent monitoring, breaking works and drilling works were the major sources of the construction noise. | Remedial action taken according to the observations by ET: 1. The plant and working area were covered by noise barrier in most of the time during noise monitoring and site inspections. 2. Noise absorption material was observed installed at the upper level. 3. Additional noise barrier was observed installed at lower level on 9 November 2020. 4. Sequencing of noisy works to be not operating at the same time for most of the time during inspection. 5. Grouping of PME and scheduled working time have been set by the contractor shown on site. | Closed |
| 20201106 | 6 Nov 2020 | EPD | Slope at Lin Tak Road, Opposite to Hong Wah Court | The complainant, general public, reported to EPD dated on 6 November 2020 that the incident of construction noise from Lin Tak Road have happened for more than two months. The residents at Hong Wah Court have complaint to the contractor, consultant and CEDD as well as the distrct councilor but no improvement was observed and the noise generated were very disturbing. The complaint regarding the construction noise at Lin Tak Road referred by AECOM was received by ET on 10 | Remedial action taken according to the observations by ET: 1. The plant and working area were covered by noise barrier in most of the time during noise monitoring and site inspections. 2. Noise absorption material was observed installed at the upper level since 20 October 2020. | Closed |



| Complaint Log No. | Date of Complaint | Received From and Received By | Location of Complainant | Nature of Complaint | Outcome | Status |
|----------------------|----------------------|----------------------------------------|---------------------------------------------------------|---------------------------------------------------------------------------------------------------------------------------------------------------------------------------------------------------------------------------------------------------------------------------------------------------------------------------------------------------------------------------------------------------------------------------------------------------------------------------------------------------------------------------------------------------------------------------------------------------------------------------------------------------------------------------------------------------------------------------------------------------------------------------------------------------------------------------------------------------------------------------------------------------------------------------------------------------------------------------------------------------------------------------------------------------------------------------------|------------------------------------------------------------------------------------------------------------------------------------------------------------------------------------------------------------------------------------------------------------------------------------------------------------------------------------------------------------------------------------------------------------------------------------------------------------------------------------------------------------------------------------------------------------------------------------------------------------------------------------------------------|--------|
| | | | | November 2020. According to the information provided by the contractor, and also reported in EM&A monthly report, that slope works using drill and split method were conducted under contract NE/2017/03 at RIW3 of Lin Tak Road starting from August 2019. Based on the observation of recent monitoring, breaking works and drilling works were the major sources of the construction noise. | Additional noise barrier was observed installed at lower level on 9 November 2020. Sequencing of noisy works to be not operating at the same time for most of the time during inspection. Grouping of PME and scheduled working time have been set by the contractor shown on site. | |
| 20201109 | 9 Nov 2020 | EPD | Slope at Lin Tak Road, Opposite to Hong Wah Court | The complainant, general public, reported to EPD dated on 9 November 2020 that the use of quiet equipment and the noise barriers were not installed properly. The noise generated by the plants using on site have reached 60dB to 80dB and exceeded the limit stated in EIAO. The improper installation of noise barriers was the most unsatisfactory for the resident that the plant always worked beyond the coverage of noise barriers and the noise barriers were not setup according to the working progress. The complaint regarding the construction noise at Lin Tak Road referred by EPD was received by ET on 9 November 2020. According to the information provided by the contractor, and also reported in EM&A monthly report, that slope works using drill and split method were conducted under contract NE/2017/03 at RIW3 of Lin Tak Road starting from August 2019. Based on the observation of recent monitoring, breaking works and drilling works were the major sources of the construction noise. | Remedial action taken according to the observations by ET: 1. The plant and working area were covered by noise barrier in most of the time during noise monitoring and site inspections. 2. Noise absorption material was observed installed at the upper level since 20 October 2020. 3. Additional noise barrier was observed installed at lower level on 9 November 2020. 4. Sequencing of noisy works to be not operating at the same time for most of the time during inspection. 5. Grouping of PME and scheduled working time have been set by the contractor shown on site. | Closed |
| 20201111 | 11 Nov 2020 | EPD | Tseung Kwan O Road near Tseung Kwan O Tunnel | The complainant reported to EPD that effluent discharge was observed from the construction site of CEDD near the Tseung Kwan O Tunnel dated on 11 November 2020. The incident has been observed for 6 months. The complaint concerned on the effluent discharge at Tseung Kwan O Road was referred by EPD to ET on 16 November 2020. According to the observation and inspection, the incident was caused by the overflow of runoff due to the blockage | Remedial action taken according to the observations by ET: 1. No remedial action is needed | Closed |



| Complaint Log No. | Date of Complaint | Received From and Received By | Location of Complainant | Nature of Complaint | Outcome | Status |
|----------------------|----------------------|----------------------------------------|---------------------------------------------------------|-------------------------------------------------------------------------------------------------------------------------------------------------------------------------------------------------------------------------------------------------------------------------------------------------------------------------------------------------------------------------------------------------------------------------------------------------------------------------------------------------------------------------------------------------------------------------------------------------------------------------------------------------------------------------------------------------------------------------------------------------------------------------------------------------------------------------------------------------------------------------------------------------------------------------------------------------------------------------------------------------------------------------------------------------------------------------------------------------------------------------------------------------------------------|---------------------------------------------------------------------------------------------------------------------------------------------------------------------------------------------------------------------------------------------------------------------------------------------------------------------------------------------------------------------------------------------------------------------------------------------------------------------------------------------------------------------------------------------------------------------------------------------------------------------------------------------------------------------------------------------------------------------------------|--------|
| | | | | of gully and no connection of temporary drainage system was observed between the site and the gully at Tseung Kwan O Road and no discharge was observed from the site to the nearby gully. | | |
| 20210123 | 23 Jan 2021 | EPD | Slope at Lin Tak Road, Opposite to Hong Wah Court | The complainant, general public, reported to EPD dated on 23 January 2021 that the construction noise was serious and the work period was predicted to be end in 2023 was considered to be long. The complainant has also mentioned the noise barrier was observed but not efficient in noise reduction. The complainant request the contractor to wrap the driller head during drilling works; cover the drilling area entirely by noise barrier till the line of sight of all levels could be blocked; setting up noise monitoring station at different floors at Hong Wah Court; increase number of inspection; setting up limit in length of noisy works in future. The complaint regarding the construction noise at Lin Tak Road referred by EPD was received by ET on 11 February 2021. According to the information provided by the contractor, and also reported in EM&A monthly report, that slope works using drill and split method were conducted under contract NE/2017/03 at RIW3 of Lin Tak Road starting from August 2019. Based on the observation of recent monitoring, drilling works were the major sources of the construction noise. | Remedial action taken according to the observations by ET: 1. The plant and working area were covered by noise barrier in most of the time during noise monitoring and site inspections. 2. Noise absorption material was observed installed at the upper level since 20 October 2020. 3. Additional noise barrier was observed installed at lower level on 9 November 2020. 4. Cantilever was observed at middle level since 12 January 2021. 5. Sequencing of noisy works to be not operating at the same time for most of the time during inspection. 6. Grouping of PME and scheduled working time have been set by the contractor shown on site. | Closed |
| 20210205 | 05 Feb 2021 | Public | Slope at Lin Tak Road, Opposite to Hong Wah Court | The complainant, district councilor, reported to AECOM through project hotline dated on 05 February 2021 that the residents reflected the noise mitigation measures were not efficient, around 70% of time the driller worked outside the noise barriers coverage, making noise. The complaint regarding the construction noise at Lin Tak Road referred by AECOM was received by ET on 05 February 2021. | Remedial action taken according to the observations by ET: 1. The plant and working area were covered by noise barrier in most of the time during noise monitoring and site inspections. 2. Noise absorption material was observed installed at the upper level since 20 October 2020. 3. Additional noise barrier was observed | Closed |



| Complaint Log No. | | Nature of Complaint | Outcome | Status | | |
|----------------------|-------------|---------------------|---------------------------------------------------------|----------------------------------------------------------------------------------------------------------------------------------------------------------------------------------------------------------------------------------------------------------------------------------------------------------------------------------------------------------------------------------------------------------------------------------------------------------------------------------------------------------------------------------------------------------------------------------------------------------------------------------------------------------------------------|---------------------------------------------------------------------------------------------------------------------------------------------------------------------------------------------------------------------------------------------------------------------------------------------------------------------------------------------------------------------------------------------------------------------------------------------------------------------------------------------------------------------------------------------------------------------------------------------------------------------------------------------------------------------------------------------------------------------------------|--------|
| | | | | According to the information provided by the contractor, and also reported in EM&A monthly report, that slope works using drill and split method were conducted under contract NE/2017/03 at RIW3 of Lin Tak Road starting from August 2019. Based on the observation of recent monitoring, drilling works were the major sources of the construction noise. | installed at lower level on 9 November 2020. Cantilever was observed at middle level since 12 January 2021. Sequencing of noisy works to be not operating at the same time for most of the time during inspection. Grouping of PME and scheduled working time have been set by the contractor shown on site. | |
| 20210206 | 06 Feb 2021 | Public | Slope at Lin Tak Road, Opposite to Hong Wah Court | The complainant, resident of Hong Wah Court, reported to AECOM through project hotline dated on 06 February 2021 that the residents reflected that one excavator was in operation from 08:20 and one driller was in operation later from 08:40 on 06 February 2021. The complaint regarding the construction noise at Lin Tak Road referred by AECOM was received by ET on 01 March 2021. According to the information provided by the contractor, and also reported in EM&A monthly report, that slope works using drill and split method were conducted under contract NE/2017/03 at RIW3 of Lin Tak Road starting from August 2019. | Remedial action taken according to the observations by ET: 1. The plant and working area were covered by noise barrier in most of the time during noise monitoring and site inspections. 2. Noise absorption material was observed installed at the upper level since 20 October 2020. 3. Additional noise barrier was observed installed at lower level on 9 November 2020. 4. Cantilever was observed at middle level since 12 January 2021. 5. Sequencing of noisy works to be not operating at the same time for most of the time during inspection. 6. Grouping of PME and scheduled working time have been set by the contractor shown on site. | Closed |
| 20210310 | 10 Mar 2021 | Public | New Clear Water Bay Road near Choi Wan Estate | The complainant reported to 1823 online dated on 10 March 2021 that the construction noise generated from the construction site at New Clear Water Bay Road adjacent to | Remedial action taken according to the observations by ET: 1. No further mitigation measure for | Closed |



| Complaint Log No. | Date of Complaint | Received From and Received By | Location of Complainant | Nature of Complaint | Outcome | Status | |
|----------------------|----------------------|----------------------------------------|--------------------------------------------------------|-----------------------------------------------------------------------------------------------------------------------------------------------------------------------------------------------------------------------------------------------------------------------------------------------------------------------------------------------------------------------------------------------------------------------------------------------------------------------------------------------------------------------------------------------------------------------------------------------------------------------------------------------------------------------------------------------------------------------------------------------------------------------------------------------------------------------------|---------------------------------------------------------------------------------------------------------------------------------------------------------------------------------------------------------------------------------------------------------------------------------------------------------------------------------------------------------------------------------------------------------------------------------------------------------------------------------------------------------------------------------------------------------------------------------------------------------------|--------|--|
| | | | | Choi Wan Estate was causing noise nuisance to complainant's apartment. The complaint regarding the construction noise at New Clear Water Bay Road near Choi Wan Estate referred by CEDD and AECOM was received by ET on 15 March 2021. According to the information provided by the contractor, and also reported in EM&A monthly report, that earth works temporary soil nail, form working platform, reinforced concrete works and no-fine concrete construction were the major construction works conducted under contract NE/2017/03 in the past three months at RIW1 near New Clear Water Bay Road. Based on the observation of recent monitoring, excavation and loading and unloading of materials were the major sources of the construction noise. | | | |
| 210427_1 | 27 Apr 2021 | Public | Clear Water Bay Road, near Sienna Garden block 6 | The complainant, resident of No.8 Fei Ha Road, reported to AECOM through the hotline dated on 27 April 2021 that the construction activities were commenced around 7:00 am, making big noise "boom boom" from the construction site under Contract NE/2017/03 at Clear Water Bay Road. Nearby residents were affected by the noise nuisance and the complainant asked Contractor to commence the construction activities after 9:00 am. In addition, the complainant also reflected that the windows need to be closed all the time due to the fugitive dust from the construction works at RIW2. Contractor was required to review and enhance the dust mitigation measures. The complaints regarding the construction noise and dust at Clear Water Bay Road referred by AECOM was received by ET on 27 April 2021. | Remedial action taken according to the observations by ET: 1. Noise barriers have been setup for noise mitigation measure. 2. QPME was observed on site. 3. Work sequence at Clear Water Bay Road near residential estate was re-arranged, piling works will be commenced after 09:00am in order to minimize the nuisance to the residents and commencement time of other site activities will be remained unchanged. 4. Water spraying has been applied and cylindrical tarpaulin was used to enclose the piling area for dust suppression measures. | Closed | |



| Complaint Log No. | Date of Complaint | Received From and Received By | Location of Complainant | Nature of Complaint | Outcome | Status |
|----------------------|----------------------|----------------------------------------|--------------------------------------------------------|-------------------------------------------------------------------------------------------------------------------------------------------------------------------------------------------------------------------------------------------------------------------------------------------------------------------------------------------------------------------------------------------------------------------------------------------------------------------------------------------------------------------------------------------------------------------------------------------------------------------------------------------------------------------------------------------------------------------------------------------------------------------------------|---------------------------------------------------------------------------------------------------------------------------------------------------------------------------------------------------------------------------------------------------------------------------------------------------------------------------------------------------------------------------------------------------------------------------------------------------------------------------------------------------------------------------------------------------------------------------------------------------|--------|
| | | | | mini-pile works were conducted under contract NE/2017/03 at RIW2 of Clear Water Bay Road. Based on the observation of recent monitoring, breaking and piling were the major noise source. | | |
| 210427_2 | 27 Apr 2021 | Public | Clear Water Bay Road, near Sienna Garden block 6 | The complainant, reported to AECOM through the hotline dated on 27 April 2021 that they were affected by the noise nuisance from the construction site under Contract NE/2017/03 at Clear Water Bay Road in the early morning. The complaints regarding the construction noise at Clear Water Bay Road referred by AECOM was received by ET on 27 April 2021. According to the information provided by the contractor, and recent site inspections, that breaking, excavation, and mini-pile works were conducted under contract NE/2017/03 at RIW2 of Clear Water Bay Road. Based on the observation of recent monitoring, breaking and piling were the major noise source. | Remedial action taken according to the observations by ET: Noise barriers have been setup for noise mitigation measure. QPME was observed on site. Work sequence at Clear Water Bay Road near residential estate was re-arranged, piling works will be commenced after 09:00am in order to minimize the nuisance to the residents and commencement time of other site activities will be remained unchanged. | Closed |
| 210508 | 08 & 10 May 2021 | Public | Clear Water Bay Road, near Sienna Garden block 6 | The complainant, resident of No. 8 Fei Ha Road, reported to AECOM through the hotline dated on 08 and 10 May 2021 that they were severely affected by the noise nuisance and fugitive dust from the construction site under Contract NE/2017/03 at Clear Water Bay Road. The complaints regarding the construction noise and fugitive dust at Clear Water Bay Road referred by AECOM was received by ET on 12 May 2021. According to the information provided by the contractor, and recent site inspections, that breaking, excavation, and mini-pile works were conducted under contract NE/2017/03 at RIW2 of Clear Water Bay Road. Based on the observation of recent monitoring, breaking and piling were the major noise source. | Remedial action taken according to the observations by ET: Noise barriers have been setup for noise mitigation measure. QPME was observed on site. Work sequence at Clear Water Bay Road near residential estate was re-arranged, piling works will be commenced after 09:00am in order to minimize the nuisance to the residents and commencement time of other site activities will be remained unchanged. Water spraying has been applied and cylindrical tarpaulin was used to enclose the piling area for dust suppression measures. | Closed |



| Complaint Log No. | Date of Complaint | Received From and Received By | Location of Complainant | Nature of Complaint | Outcome | Status |
|----------------------|----------------------|----------------------------------------|---------------------------------------------------------|----------------------------------------------------------------------------------------------------------------------------------------------------------------------------------------------------------------------------------------------------------------------------------------------------------------------------------------------------------------------------------------------------------------------------------------------------------------------------------------------------------------------------------------------------------------------------------------------------------------------------------------------------------------------------------------------------------------------------------------------------------------------------------------------------------------------------------------------------------------------------------------------------------------------------------------------------------------------------------------------------------------------------------------------------------------------------------------------------------------------------------------------------------------------------------------------------------------------------------------------------------------------------------------------------------------------------------------------------------------------------------|------------------------------------------------------------------------------------------------------------------------------------------------------------------------------------------------------------------------------------------------------------------------------------------------------------------------------------------------------------------------------------------------------------------------------------------------------------------------------------------------------------------------------------------------------------------------------------------------------------------------------------------------------|--------|
| 210614 | 14 June 2021 | Public | Slope at Lin Tak Road, Opposite to Hong Wah Court | The complainant, general public, reported to EPD dated on 14 June 2021 that nearby residents were affected by the construction noise generated from the driller in relation to the site area at Lin Tak Road in the early morning The complaint regarding the construction noise at Lin Tak Road referred by EPD was received by ET on 24 June 2021. According to the information provided by the contractor, and also reported in EM&A monthly report, that slope works using drill and split method were conducted under contract NE/2017/03 at RIW3 of Lin Tak Road starting from August 2019. Based on the observation of recent monitoring, drilling and breaking works were the major sources of the construction noise. Remedial action taken according to the observation to the observations by ET: The plant and working area were covered noise barrier in most of the time during inspections. Noise absorption material was observed installed at the upper level since 20 Oct 2020. Additional noise barrier was observed installed at lower level on 9 November 24. Sequencing of noisy works to be not operating at the same time for most of the time during inspection. Grouping of PME and scheduled working time have been set by the contractor sh on site. | | Closed |
| 210831 | 31 August 2021 | Public | Slope at Lin Tak Road, Opposite to Hong Wah Court | The complainant, general public, reported to EPD dated on 31 August 2021 that nearby residents were affected by the construction noise generated from the driller in relation to the site area at Lin Tak Road in the morning. The complaint regarding the construction noise at Lin Tak Road referred by EPD was received by ET on 03 September 2021. According to the information provided by the contractor, and also reported in EM&A monthly report, that slope works using drill and split method were conducted under contract NE/2017/03 at RIW3 of Lin Tak Road starting from August 2019. Based on the observation of recent monitoring and construction site diary on August 2021, drilling and rock splitting work were the major sources of the construction noise. | Remedial action taken according to the observations by ET: 4. The plant and working area were covered by noise barrier in most of the time during noise monitoring and site inspections. 5. Noise absorption material was observed installed at the upper level since 20 October 2020. 6. Additional noise barrier was observed installed at lower level on 9 November 2020. 7. Sequencing of noisy works to be not operating at the same time for most of the time during inspection. 8. Grouping of PME and scheduled working time have been set by the contractor shown on site. | Closed |



| Complaint Log No. | Date of Complaint | Received From and Received By | Location of Complainant | Nature of Complaint | Outcome | Status |
|----------------------|-------------------------|----------------------------------------|--------------------------------------------------------|------------------------------------------------------------------------------------------------------------------------------------------------------------------------------------------------------------------------------------------------------------------------------------------------------------------------------------------------------------------------------------------------------------------------------------------------------------------------------------------------------------------------------------------------------------------------------------------------------------------------------------------------------------------------------------------------------------------------------------------------------------------------------------------------------------------------------------------------------------------------------------------------------------------------------------------------------------------------------------------------------------------------------------------------------------------------------------------------------------------------------------------------------------------------------------------------------------------------------------------------------------------------------------------------------------------------------------------------------------------------------------------------------------------------------------------------------------------------------------------------------------------------------------------------------------------------------------------------------------|-------------------------------------------------------------------------------------------------------------------------------------------------------------------------------------------------------------------------------------------------------------------------------------------------------------------------------------|--------|
| 210916 | 16 September 2021 | Public | At New Clear Water Bay Road near Choi Wan Estate | The complainant reported to 1823 online dated on 16 September 2021 that the construction noise generated from the construction site at New Clear Water Bay Road adjacent to Choi Wan Estate was causing noise nuisance to complainant's apartment. Construction activities starting from 8:30 to dusk and even on Sunday. The construction activities have been conducted for a year especially for drilling works. The complainant has measured the construction noise with mobile app and obtained 64dB in average for one driller. The complainant said the condition was worse when two to three drillers operated at the same time. The complainant asked the completion date of the construction works and whether the construction noise would affect the health of people as the complainant was seriously influenced by the noise and causing insomnia. The complaint regarding the construction noise at Lin Tak Road referred by CEDD and AECOM was received by ET on 23 September 2021. According to the information provided by the contractor, and also reported in EM&A monthly report, that ELS to RW pile cap and construct RW footing were the major construction works conducted under contract NE/2017/03 at the photo record provided by the complaint at RIW1 near New Clear Water Bay Road adjacent to Choi Wan Estate. Based on the observation of recent monitoring, excavation, piling, grouting, welding and loading and unloading of materials were the major sources of the construction noise. | Remedial action taken according to the observations by ET: Noisy equipment such as rock breakers were installed with noise barrier and absorptive material during operation. QPMEs and site activities rescheduling have been installed and planned by the contractor as mitigation measures. | Closed |



| Complaint Log No. | Date of Complaint | Received From and Received By | Location of Complainant | Nature of Complaint | Outcome | Status |
|----------------------|-------------------------|----------------------------------------|---------------------------------------------------------|-------------------------------------------------------------------------------------------------------------------------------------------------------------------------------------------------------------------------------------------------------------------------------------------------------------------------------------------------------------------------------------------------------------------------------------------------------------------------------------------------------------------------------------------------------------------------------------------------------------------------------------------------------------------------------------------------|---------------------------------------------------------------------------------------------------------------------------------------------------------------------------------------------------------------------------------------------------------------------------------------------------------------------------------------------------------------------------------------------------------------------------------------------------------------------------------------------------------------------------------------------------------------------------------------------------------------------------------------------------------------------------------------------------------------|--------|
| 210930 | 30 September 2021 | Public | Slope at Lin Tak Road, Opposite to Hong Wah Court | The complainant, reported to AECOM through project hotline dated on 30 September 2021 that the residents reflected that the construction noise generated from the construction site at the slope of Lin Tak Road causing large noise nuisance from 8 am to 6 pm during working days. The complaint regarding the construction noise at Lin Tak Road referred by AECOM was received by ET on 30 September 2021. According to the information provided by the contractor, and also reported in EM&A monthly report, that slope works using drill and split method were conducted under contract NE/2017/03 at RIW3 of Lin Tak Road starting from August 2019. | Remedial action taken according to the observations by ET: The plant and working area were covered by noise barrier in most of the time during noise monitoring and site inspections. Noise absorption material was observed installed at the upper level since 20 October 2020. Additional noise barrier was observed installed at lower level on 9 November 2020. Cantilever was observed at middle level since 12 January 2021. Sequencing of noisy works to be not operating at the same time for most of the time during inspection. Grouping of PME and scheduled working time have been set by the contractor shown on site. | Closed |
| 211013 | 13 October 2021 | Public | Slope at Lin Tak Road | The complainant reported through Project hotline that muddy runoff was observed from the construction site of CEDD near Lin Tak Road dated on 13 October 2021. The complaint concerned on the muddy runoff at Lin Tak Road was referred by RSS to ET on 18 October 2021. According to the observation and inspection, muddy runoff was caused by the adverse weather, Amber Rainstorm Warning Signal and Strong Wind Signal no.8 came into force on 13 October 2021. Heavy rainfall flowed down the slope and became muddy. | Remedial action taken according to the observations by ET: The Contractor has reinforced the bundings in the site area to prevent any potential muddy runoff from leaking outside the site area. | Closed |



| Complaint Log No. | Date of Complaint | Received From and Received By | Location of Complainant | Nature of Complaint | Outcome | Status |
|----------------------|----------------------|----------------------------------------|---------------------------------------------------------------------------------------|------------------------------------------------------------------------------------------------------------------------------------------------------------------------------------------------------------------------------------------------------------------------------------------------------------------------------------------------------------------------------------------------------------------------------------------------------------------------------------------------------------------------------------------------------------------------------------------------------------------------------------------------------------------------------------------|------------------------------------------------------------------------------------------------------------------------------------------------------------------------------------------------------|--------|
| 220214 | 14 February 2022 | Public | New Clear Water Bay Road, near the Shun Lee Disciplined Services Quarters | The complainant reported to 1823 hotline on 14 February 2022 regarding construction noise and air pollution generated from the RIW2 construction sites. The case was referred to the ET on 4 March 2022. According to the Contractor's information, erection of formwork, piling excavation, sheet piling and grouting were conducted at RIW2 during February 2022. According to the monitoring records and inspections, there were no noise and air quality exceedances recorded at the monitoring stations at RIW2 during January, February and March 2022. Noise barriers around PMEs and water spraying as dust suppression were observed to be implemented by the Contractor. | Remedial actions to the Contractor as recommended by ET: 1. Turn off any noisy equipment in idle. 2. Provide regular water spraying in the site area during dry period. | Closed |
| 220801 | 1 August 2022 | EPD | New Clear Water Bay Road, near the Shun Lee Disciplined Services Quarters | The complainant has contacted EPD before August 2022 who noticed a 24 hour low frequency mechanical noise such as grouting noise and drilling noise emanating from the construction site (RIW1) at New Clear Water Bay Road since early June 2022. The case was referred to the ET on 1 August 2022. According to Contractor's information, pilling works were being conducted at RIW1 during day times in this time period. No major works with PMEs were scheduled between 19:00 and 07:00. No recent CNP was applied to the complained section of the site area. | Remedial actions to the Contractor as recommended by ET: 1. Turn off any PMEs after 19:00 on each working days. Inspections should be conducted by the Contractor to ensure compliances. | Closed |



Appendix 9.1

Construction Programme of Individual Contracts

| Activity ID | Activity Name | Duration | Start | Finish | | 20 | 22 |
|-----------------------|----------------------------------------------------------------------------------|----------|----------------------------------------|------------------------------------|-----------------------------------|------------------------------------|--------------|
| | | | | | Jul 55 | Aug 56 | Sep 57 |
| NE2017/03 - ARQ PHAS | SE 2A - Monthly Programme Update (202206)-0 _220815 | 1126 | 09-Aug-21 08:00 A | 20-Sep-23 18:00 | | | |
| Road Improvement W | /orks Location 1 (RIW1) | 285 | 10-May-22 08:00 A | 24-Apr-23 18:00 | | | |
| Construction Works | | 285 | 10-May-22 08:00 A | 24-Apr-23 18:00 | | | |
| CON12650 | Prepare TTA scheme & TMLG procedure for TTA setup at CT6 PC1 to PC3 | 120 | 10-May-22 08:00 A | 29-Sep-22 18:00 | | | |
| CON12030 | Construct pile cap (RWC2 type 5 [bay 46]) | 90 | 18-Jul-22 08:00 A | 02-Nov-22 18:00 | | | |
| CON12372 | ELS works (KS27 east side) | 60 | 01-Aug-22 08:00 | 12-Oct-22 18:00 | - | | |
| CON12572 CON11552 | Install sheet pile for pile cap construction (FE1-PC1b, 32m, 1m/d) | 14 | 11-Aug-22 08:00 | 26-Aug-22 18:00 | - | | |
| CON10650C | | 14 | | • | - | | |
| | (NCE157) Inclement weather 21/7/2021 to 20/8/2021 RWC2 type 1a, 1 & 2 | 30 | 16-Aug-22 08:00 17-Aug-22 08:00 | 27-Aug-22 18:00 | - | | <u>.</u> |
| CON10231E | (CE358) Watermain diversion due to unforeseen ground condition (by WSD 8 | 30 | 0 | 21-Sep-22 18:00 | - | | <u>.</u> |
| CON11554 | ELS works for pile cap construction (FE1-PC1b, 32m, 1m/d) | | 27-Aug-22 08:00 | 11-Oct-22 18:00 | - | | <u>.</u> |
| CON10652 | Construct RW footing (RWC2 type 2) | 60 | 29-Aug-22 08:00 | 09-Nov-22 18:00 | - | | |
| CON10750B | (NCE201) Inclement weather (21/5/2022 to 20/6/2022) on RIW1 RWC2 type: | 6 | 16-Sep-22 08:00 | 22-Sep-22 18:00 | | | |
| CON10654 | Construct RW wall (RWC2 type 2) | 60 | 20-Sep-22 08:00 | 30-Nov-22 18:00 | - | | |
| CON10240 | Existing drainage pipe diversion (lower stream) | 14 | 22-Sep-22 08:00 | 10-Oct-22 18:00 | - | | |
| CON10752 | Install sheet pile & ELS to RW pile cap (RWC2 type 3, stage 1) | 72 | 23-Sep-22 08:00 | 17-Dec-22 18:00 | - | | |
| CON12670 | Apply CNP for modify existing TTA | 30 | 30-Sep-22 08:00* | 05-Nov-22 18:00 | - | | |
| CON10272 | Cut slope works (RWC2 Bay 48 to Bay 47) | 30 | 11-Oct-22 08:00 | 14-Nov-22 18:00 | - | | |
| CON10274 | Cut slope works (RWC2 type 4 Bay 45 to Bay 38) | 60 | 11-Oct-22 08:00 | 19-Dec-22 18:00 | - | | |
| CON12330 | Construct subway footing (KS27 west side, bay 1) | 18 | 12-Oct-22 08:00 | 01-Nov-22 18:00 | - | | |
| CON11650 | Construct NB RC pile cap (FE1-PC1b, 32m, 1m/d, 1 team) | 24 | 12-Oct-22 08:00 | 08-Nov-22 18:00 | - | | |
| CON12410 | Application for power supply & energization (KS27) | 156 | 13-Oct-22 08:00 | 24-Apr-23 18:00 | 4 | | |
| CON12390 | ELS works & construct subway footing (KS27 east side) | 90 | 13-Oct-22 08:00 | 01-Feb-23 18:00 | 1 | | |
| CON10670 | Slope reinstatement works (RWC2 type 1a, 1, 2) | 60 | 22-Oct-22 08:00 | 03-Jan-23 18:00 | | | |
| CON12350 | Construct subway wall and soffit (KS27 west side, bay 1) | 36 | 02-Nov-22 08:00 | 13-Dec-22 18:00 | | | |
| CON10430 | Construct RW wall (RWC2 type 5 [bay 46]) | 90 | 03-Nov-22 08:00 | 22-Feb-23 18:00 | 1 | | |
| CON12690 | Modification existing TTA, Site formation works, construct temporaty road, pre-c | 96 | 07-Nov-22 08:00* | 04-Mar-23 18:00 | 1 | | |
| CON11670 | Construct NB RC wall (FE1-PC1b, 32m 0.75m/d, 1 team) | 30 | 09-Nov-22 08:00 | 13-Dec-22 18:00 |] | | |
| CON10412 | Construct RW footing (RWC2 type 6 [bay 48 to bay 47]) | 24 | 15-Nov-22 08:00 | 12-Dec-22 18:00 | | | |
| Road Improvement W | /orks Location 2 (RIW2) | 410 | 10-Jan-22 08:00 A | 31-Mar-23 18:00 | | | |
| Construction Works in | n Slope C3 (Portion B) | 288 | 10-Jan-22 08:00 A | 29-Nov-22 18:00 | | | |
| CON20790 | Construct RW bay 9 to bay 13 base (L=30m) (due to unforeseen ground conc | 66 | 10-Jan-22 08:00 A | 03-Nov-22 18:00 | | | |
| CON20170 | Fabrication of NB steel post - along slope side | 70 | 07-Sep-22 08:00 | 15-Nov-22 18:00 | | | |
| CON20190 | Steel post along slope side delivery | 14 | 16-Nov-22 08:00 | 29-Nov-22 18:00 | - | | |
| | emi-Enclosure SE2 (Portion C) | 279 | 26-Apr-22 08:00 A | 31-Mar-23 18:00 | | | |
| CON219662 | Excavate trial trench, SLG meeting & UU protection works (SE2 Bay13 to Bay | 105 | 26-Apr-22 08:00 A | 30-Aug-22 18:00 | | | |
| CON219702 | ELS works to (Bay19 to Bay21) | 60 | 19-Jul-22 08:00 A | 27-Sep-22 18:00 | | | |
| CON219702 CON21774 | Install pipe pile wall at CT4 road side (46nos, 2no/d 1 team + setup) | 36 | 21-Jul-22 08:00 | 31-Aug-22 18:00 | - | | |
| CON21658 | (CE332) Construct piling fdn of SE2 (Bay9 to Bay12, stage 2 38nos. 1 team) | 30 | 18-Aug-22 08:00 | 22-Sep-22 18:00 | - | | |
| CON219662A | (NCE201) Inclement weather 21/5/2022 to 20/6/2022 at SE2 (Bay13 to Bay18 | 6 | 31-Aug-22 08:00 | 06-Sep-22 18:00 | - | | |
| CON213002A | ELS works at CT4 (12nos. strut, 0.25no/d, 1 team + setup) | 48 | 01-Sep-22 08:00 | 29-Oct-22 18:00 | - | | |
| CON21968 | Construct piling fdn SE2 Bay13 to Bay18 (74nos, 2d/no. 2 teams + setup + uu | 84 | 07-Sep-22 08:00 | 16-Dec-22 18:00 | - | | |
| CON21900 | Install pipe pile wall at SE2 Bay to Bay 8 (14/105, 24/10, 2 teams + setup) | 30 | 23-Sep-22 08:00 | 29-Oct-22 18:00 | - | | |
| CON21690 | Excavate & install lateral support (SE2 Bay4 to Bay12; L=110m) | 125 | 31-Oct-22 08:00 | 31-Mar-23 18:00 | - | | |
| CON21778 | Construct NB pile cap (CT4 Bay1 to Bay3; L=30m) | 27 | 31-Oct-22 08:00 | 30-Nov-22 18:00 | - | | |
| | /orks Location 3 (RIW3) | 702 | 09-Aug-21 08:00 A | 03-Jan-23 18:00 | | | |
| | TORKS LOCALION 3 (RIVV3) | | Ű | | | | |
| Construction Works | | 702 | 09-Aug-21 08:00 A | 03-Jan-23 18:00 | | | |
| CON31150 | Construct RWD3 (CH60 to CH152) | 150 | 09-Aug-21 08:00 A | 07-Sep-22 18:00 | - | | |
| CON32410 | Construct type 2 NB footing (SE1 bay13 to bay8) | 150 | 16-Aug-21 08:00 A | 10-Oct-22 18:00 | | | |
| CON30410F | JV prepare pipe pile wall design; ICE review & approval; PM review, comment | 266 | 24-Aug-21 08:00 A | 13-Sep-22 18:00 | | | |
| CON32412 | Construct SE1 bay13 & bay8 (lower-pour) retaining wall | 24 | 05-Nov-21 08:00 A | 07-Nov-22 18:00 | | | |
| CON32402 | (CE[TBA]) Additional rock break due to unforeseen ground condition @ SE1 b | 139 | 14-Mar-22 08:00 A | 14-Sep-22 18:00 | | | |
| CON30652 | Lay twin DN600 watermain at LCSD Area Stage 2 (FW CH050 to CH100) | 71 | 15-Jun-22 08:00 A | 06-Sep-22 18:00 | | | |
| CON31450 | Trees feling (Sbpe D4, CH275 to CH430) | 24 | 10-Aug-22 08:00 | 06-Sep-22 18:00 | 1 | | |
| CON30656 | Lay twin DN600 watermain at RW RWD1a Bay10 - Bay13 (FW CH290 to CH: | 20 | 18-Aug-22 08:00 | 09-Sep-22 18:00 | 1 | | |
| CON30394 | Backfill RWD1 (bay6 to bay10) | 48 | 18-Aug-22 08:00 | 15-Oct-22 18:00 | | | |
| CON31470 | Erect working platform | 24 | 07-Sep-22 08:00 | 07-Oct-22 18:00 | | | |
| CON30652A | (NCE201) Inclement weather (21/5/2022 to 20/6/2022) on RIW3 WM | 6 | 07-Sep-22 08:00 | 14-Sep-22 18:00 | | | |
| CON30490 | Drainage & utilities works (bay 8 to bay 14) | 42 | 10-Sep-22 08:00 | 01-Nov-22 18:00 | | | |
| CON30670 | Application of TTA/ discussion with WSD for fresh watermain B and salt watern | 60 | 15-Sep-22 08:00 | 25-Nov-22 18:00 | | | |
| CON31490 | Install monitoring & instrumentation (Slope D4, CH275 to CH430) | 24 | 22-Sep-22 08:00 | 21-Oct-22 18:00 | | | |
| CON31510 | Moblization & setup for soil nails works (CH275 to CH430) | 12 | 08-Oct-22 08:00 | 21-Oct-22 18:00 |] | | |
| CON30660 | Lay twin DN600 watermain at RW RWD1a Bay6 - Bay10 (FW CH250 to CH2! | 16 | 17-Oct-22 08:00 | 03-Nov-22 18:00 |] | | |
| CON31530 | Cut slope, Construct trial nails (2nos 10m depth, 3.5d/no) (CH275 to CH430) | 60 | 22-Oct-22 08:00 | 03-Jan-23 18:00 |] | | |
| CON30530 | Drainage & utilities works (bay 1 to bay 7) | 42 | 02-Nov-22 08:00 | 20-Dec-22 18:00 | 1 | | |
| CON30510 | Road works (bay 8 to bay 14) | 42 | 04-Nov-22 08:00 | 22-Dec-22 18:00 | 1 | | |
| CON32414 | (CE[TBA]) Additional rock break due to unforeseen ground condition @ SE1 b | 22 | 08-Nov-22 08:00 | 02-Dec-22 18:00 | 1 | | |
| Pedestrian Connectivi | | 308 | 04-Nov-21 08:00 A | 08-Dec-22 18:00 | | | |
| Construction Works | | 308 | 04-Nov-21 08:00 A | 08-Dec-22 18:00 | | | |
| CON42630 | Construct covered-walkway between PC-E11 & BBI toilet | 102 | 04-Nov-21 08:00 A | 27-Aug-22 18:00 | | | |
| CON42630 CON42790 | • | 48 | 04-Nov-21 08:00 A 25-Nov-21 08:00 A | 27-Aug-22 18:00 29-Aug-22 18:00 | | | |
| GUIN42790 | E&M works to PC-E11 @E11-FB2 & E11-FB4 | 40 | 20-110V-21 08:00 A | 23-MUY-22 18:00 | L | | <u>:</u> |
| Actual Work | / | | | | Anderson Dead Octaves Office I | tinction Decime 8 Occurture t | |
| | | | | | Anderson Road Quarry Site - Inves | | |
| Remaining \ | vvork <u>Developm</u> | ent of A | nderson Road | Quarry Site | Road - Improvement Works & Pede | estrian Connectivity Facilities Wo | rks Phase 2A |
| Milestone | | | | | 3-Month Rolling Programme | | |
| | | | | | | | |



| ctivity ID | Activity Name | Duration | Start | Finish | | | 202 | |
|-----------------------------|------------------------------------------------------------------------|----------|-------------------|-----------------|-----------|-----------|-----|-----------------------------------------|
| | | | | | Jul 55 | Aug 56 | | Sep 57 |
| CON42810 | E&M works to PC-E11 @E11-FB3 & E11-FB5 | 48 | 25-Nov-21 08:00 A | 29-Aug-22 18:00 | | | | |
| CON42830 | E&M works to PC-E11 @LT1 (inside 2nos lift shaft) | 12 | 20-Aug-22 08:00 | 02-Sep-22 18:00 | | | | — |
| CON42850 | E&M works to PC-E11 @E11-FB1 | 48 | 20-Aug-22 08:00 | 18-Oct-22 18:00 | | | | |
| CON42732 | ABWF works @LT1 (Other than lift shaft area) | 48 | 20-Aug-22 08:00 | 18-Oct-22 18:00 | | | | |
| CON42952 | T&C to lift E11-LT2 | 30 | 20-Aug-22 08:00 | 24-Sep-22 18:00 | | | | |
| CON42610A | Install fall arrest system on roof of footbridge | 36 | 20-Aug-22 08:00 | 03-Oct-22 18:00 | | | | |
| CON42930 | Lifts installation works in E11-LT1 | 60 | 23-Aug-22 08:00 | 03-Nov-22 18:00 | | | | |
| CON42832 | E&M works to PC-E11 @LT1 (Other than lift shaft area) | 36 | 03-Sep-22 08:00 | 18-Oct-22 18:00 | - | | | |
| CON42970 | T&C to lift E11-LT1 | 30 | 04-Nov-22 08:00 | 08-Dec-22 18:00 | | | | 1 |
| Pedestrian Connectivity Fac | ility (PC-F8) | 436 | 12-Jul-22 08:00 | 20-Sep-23 18:00 | | | | 1 |
| Construction Works | | 60 | 12-Jul-22 08:00 | 20-Sep-22 18:00 | | | | 1 |
| CON40710 | Clana replacement works avela 4 (alana 226) | | | • | | | | |
| | Slope replacement works cycle 4 (slope 326) | 60 | 12-Jul-22 08:00 | 20-Sep-22 18:00 | | | | |
| Works Under Section 7A | | 365 | 21-Sep-22 08:00 | 20-Sep-23 18:00 | | | | |
| CON41970 | Establishment Works for Landscape Softworks in Section 7 (Portion G) | 365 | 21-Sep-22 08:00 | 20-Sep-23 18:00 | | | i | |
| Pedestrian Connectivity Fac | cility System A (SYA) | 138 | 06-Jul-22 08:00 | 16-Dec-22 18:00 | | | | |
| Construction Works | | 138 | 06-Jul-22 08:00 | 16-Dec-22 18:00 | | | | 1 1 |
| CON50410 | Lifts installation works in SYA-LT1A & SYA-LT1B | 60 | 06-Jul-22 08:00 | 14-Sep-22 18:00 | | | | |
| CON50310 | Construct deck slab, planter wall and roofing for SYA | 62 | 11-Jul-22 08:00 | 21-Sep-22 18:00 | | | | |
| CON50430 | Lifts installation works in SYA-LT1C & SYA-LT2A | 60 | 12-Jul-22 08:00 | 20-Sep-22 18:00 | | | | |
| CON50450 | T&C and Statutory Inspection to 4nos lift SYA | 30 | 21-Sep-22 08:00 | 27-Oct-22 18:00 | | | | 1 |
| CON50350 | ABWF works (footbridge) | 72 | 22-Sep-22 08:00 | 16-Dec-22 18:00 | - | | | |
| Pedestrian Connectivity Fac | | 243 | 16-May-22 08:00 A | 07-Mar-23 18:00 | | | | |
| Construction Works | | 243 | 16-May-22 08:00 A | 07-Mar-23 18:00 | | | | |
| CON53330 | GEO review & approval design for additional temporary road near PC3 | 90 | 16-May-22 08:00 A | 30-Aug-22 18:00 | | | | |
| CON52110 | Construct pier SYB-P3 (3 pour) {PC4-R} | 51 | 19-Jul-22 08:00 A | 16-Sep-22 18:00 | - | | | |
| CON51930 | Construct pier SYB-P4 (2 pour) {PC6-R} | 42 | 19-Jul-22 08:00 | 05-Sep-22 18:00 | - | | | |
| CON52228 | Erect working platform | 32 | 06-Aug-22 08:00 | 13-Sep-22 18:00 | _ | | | |
| CON52228 CON51470 | | 12 | 20-Aug-22 08:00 | 02-Sep-22 18:00 | | | | |
| CON53350 | Excavate & install support at SYB-PC1 (108m3, 25m3/d, 1 team + 12d) | 7 | 0 | • | | | | |
| | Mobilisation & set up | | 31-Aug-22 08:00 | 07-Sep-22 18:00 | | | - | |
| CON51770 | Construct pile cap SYB-PC1 (35m3) | 30 | 03-Sep-22 08:00 | 11-Oct-22 18:00 | | | : | |
| CON51950 | Construct pier SYB-P6 (3 pour) {PC6-L} | 52 | 06-Sep-22 08:00 | 08-Nov-22 18:00 | - | | | |
| CON52530 | Construct escalator pit P4 to P7 | 48 | 06-Sep-22 08:00 | 03-Nov-22 18:00 | _ | | 1 | |
| CON53370 | Cut-slope works & installation of temporary soil nail | 36 | 08-Sep-22 08:00 | 22-Oct-22 18:00 | _ | | 1 | |
| CON52250 | Erect footbridge steel frame PC8 to PC7 (P8 to P7) | 12 | 14-Sep-22 08:00 | 27-Sep-22 18:00 | _ | | | : |
| CON52150 | Construct pier SYB-P5 (5 pour) {PC4-L} | 65 | 17-Sep-22 08:00 | 03-Dec-22 18:00 | - | | ' | 1 |
| CON52230 | Erect footbridge steel frame SYB-A1 to PC8 (A1 to P8) | 12 | 28-Sep-22 08:00 | 13-Oct-22 18:00 | - | | | 1 |
| CON52390 | Construct deck slab, planter wall and roofing PC8 to PC7 (P8 to P7) | 30 | 28-Sep-22 08:00 | 03-Nov-22 18:00 | - | | | |
| CON51990 | Construct pier SYB-P1 (1 pour) {PC1} | 28 | 12-Oct-22 08:00 | 12-Nov-22 18:00 | - | | | |
| CON53230 | Application for power supply & energization (SYB) | 120 | 12-Oct-22 08:00 | 07-Mar-23 18:00 | - | | i | |
| CON52370 | Construct deck slab, planter wall and roofing SYB-A1 to PC8 (A1 to P8) | 30 | 14-Oct-22 08:00 | 17-Nov-22 18:00 | - | | | |
| CON53390 | Form temporary road | 24 | 24-Oct-22 08:00 | 19-Nov-22 18:00 | | | | í |
| CON52550 | Construct escalator pit P3 to P4 | 48 | 04-Nov-22 08:00 | 31-Dec-22 18:00 | | | | 1 |
| CON52590 | Install steel roof (steel frame) P4 to P7 | 18 | 04-Nov-22 08:00 | 24-Nov-22 18:00 | | | | 1 |
| CON52670 | ABWF works @ steel frame footbridge P8 to P7 | 72 | 04-Nov-22 08:00 | 02-Feb-23 18:00 | | | | |
| CON52270 | Erect footbridge steel frame PC7 to PC6 (P7 to P6) | 12 | 09-Nov-22 08:00 | 22-Nov-22 18:00 | | | | 1 |
| CON52290 | Erect footbridge steel frame PC2 to PC1 (P2 to P1) | 24 | 14-Nov-22 08:00 | 10-Dec-22 18:00 | 1 | | | 2 · · · · · · · · · · · · · · · · · · · |

Actual Work

Remaining Work

NE/2017/03 Development of Anderson Road Quarry Site - Investigation Design & Construction Development of Anderson Road Quarry Site Road - Improvement Works & Pedestrian Connectivity Facilities Works Phase 2A

♦ ♦ Milestone

3-Month Rolling Programme

